

THANK YOU!!!

- Councilwoman Murphy
- Steering Committee Members
- Lentz Public Health Center
- McCabe ParkCommunity Center
- Park Avenue BaptistChurch











PARK AVENUE BAPTIST REMOTE OFFICE

TONIGHT'S AGENDA

- I. Why Are We Here?
- 2. The Project
- 3. Charrette Overview
- 4. What We Heard
- 5. Draft Framework
 - A. Framework Plan
 - B. Guiding Principles
 - C. Vision Statement
- 6. Next Steps
- 7. Stations



I. WHY ARE WE HERE?

- To describe what we heard from stakeholders this week,
- To present a Draft
 Framework for the future of Charlotte Avenue,
- To gather feedback on the Draft Framework, and
- To discuss Next Steps



2. THE PROJECT: CHARLOTTE AVENUE CORRIDOR PLAN

Trends

- Corridor planning
- 10 years
- New development
- Salt property

Assess

- Needs
- Opportunities
- Expectations
- Priorities

Plan

- Articulate a vision
- Guide change and growth



CORRIDOR PLANNING

The relationship between **land use patterns** and **transportation infrastructure** fundamentally shape daily life. –*NashvilleNext*

Since the adoption of NashvilleNext, Metro Planning has focused on detailed planning for major corridors:

- Clarksville Pike
- Nolensville Pike
- Murfreesboro Pike
- Lebanon Pike

Detailed planning in Department's work program for the following corridors:

- Charlotte Avenue
- 21st Avenue
- Dickerson Road

WHAT IS A CORRIDOR PLAN?

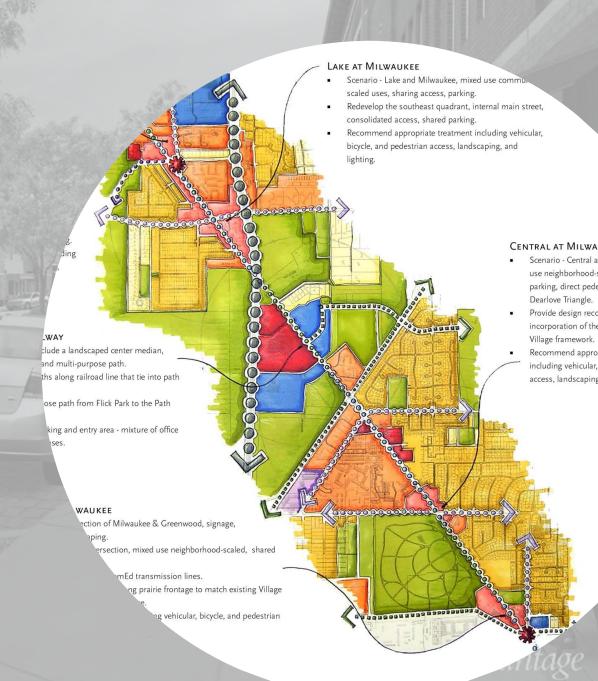
Involves the community in developing a long-term vision.

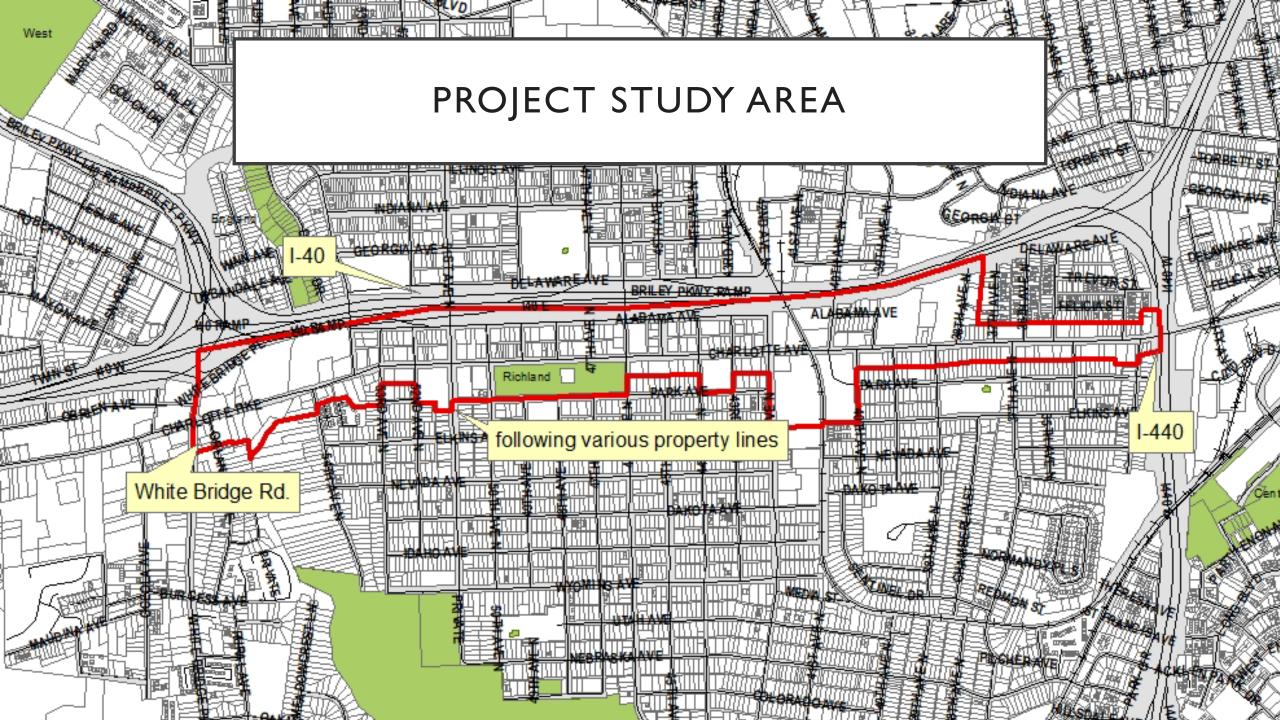
Defines policies and actions that will guide how the corridor should be maintained or changed in the future.

Identifies future land uses and intensities in an overall community-wide context.

Recommends future infrastructure improvements to sidewalks, bikeways, and the street network.

Provides urban design and implementation guidance for private and public investments.







POTENTIAL OUTCOMES

A Corridor Plan for the Future of Charlotte Av. may take the form of:

- Supplement to the West Nashville Community Plan
- Recommended changes to Existing Zoning
- Plans for Open Space
- Updates to the Major and Collector Street Plan
- Future Transportation Studies & Projects
- Projects for the Capital Improvements Budget
- Renderings and Sketches depicting urban design guidance for the area
- Items requiring further study

PROPOSED PROJECT TIMELINE

JUNE

Define study area
Analyze study area
Build public process
Form Steering
Committee

JULY

Charrette Week
Identify needs and vision
Create guiding principles

AUG

Develop alternatives
Illustrate solutions
Draft a plan
Steering Committee
workshop

SEPT

Present draft plan to the public

Public Comment Period

Plan Adoption



we are here

3. CHARRETTE OVERVIEW

Visioning Workshop

Identify big ideas and goals

Lentz Public Health Center

Monday 5:30 PM

Open Design Studio

Create a framework

Park Ave Baptist Church

Tuesday

1:30 to 3:30 PM

Wednesday

9:30 to 11:30 AM

Work-In-Progress

Report back to the community

McCabe Park
Community
Center

Thursday 5:30 to 7:00 PM

CHARRETTE WEEK GOAL

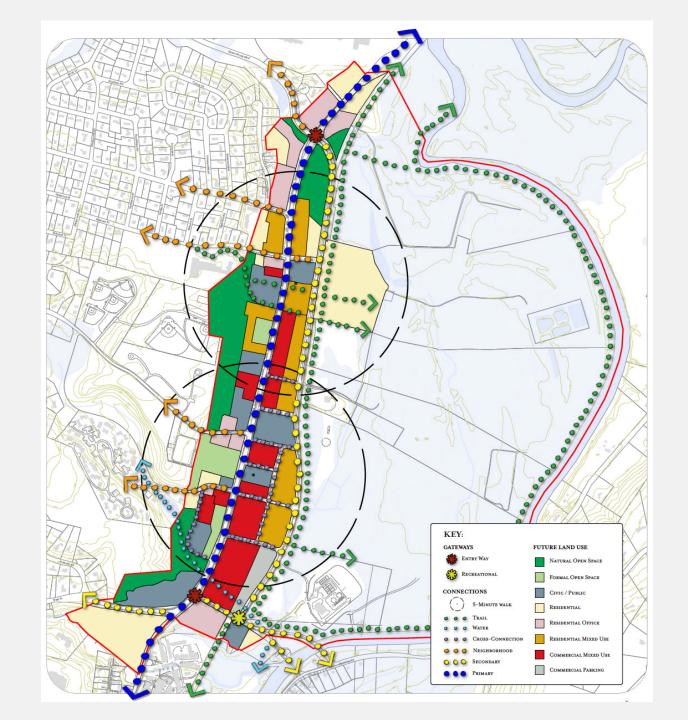
To Develop a Detailed
Framework for Growth and
Preservation along Charlotte
Avenue:

- 1. Establish a Strategic Vision
- 2. Create a Set of Guiding Principles
- 3. Draft a Vision Statement



STRATEGIC VISION

A shared assessment and confirmation of existing conditions, opportunities and challenges, and future character and form



A set of organizing goals and objectives to guide planning and development along Charlotte Avenue

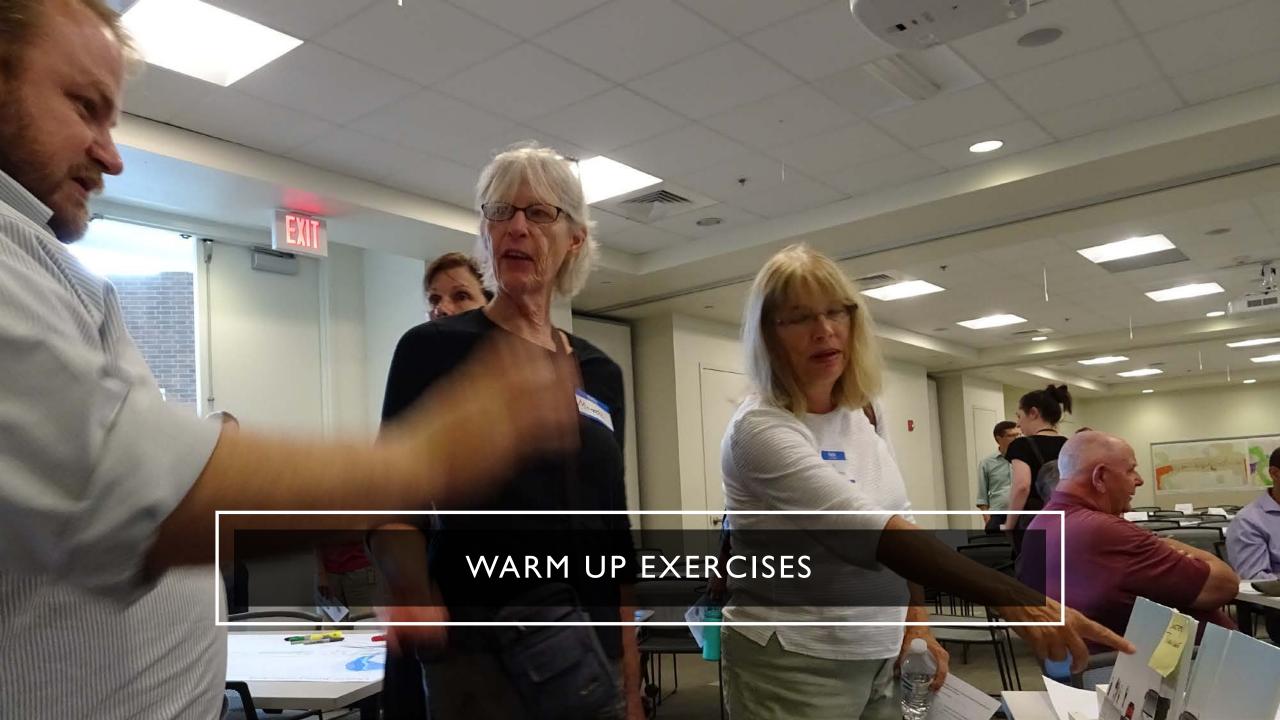


VISION STATEMENT

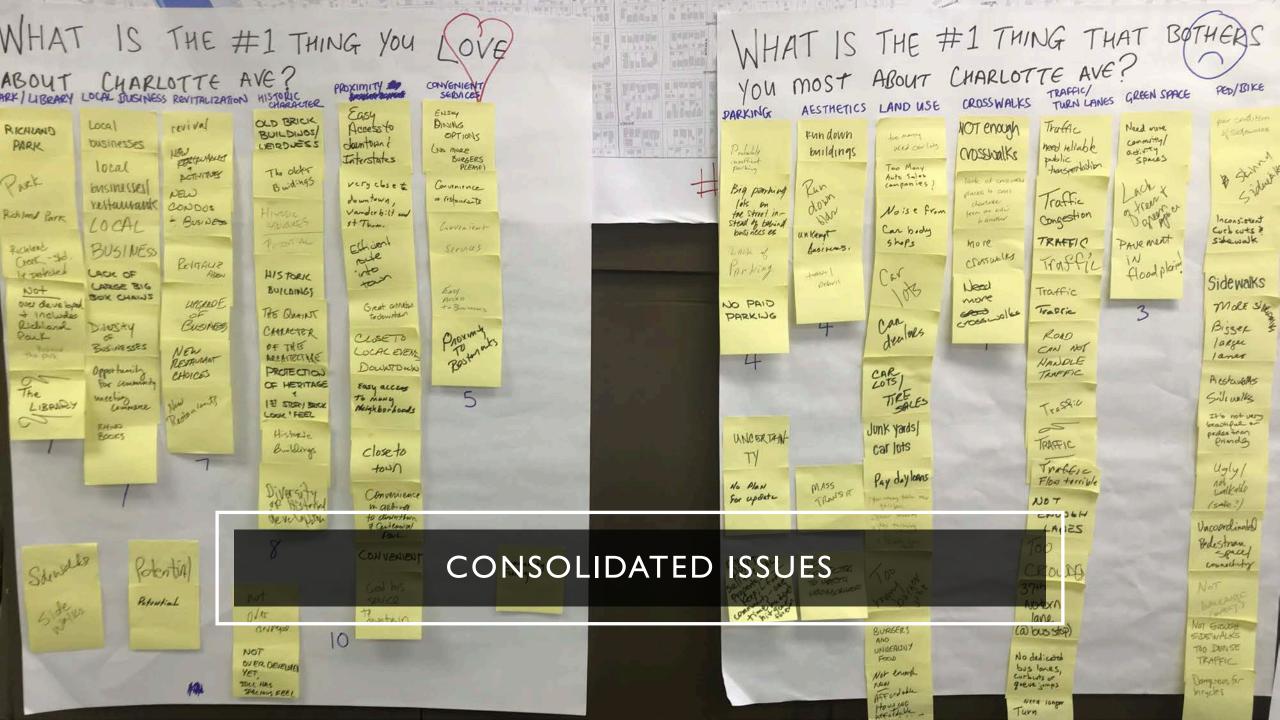
A short, clear statement summarizing the community aspiration for growth and preservation along Charlotte Avenue











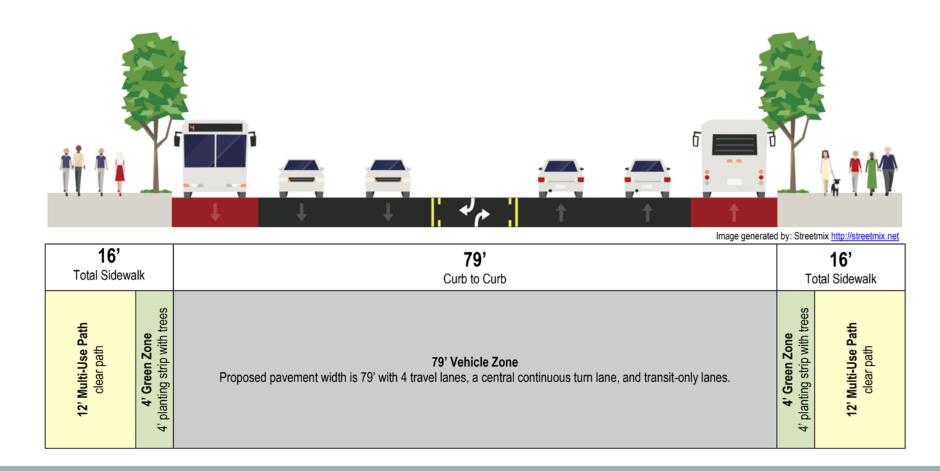






DESIGN YOUR CORRIDOR

Total ROW: 111'



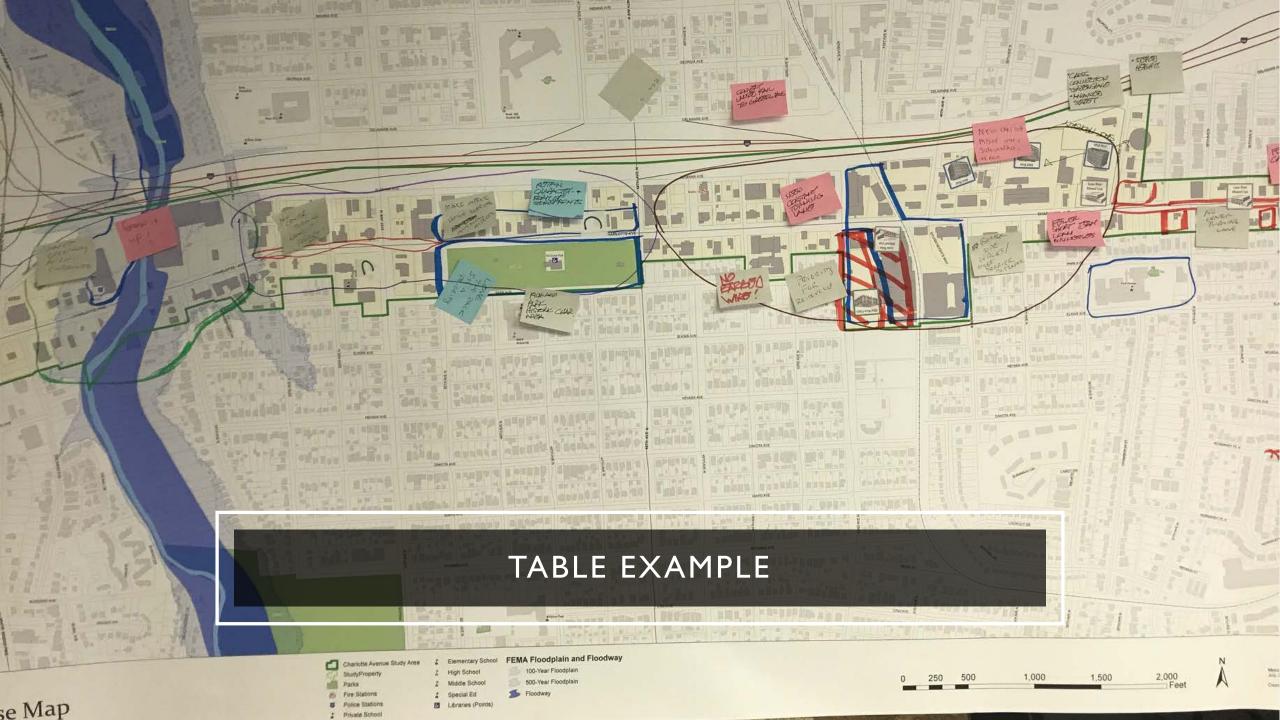
CONSOLIDATED CHARLOTTE CROSS-SECTION

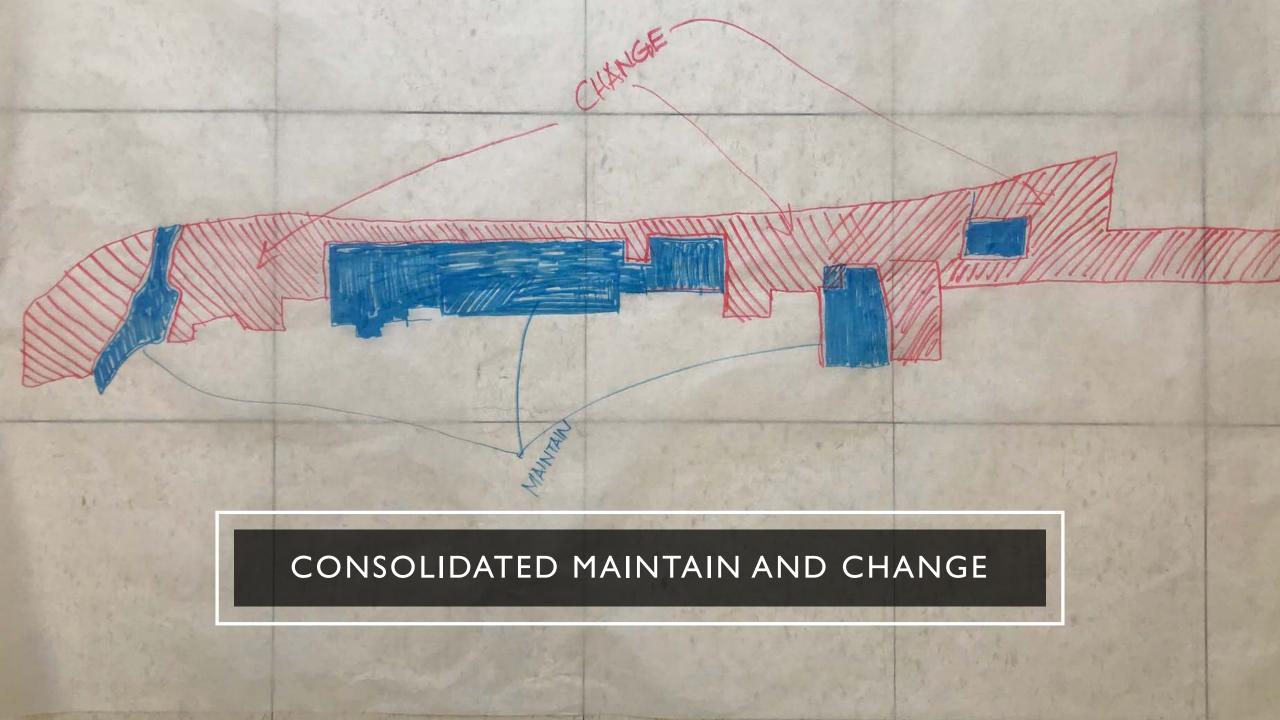
EXERCISE 1: MAINTAIN & CHANGE

Group will identify:

- Areas that should be maintained and those that should change
- Results tell us what YOU value along this stretch of Charlotte Ave and what YOU would like to see changed





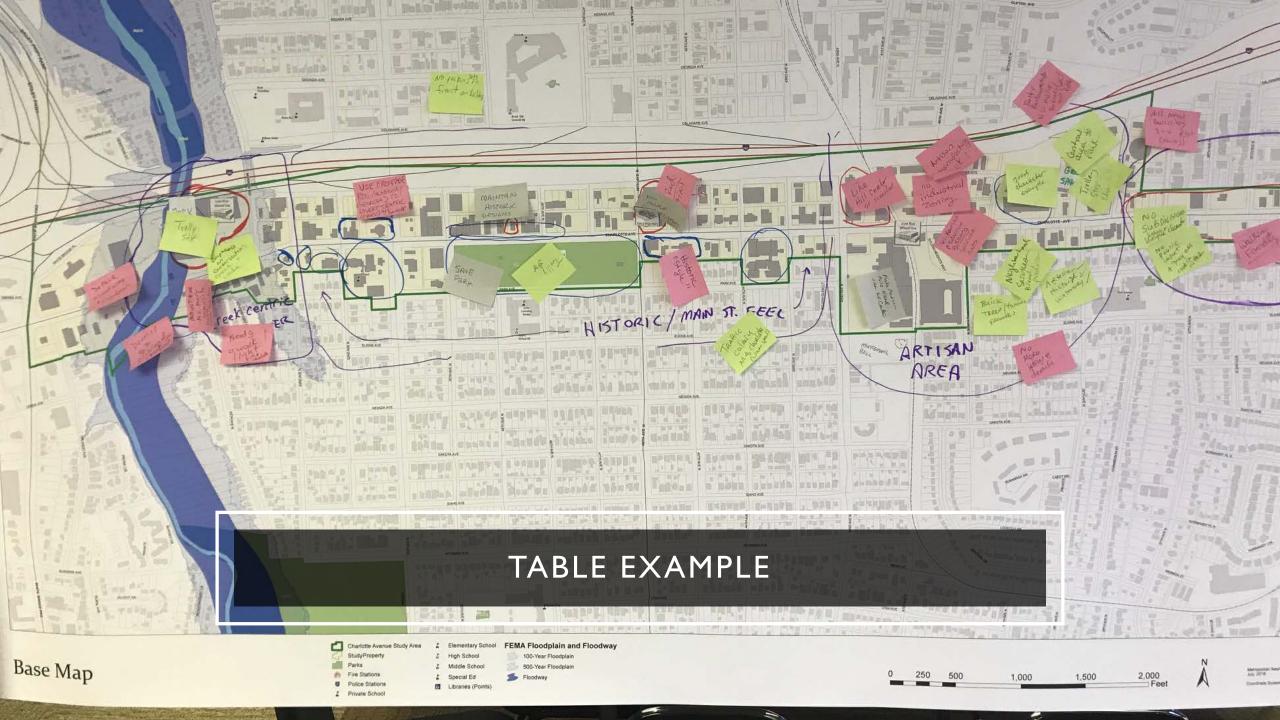


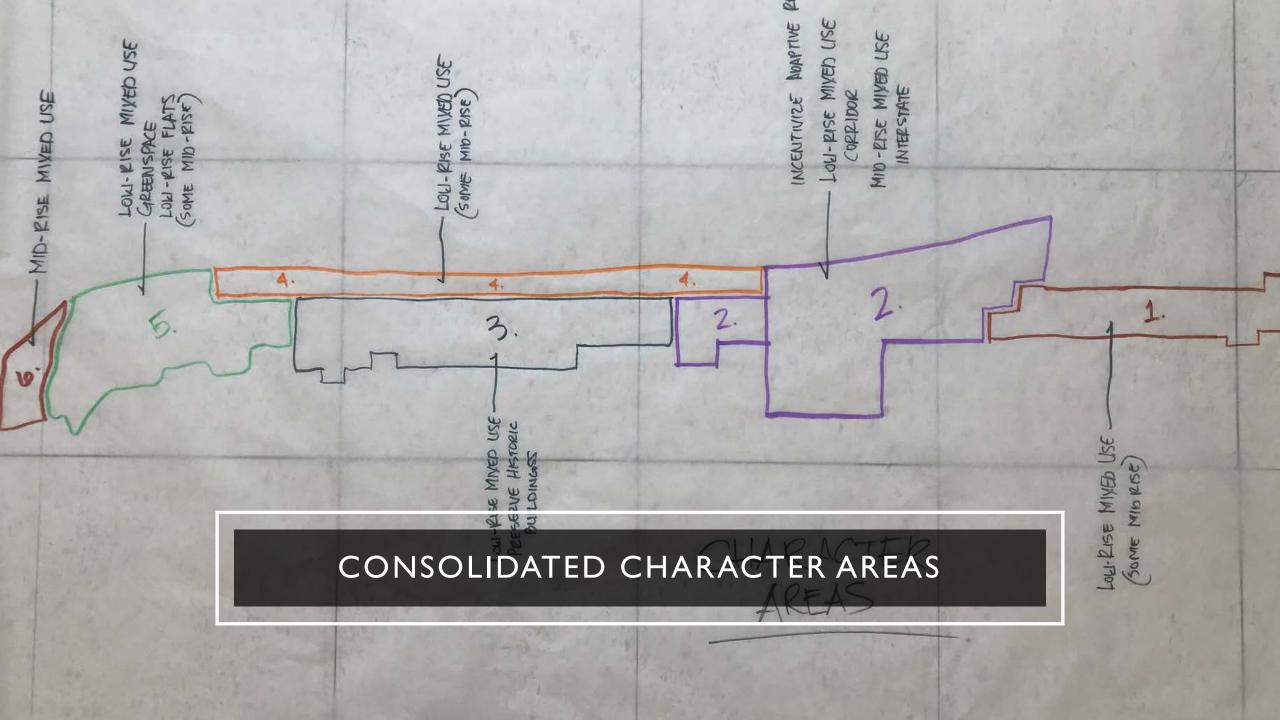
EXERCISE 2: FUTURE CHARACTER AREAS

Building on the results of Exercise I, your group will identify:

- Distinct "Character Areas" along Charlotte Ave.
- Results will tell us which subdistricts exist along Charlotte Ave and what makes them distinct in look and function.





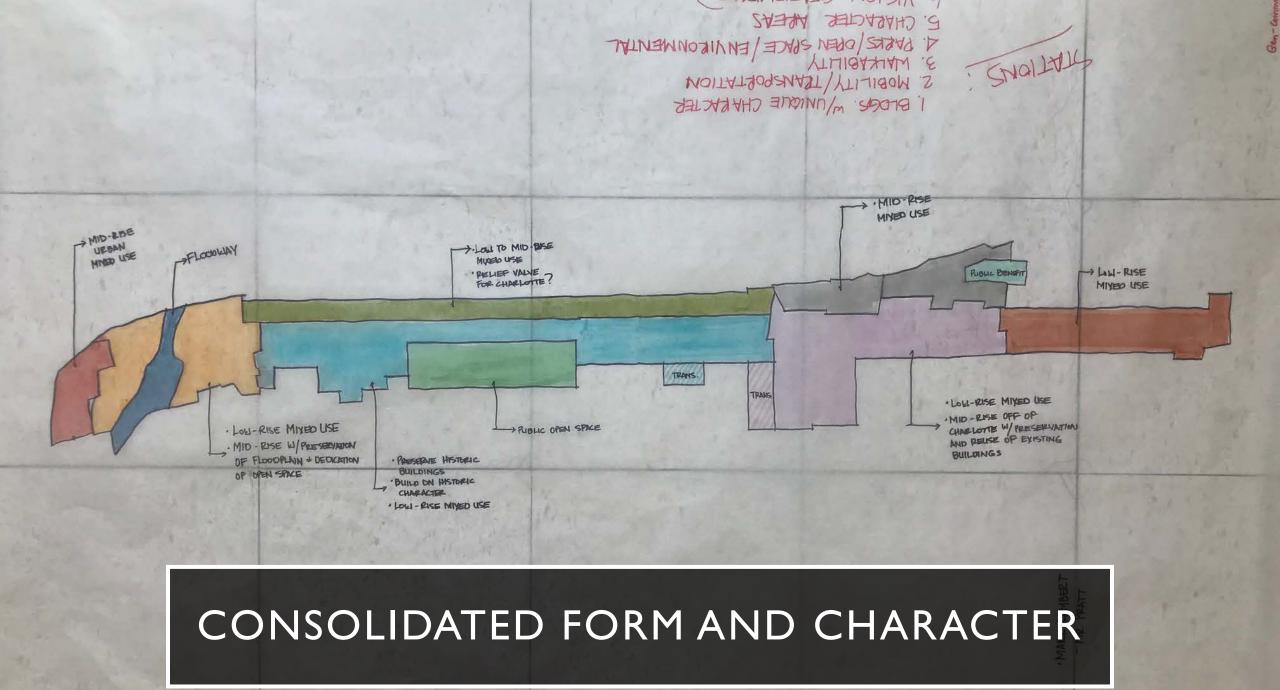


EXERCISE 3: FUTURE FORM AND CHARACTER

- For each of the new character areas outlined in Exercise 2, identify the land uses and building height YOU want to see
- Results provide us with detail on the form and function of each character area

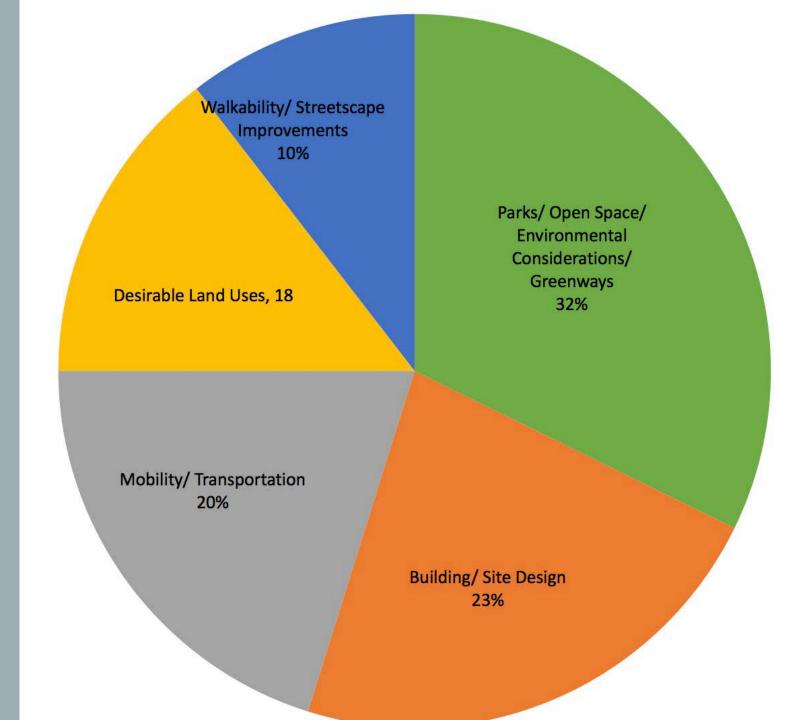








CONSOLIDATED ISSUES/PRIORITIES



Goal: Build the future character of the corridor on existing and unique assets.

Objectives:

- Incentivize adaptive reuse of existing buildings by providing additional entitlements in exchange for rehabilitation of buildings that contribute to the unique character of the area.
- Establish standards for compatible infill in areas containing buildings that contribute to the unique character of the area.
- Create standards for new development that produce a predictable pattern of development.
- Adopt clear standards for streetscape requirements that achieve a consistent character for each identified character area.

Goal: Redevelop the corridor to connect neighborhoods to resources and services.

Objectives:

- Require pedestrian friendly development.
- Plan for neighborhood daily goods and services.
- Enhance pedestrian connections off the corridor to surrounding neighborhoods.
- Implement character planning that addresses the identity, goals, and needs of the area.

Goal: Improve the walkability and safety of the corridor.

Objectives:

- Require streetscape improvements that improve walkability and contribute to the unique character of the area.
- Provide additional crosswalks at key locations to improve pedestrian safety.
- Evaluate changes to the speed limit.

GUIDING PRINCIPLES

Goal: Balance transportation needs for all users of the corridor.

Objectives:

- Plan for protected bikeways.
- Study the potential for consistent center turn lane.
- Improve accommodation of buses and enhance bus service.

GUIDING PRINCIPLES

Goal: Enhance existing open space and provide additional open space and parks that complement the intended character of the area.

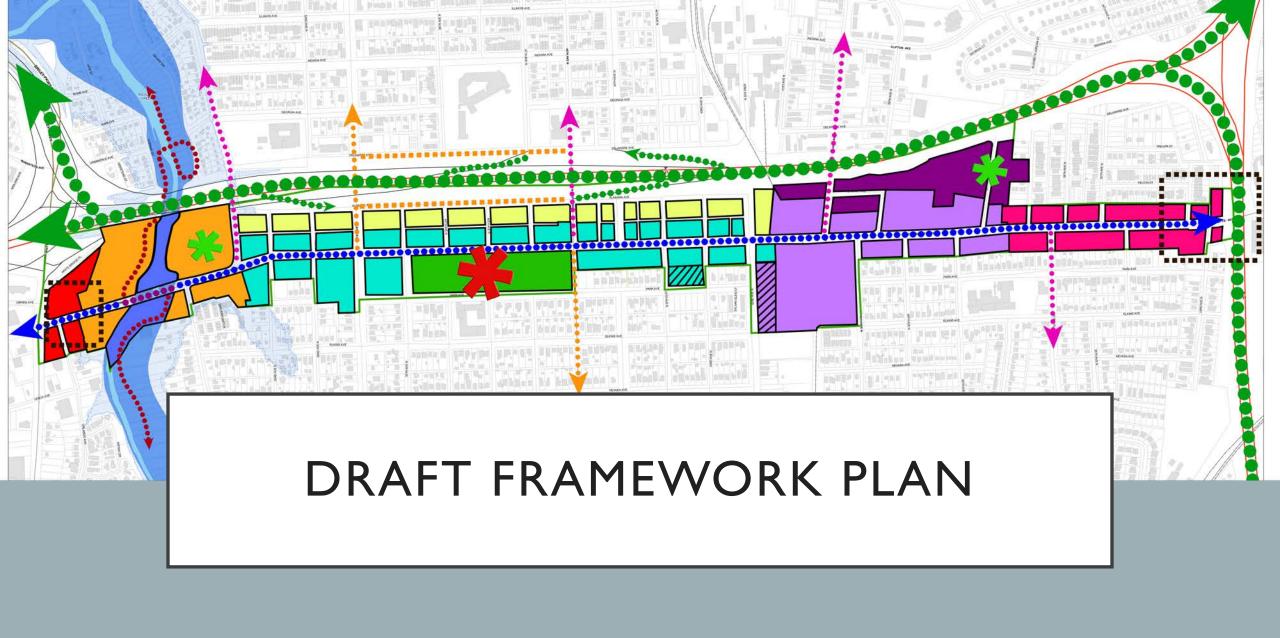
Objectives:

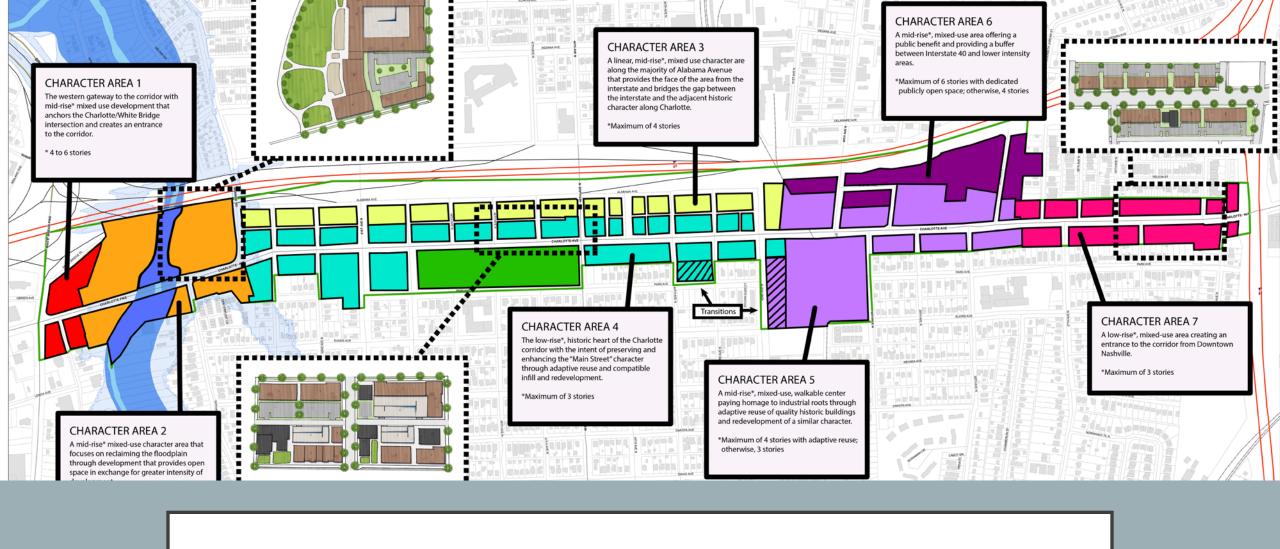
- Maintain integrity of Richland Park.
- Reclaim Richland Creek for interactive green space.
- Encourage privately owned public space to achieve a network of connected green space.
- Address stormwater needs through the use of permeable surfaces and other innovative techniques.



Charlotte Avenue is the common thread that binds the neighborhoods of West Nashville together and connects them to Downtown.

We are committed to retaining our unique character, sense of community, and history while welcoming new neighbors, businesses, innovation, and diversity.





CHARACTER AREA FRAMEWORK

CHARACTER AREA PRECEDENTS

Charlotte Avenue Corridor Study Imagery

CA₁





CA





CA2







CA3





CA7





CA4

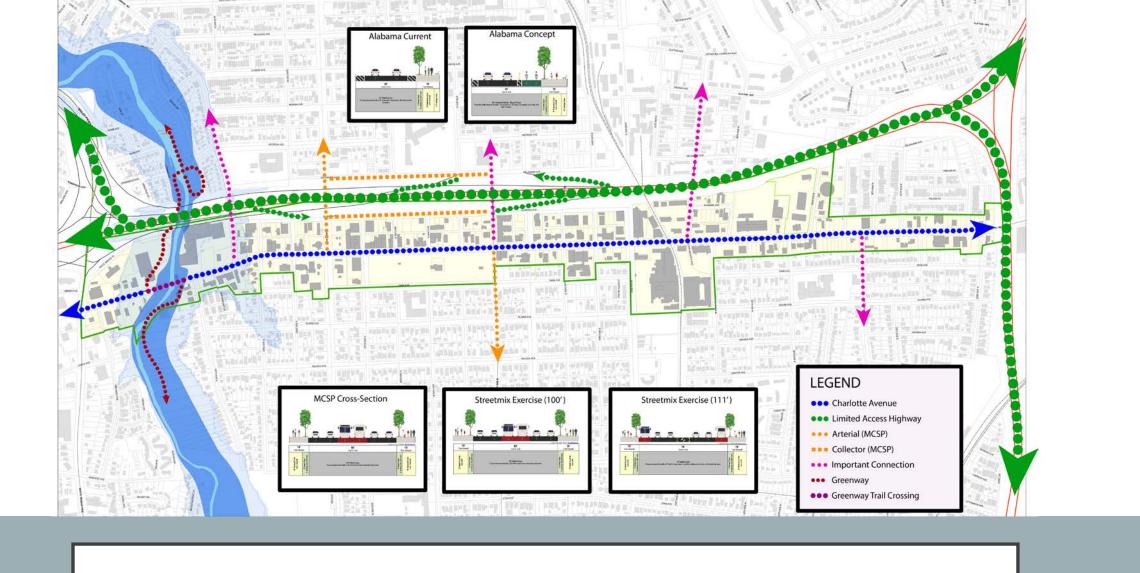




OPEN SPACE







MOBILITY FRAMEWORK



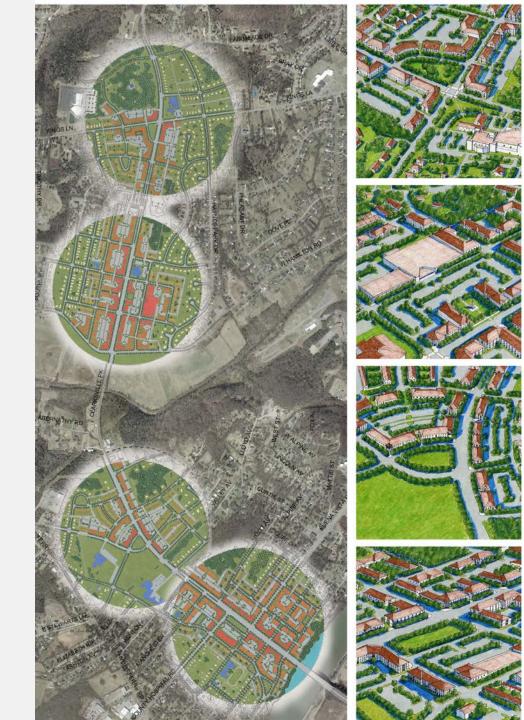
PARKS AND OPEN SPACE FRAMEWORK

6. NEXT STEPS

CHARLOTTE AVENUE WORK-IN-PROGRESS

DRAFT CORRIDOR PLAN

- Refine (based on tonight's feedback):
 - Framework Plan
 - Goals and Objectives
 - Vision Statement
- Illustrate the Vision
- Develop a Draft Plan





ILLUSTRATIVE MASTER PLAN



3D ILLUSTRATIONS

PROJECT SCHEDULE

Steering
Committee
Workshop
Week of Aug. 20th

Draft Plan
Public
Presentation
Week of Sept. 3rd

Public
Comment
Period
September 3rd-10th

Planning Commission September 27th

Check out the website for project information and important dates: CharlottePikeStudy.nashville.gov

7. BREAKOUT STATIONS

CHARLOTTE AVENUE WORK-IN-PROGRESS