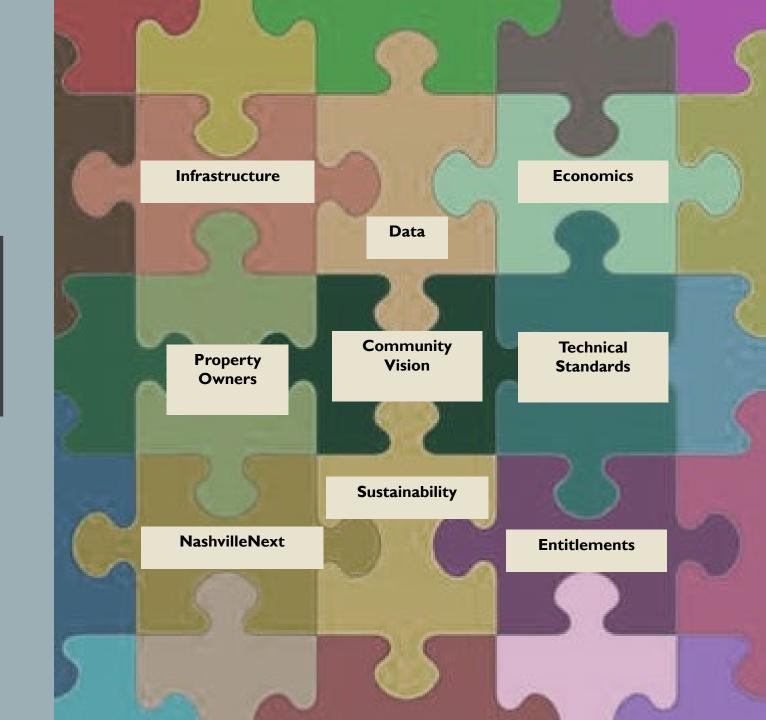


#### THANK YOU!!!

- Steering Committee Members
- Trinity Community
   Commons (Trinity United
   Methodist Church)



### AN ESSENTIAL PIECE OF THE PUZZLE



### TONIGHT'S AGENDA

- I. Charrette Overview
- 2. What We Heard
- 3. Continue to Work: Next Steps



### PHASE I PROJECT TIMELINE



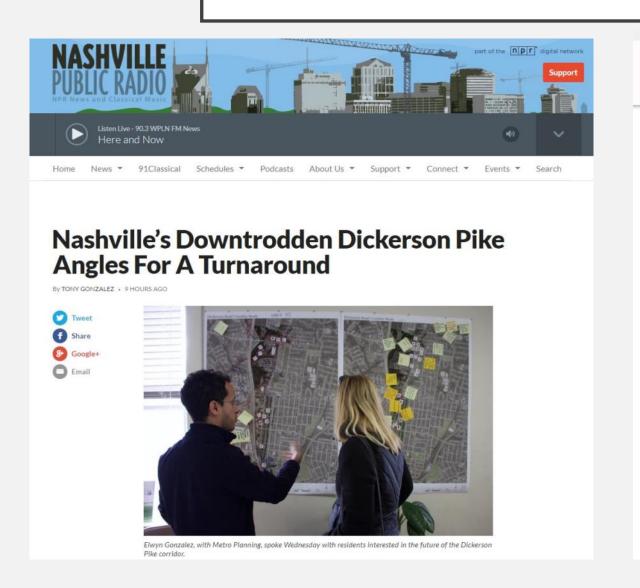


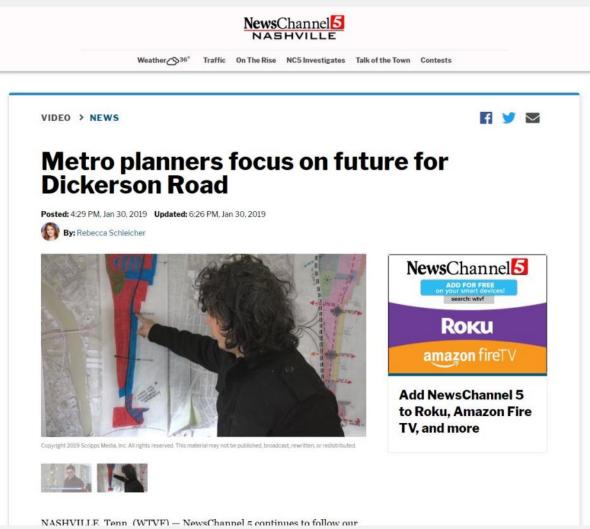






#### PLANNERS AT WORK & OPEN STUDIO









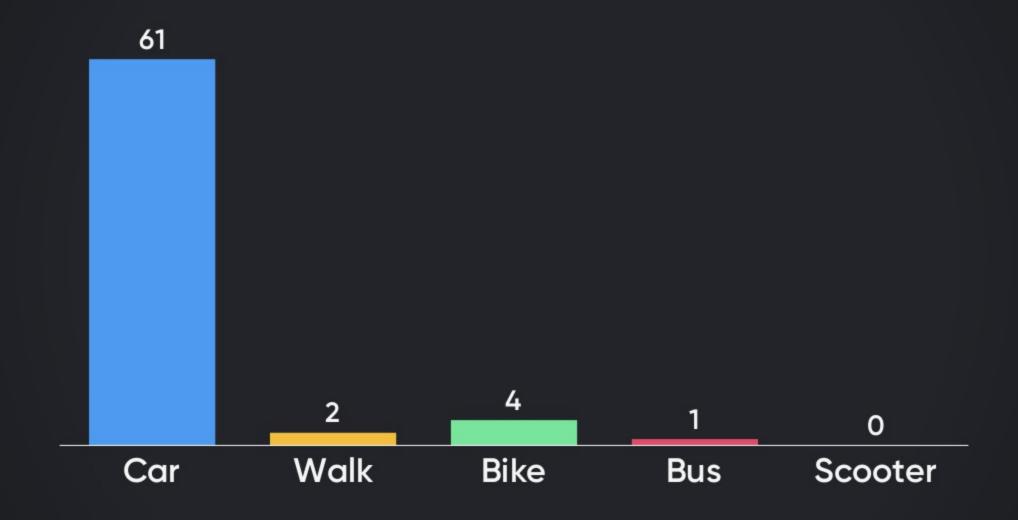
# What is the number 1 thing that you love about the study area? Use one word.



# What is the number 1 thing that bothers you about the study area? Use one word.



### How do you get around the study area?



On a scale of 1-10 how concerned are you about each of these for the future of the study area? 10 being extremely concerned.



# Use one word to describe what you hope the study area will be in the future.



### MAINTAIN & CHANGE

### **Group will identify:**

Areas that should be maintained and those that should change



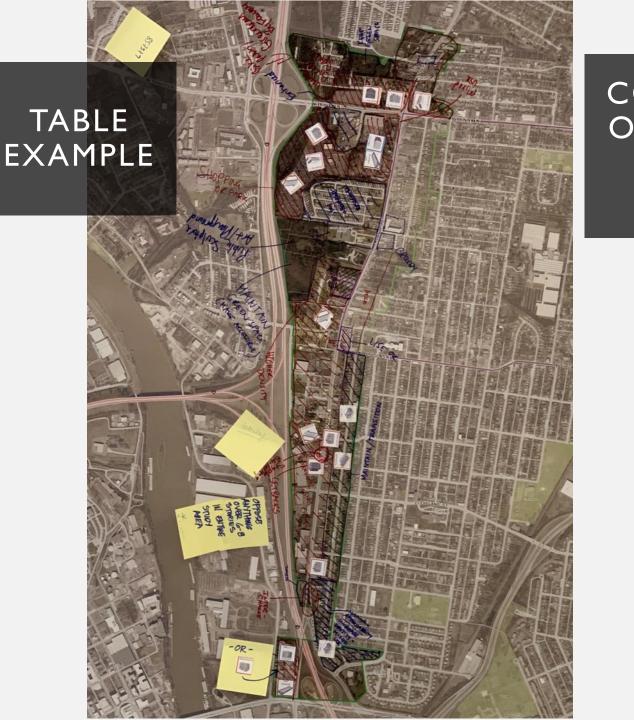


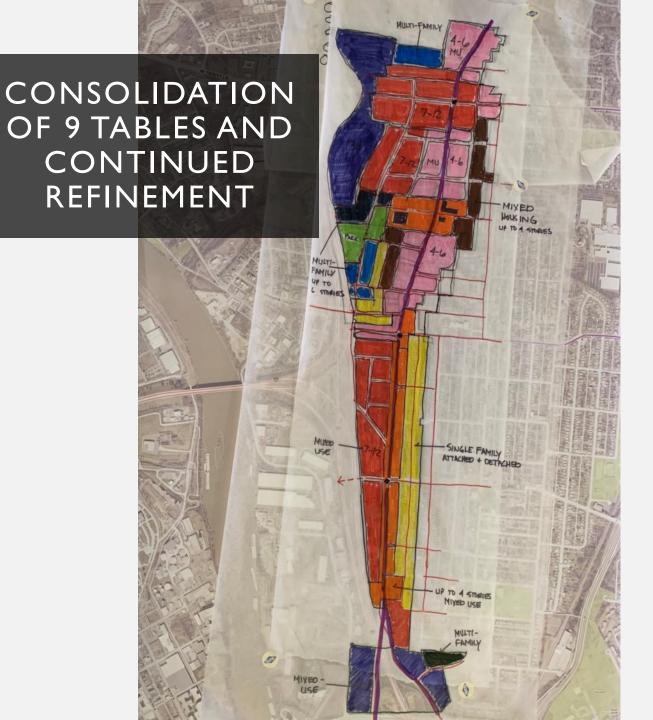
### FUTURE FORM AND CHARACTER

# Building on the results of Exercise I, your group will identify:

- Future building types
- Future building heights
- Other additional details







### DESIGN YOUR STREET

- Develop a street that addresses different ways to travel
- What is your ideal street within limited right-of-way?

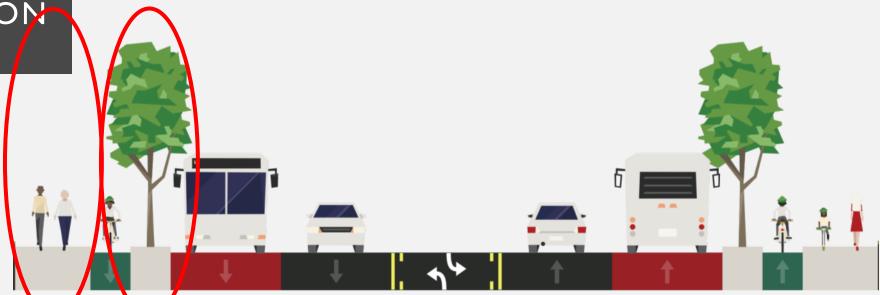


### TABLE EXAMPLES





CONSOLIDATED CROSS SECTION



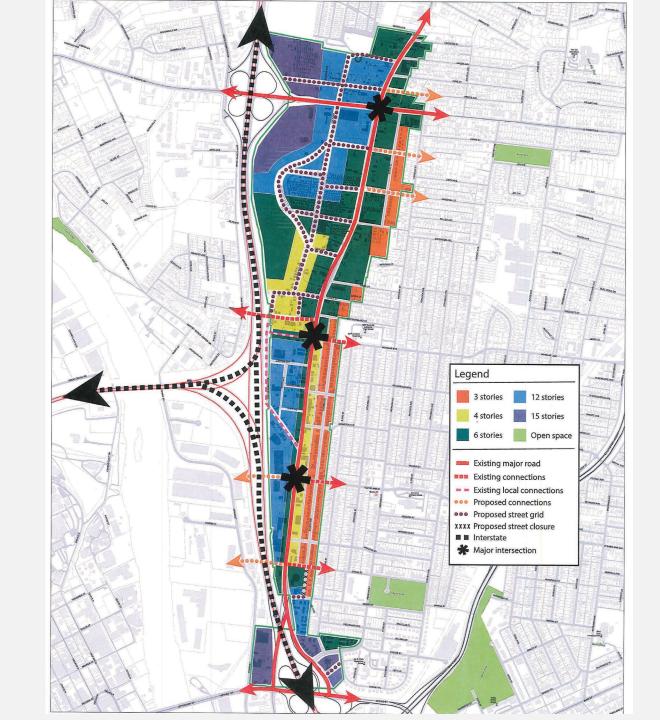
### PRELIMINARY RECOMMENDATIONS



Dickerson South, in the heart of a rapidly growing city, is ready for its renaissance. With stunning downtown skyline views, flanked by great neighborhoods, and a desire for change, we are presented with a unique opportunity to create one of Nashville's safest and most attractive streets. We embrace this moment in time to plan for Dickerson South to transform into a complete, mixed use, urban street that meets the needs of our community.

### DRAFT FRAMEWORK PLAN

- Lower scale, less intensity along east side of Dickerson
- Highest intensity along west side next to Interstate
- Introduce new open space
- Increase connections (streets and community)



### COMMUNITY CHARACTER PLANNING

Unique, recognizable character of the built environment that is different from neighboring areas













**Building Age** 


**Building Style** 

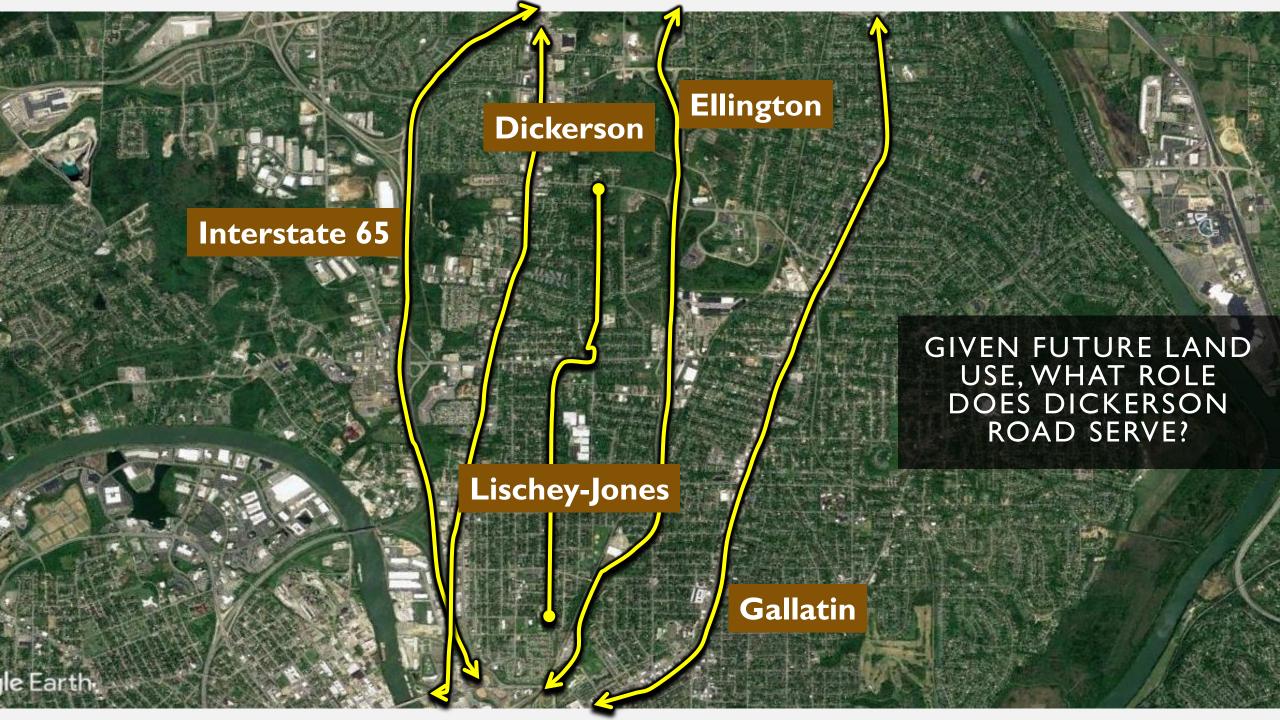
Development Patterns

Street Patterns Streetscape


Land Use

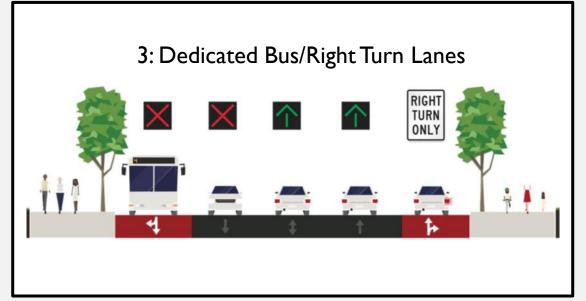
### DEVELOPMENT SCENARIOS & CHARACTER IMAGES

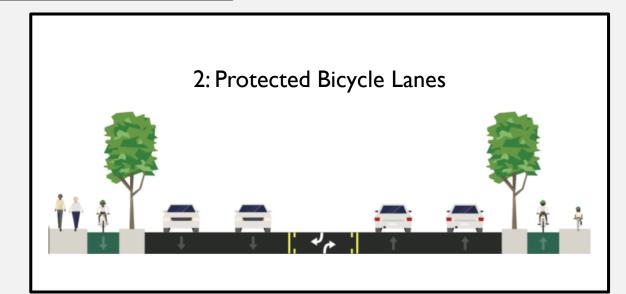


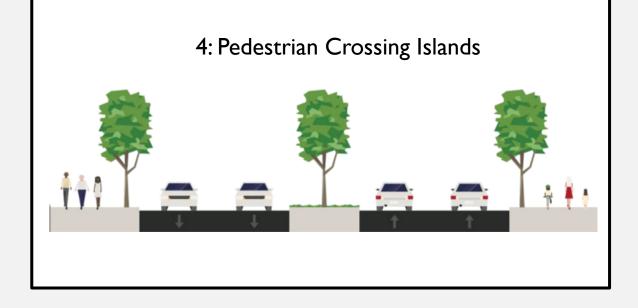


#### FOUR CROSS SECTIONS









### **NEXT STEPS**


#### MORE COORDINATION

- Issue of affordability
- Tools and resources
- Other Metro departments
- Mobility
  - Tennessee Department of Transportation
  - WeGo Public Transit
  - Greater Nashville Regional Council




#### DRAFT CORRIDOR PLAN

- Refine based on tonight's feedback and more coordination:
  - Vision and Guiding Principles
  - Framework Plan
- Illustrate the Vision Development Scenarios
- Develop a Draft Plan



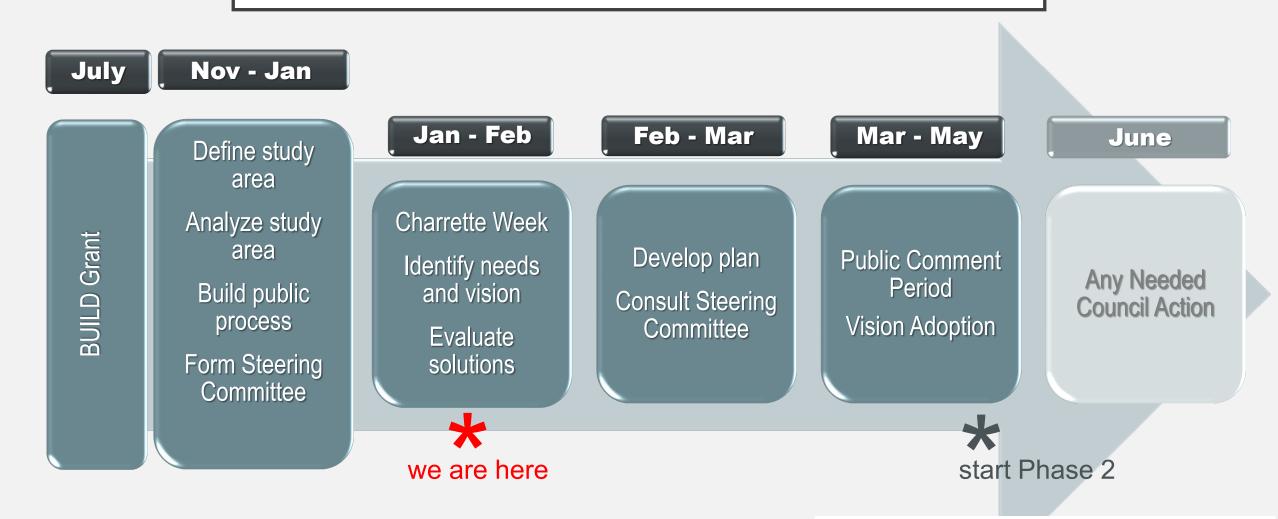
### AN IMPORTANT PIECE OF THE PUZZLE



### **BREAKOUT STATIONS**

DICKERSON ROAD WORK-IN-PROGRESS

### PHASE I PROJECT TIMELINE



DickersonRoadStudy.nashville.gov