LEBANON PIKE WORK-IN-PROGRESS PRESENTATION

Thursday, April 19, 2018

Thank You!



Thank you, Dan!





Tonight's Agenda



1. WHY ARE WE HERE?


LEBANON PIKE WORK-IN-PROGRESS PRESENTATION

WHY ARE WE HERE?

Collect ideas and Identify common expectations goals Talk about the future of **Lebanon Pike** Guide change and Articulate a vision growth

POTENTIAL OUTCOMES

Lebanon Pike Charrette



PLAN AMENDMENT

Refinements to land use policy to guide future entitlement requests

SUPPLEMENTAL POLICY

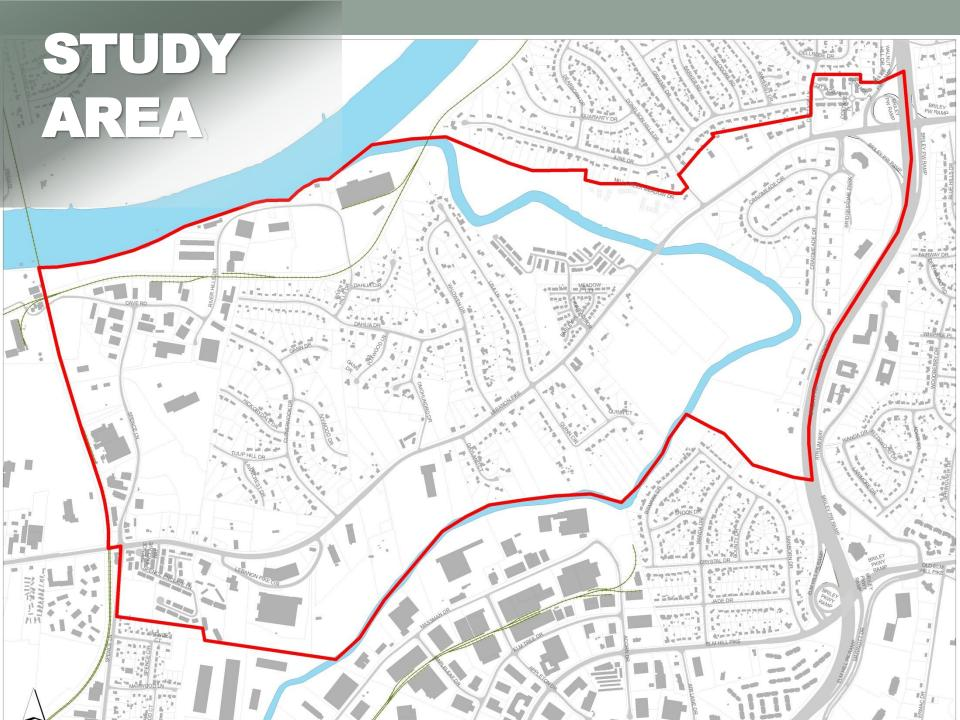
Additional guidance beyond that provided in CCM to address unique features, characteristics, or needs of an area

DEVELOPMENT SCENARIOS

Illustrate development options based on specific sites/ properties and area characteristics

2. THE PROJECT

LEBANON PIKE WORK-IN-PROGRESS PRESENTATION



STUDY TIMELINE



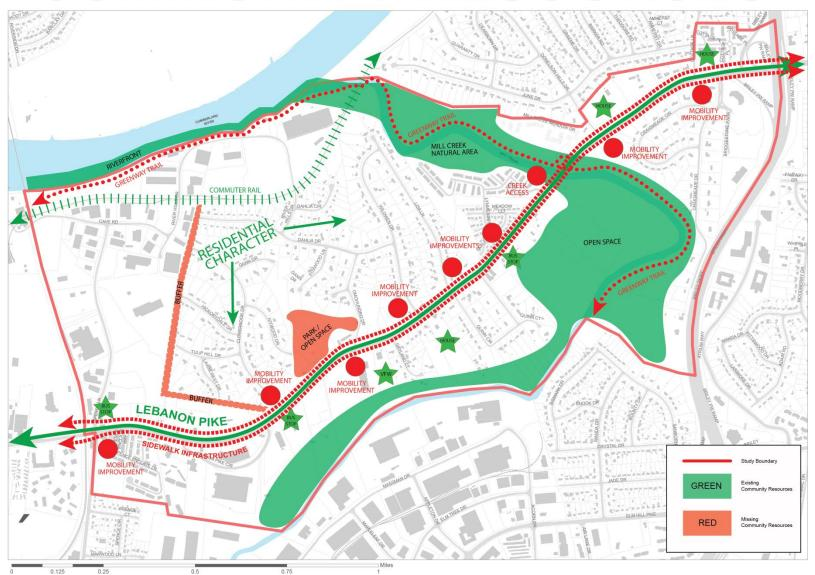
Check out the website for project information and important dates: LebanonPikeStudy.nashville.gov

3. WHAT WE HEARD

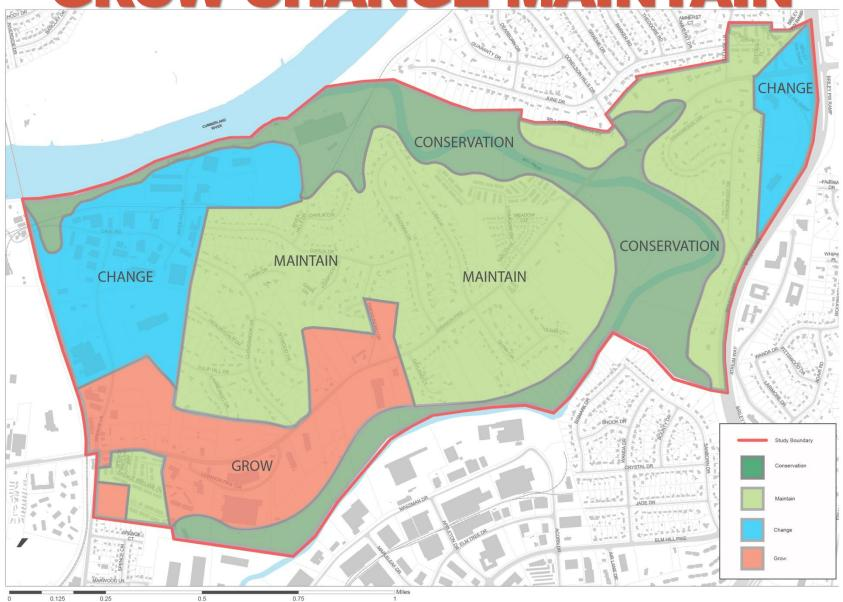
LEBANON PIKE WORK-IN-PROGRESS PRESENTATION



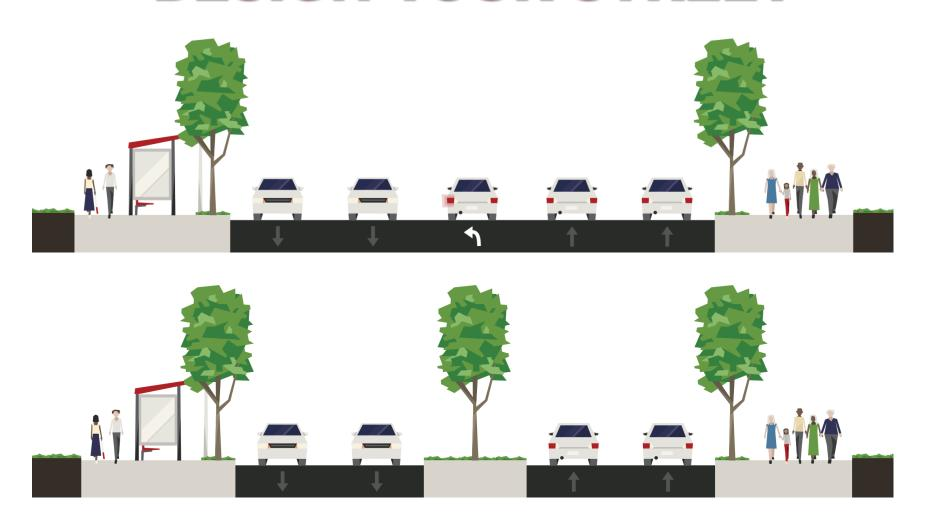
COMMUNITY RESOURCES



GROW-CHANGE-MAINTAIN



DESIGN YOUR STREET





4. PRODUCTS & SOLUTIONS

LEBANON PIKE WORK-IN-PROGRESS PRESENTATION



Vision Statement

Policy

Map

Mobility Concepts

Design Scenarios

DRAFT

Suburban pocket neighborhoods and with panoramic views of downtown natural features of the Cumberland rolling hills.

shed neighborhoods. With this growth La

VISION STATEMENT

Who we are today

What is important to us

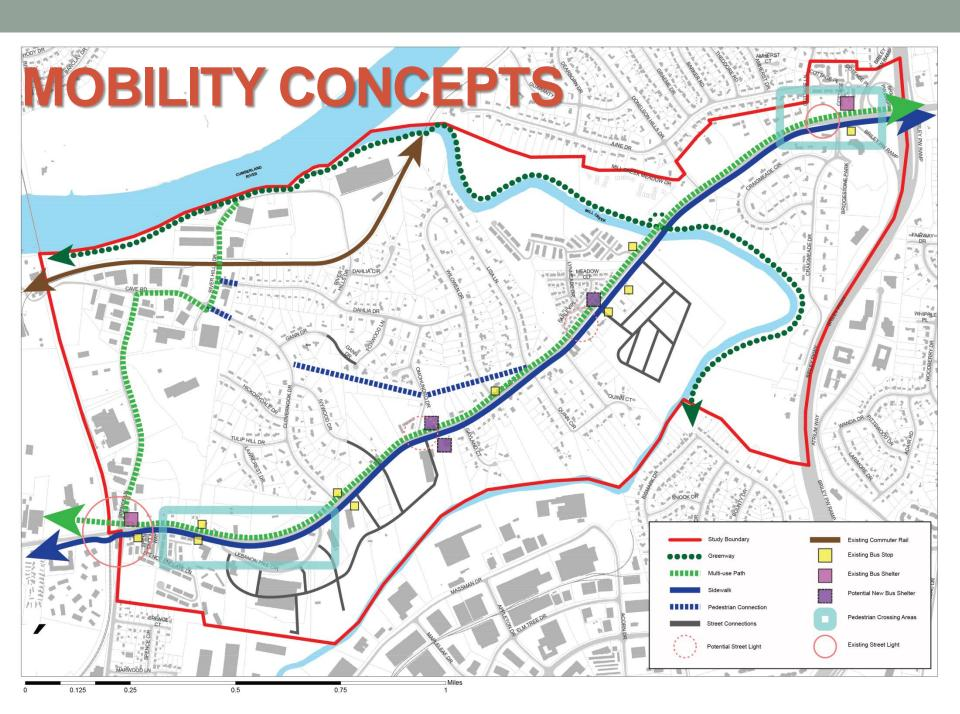
What we want to be in the future

"We are a community of well defined neighborhoods and employers with panoramic views of downtown Nashville.

We strive to protect and enhance our assets

– the Cumberland Riverfront, Mill Creek,
tree canopy, open space, and rolling hills.

We wish to grow mixed-use neighborhoods along Lebanon Pike and improve connectivity to Donelson, maintain the suburban character of our neighborhoods, and balance transportation for everyone."



STREET DESIGN - Urban

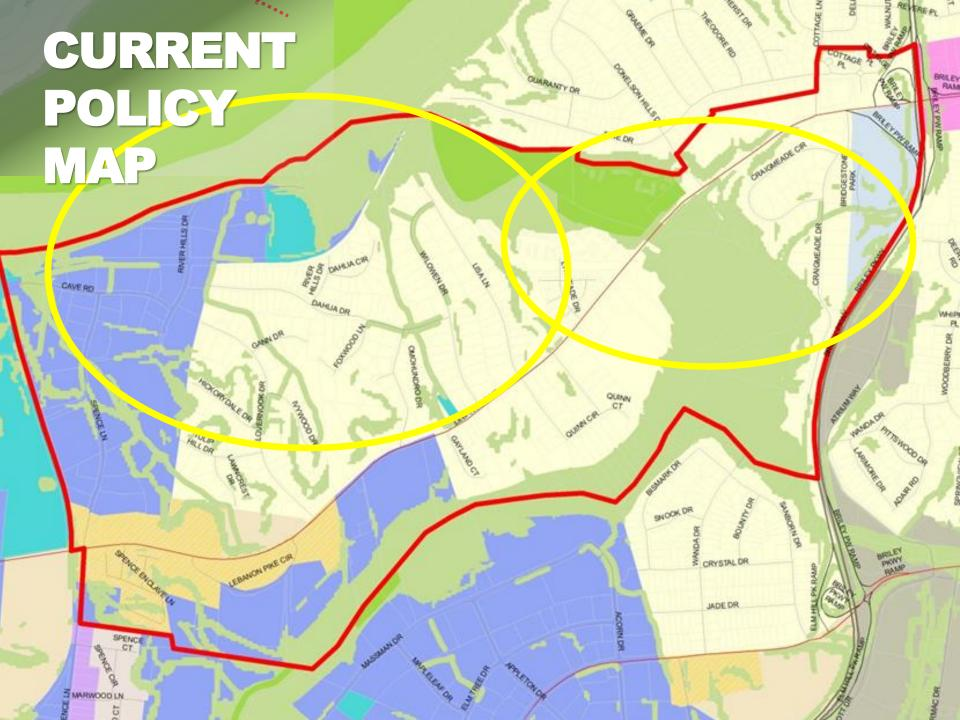


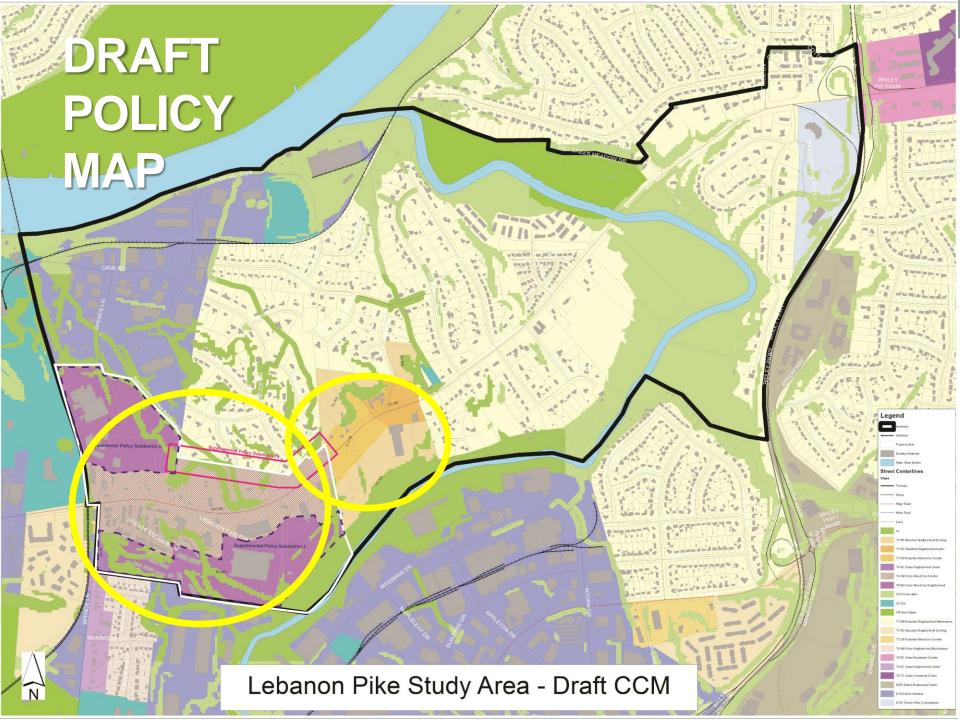
STREET DESIGN - Suburban Center



STREET DESIGN - Suburban Residential







NEW POLICY AREAS

Grow
Change
Future
Character
Missing
Resources
Street Mix



T3 Suburban
Neighborhood Center



T4 Urban
Mixed Use Neighborhood



T4 Urban
Residential Corridor



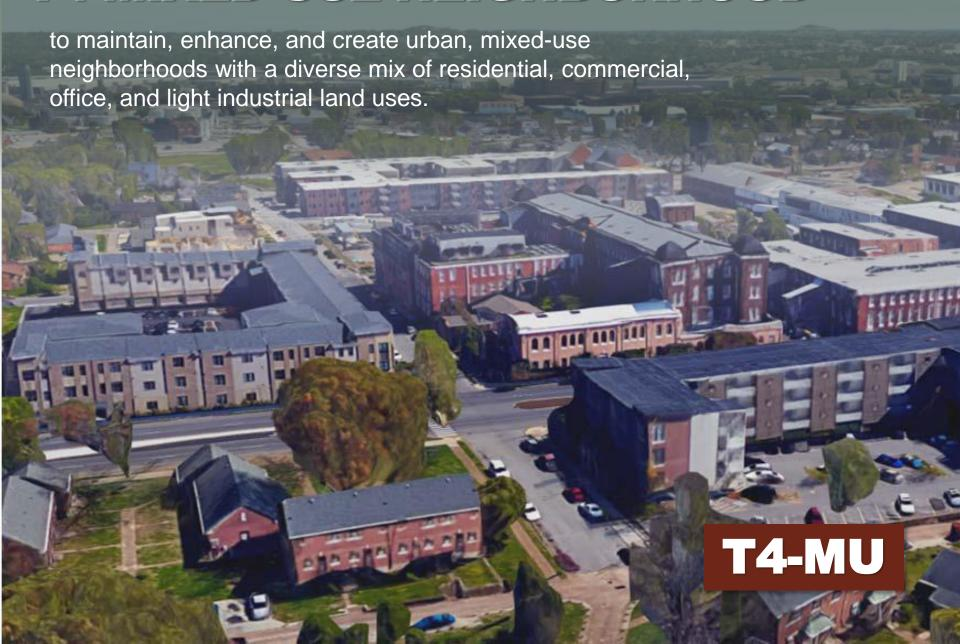
T4 Urban
Mixed Use Corridor

T3 NEIGHBORHOOD CENTER

to enhance and create suburban neighborhood centers that are compatible with the general character of suburban neighborhoods.



T4 MIXED USE NEIGHBORHOOD



T4 RESIDENTIAL CORRIDOR



T4 MIXED USE CORRIDOR

to enhance corridors by encouraging a greater mix of residential and mixed use development.



SUPPLEMENTAL POLICY

Buffer

Between existing neighborhoods and new corridor development



Infrastructure

To accommodate urban growth at west gateway



Balance

Development in mixed use areas to support industrial job base





5. STATION PARTICIPATION

LEBANON PIKE WORK-IN-PROGRESS PRESENTATION

Tell us what you think

Station 1

- Table Exercise Results
- Vision Statement

Station 2

- Mobility Concepts
- Lebanon Pike Cross Sections

Station 3

Design Scenarios

Station 4

- Grow-Change-Maintain
- Draft Policy Map
- Community Resources

STUDY TIMELINE



Check out the website for project information and important dates: **LebanonPikeStudy.nashville.gov**