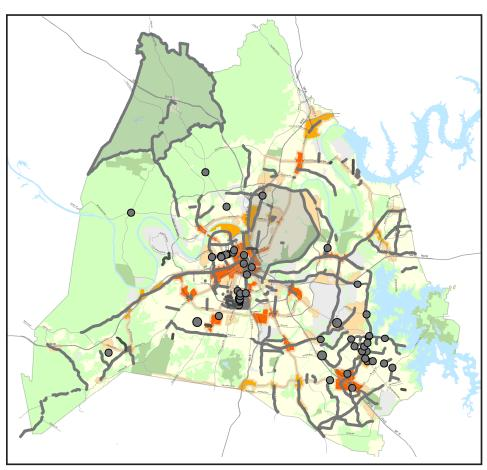
Public Works



	Spending	Projects
Spending by Public Works departments	\$1,907,337,228	207
Public Works	\$1,907,337,228	207

2016-17 2017-18 2018-19 2019-20 2020-21 2021-22 2022-23 0 600 Millions

Asset protection Capital asset - one time Capital program

Public Works

MAJOR REQUESTS

02PW020	ROADW	AY IMPROV	'EMENTS IN	I GSD.			
\$220,000,000	FY17 ■	FY18 ■	FY19 ■	FY20 ■	FY21 ■	FY22 ■	FY23 □
06PW0011	PAVING	PROGRAM	IN GSD				
\$210,000,000	FY17 ■	FY18 ■	FY19 ■	FY20 ■	FY21 ■	FY22 ■	FY23 □
06PW0019	SIDEWA	LKS - CONS	TRUCT AN	D IMPROV	E IN GSD		
\$186,886,528	FY17 ■	FY18 ■	FY19 ■	FY20 ■	FY21 ■	FY22 ■	FY23 □
96PW506	HARDIN	G PLACE E	XTENSION	(SR255) - 1	I-24E TO I-	40E	
\$94,000,000	FY17	FY18 ■	FY19 ■	FY20 🗆	FY21 🗆	FY22 🗆	FY23 □
02PW011	BRIDGE :		- MAINTEN	ANCE, REI	PAIR, REHA	BILITATIO	N, REPLACEMENTS, ETC
\$90,000,000	FY17 ■	FY18 ■	FY19 ■	FY20 ■	FY21 ■	FY22 ■	FY23 □
13PW0024	CORRID	OR REDEVI	ELOPMENT	/ INCOMP	LETE INFR	ASTRUCTU	RE PROGRAM - GSD
\$72,000,000	FY17 ■	FY18 ■	FY19 ■	FY20 ■	FY21 	FY22 ■	FY23 □
90TP001B	SIGNAL	SYSTEM-D <i>I</i>	AVIDSON C	OUNTY			
\$60,000,000	FY17 ■	FY18 ■	FY19 ■	FY20 ■	FY21 ■	FY22 ■	FY23 □
98PW010	CENTRA	L PIKE - SR	45 TO WILS	SON COUN	TY LINE (S	R 265)	
\$36,191,500	FY17	FY18 ■	FY19 ■	FY20 ■	FY21	FY22 ■	FY23 □
12PW0030	NOLENS	VILLE ROA	D (SR-11)				
\$34,200,000	FY17	FY18 🗆	FY19 🗆	FY20 🗆	FY21 🗆	FY22 🗆	FY23 □
16PW0004	I-24 EAS	T INTERCH	ANGE MOD	DIFICATION	V EXIT 60-	HICKORY H	IOLLOW PARKWAY
\$25,200,000	FY17	FY18 🗆	FY19 🗆	FY20 🗆	FY21 🗆	FY22 🗆	FY23 □

NI . I							
Number of a	ctive projects	207		Tota	s 1 ,9	07,337,228	3
Project statu	JS	# projects		FY1	7 \$5	84,693,700)
Completed		6		FY1	8 \$2	250,065,000)
Deleted		10		FY1	9 \$2	296,066,750)
New		28		FY2	0 \$2	266,490,351	
Redirected		43		FY2	1 \$2	256,667,907	7
Resubmitted	d-In Progress	28		FY2	2 \$2	253,353,520)
Resubmitted	d-Not Started	151		FY2	3 \$1	.80,500,000)
00PW006 In progress Council Districts	ATIS TRAVELER ATIS traveler info	rmation using ITS	communication	ns and CCTV	Tax district GSD	Category Infr	rastructure
\$1,891,100	FY2017	FY2018	FY2019	FY2020	FY2021	FY2022	FY2023
Federal Funds	\$1,891,100		112013	112020	112021	112022	112023
01PW010 In progress		OUTE PAVING PR		PS - USD			
Council Districts	Countywide	and ramps (ADA	compliance). pe Asset protect	ion	Tax district USD	Category Infr	astructure
Council Districts				ion FY2020	Tax district USD	Category Infr	astructure FY2023
Council Districts	Countywide FY2017	Ту FY201 8	pe Asset protect				
Council Districts \$2,000,000 Proposed G.O. Boo	### Countywide ### FY2017 Inds \$1,000,000 ### CONVENIENCE	FY2018 0 \$1,000,000 / RECYCLING CE	FY2019 ENTERS	FY2020	FY2021	FY2022	FY2023
Council Districts \$2,000,000 Proposed G.O. Boo	Countywide FY2017 nds \$1,000,000 CONVENIENCE Construction of recommendations are seen to the construction of recommendation.	FY2018 0 \$1,000,000	FY2019 ENTERS ience centers. E	FY2020	FY2021	FY2022	FY2023
\$2,000,000 Proposed G.O. Bor 02PW006 In progress	Countywide FY2017 nds \$1,000,000 CONVENIENCE Construction of recommendations are seen to the construction of recommendation.	FY2018 0 \$1,000,000 / RECYCLING CE ecycling / conven st area of county	FY2019 ENTERS ience centers. E	FY2020 Ezell Pike sitenmended.	FY2021	FY2022	FY2023 een approved.
S2,000,000 Proposed G.O. Bor D2PW006 In progress Council Districts	Countywide FY2017 nds \$1,000,000 CONVENIENCE Construction of rough of the center in we	FY2018 0 \$1,000,000 / RECYCLING CE ecycling / conven st area of county	FY2019 ENTERS ience centers. Ehas been recom	FY2020 Ezell Pike sitenmended.	FY2021 e in South Nashvil	FY2022	FY2023 een approved.
Council Districts \$2,000,000 Proposed G.O. Bor 02PW006 In progress Council Districts \$2,500,000	Countywide FY2017 nds \$1,000,000 CONVENIENCE Construction of rough center in we are served as a ser	FY2018 0 \$1,000,000 / RECYCLING CE ecycling / conven st area of county Ty FY2018	FY2019 ENTERS ience centers. E has been recompe Capital asset	FY2020 Ezell Pike sitenmended one time	FY2021 e in South Nashvil Tax district GSD	FY2022 le area has be Category Infr	FY2023 een approved.
Council Districts \$2,000,000 Proposed G.O. Boi 02PW006 In progress Council Districts \$2,500,000 Proposed G.O. Boi	Countywide FY2017 nds \$1,000,000 CONVENIENCE Construction of rounce center in we are sented in the sented in th	FY2018 0 \$1,000,000 / RECYCLING CE ecycling / conven st area of county Ty FY2018	FY2019 ENTERS ience centers. E has been recom pe Capital asset FY2019	Ezell Pike site nmended one time FY2020	FY2021 e in South Nashvil Tax district GSD FY2021	FY2022 le area has be Category Infr FY2022	FY2023 een approved. rastructure FY2023
Council Districts \$2,000,000 Proposed G.O. Bor 02PW006 In progress Council Districts \$2,500,000 Proposed G.O. Bor 02PW011	Countywide FY2017 nds \$1,000,000 CONVENIENCE Construction of rouse center in we as a second construction of rouse center in we as a second countywide c	FY2018 0 \$1,000,000 / RECYCLING CE ecycling / conven st area of county Ty FY2018 0 \$500,000 RAM - MAINTENA	FY2019 ENTERS ience centers. E has been recompe Capital asset FY2019	Ezell Pike site amended one time FY2020	FY2021 e in South Nashvil Tax district GSD FY2021 ATION, REPLACE	FY2022 le area has be Category Infr FY2022 MENTS, ETC	een approved. rastructure FY2023
	Countywide FY2017 nds \$1,000,000 CONVENIENCE Construction of reduce center in we are sented in the sented in th	FY2018 0 \$1,000,000 / RECYCLING CE ecycling / conven st area of county Ty FY2018 0 \$500,000 RAM - MAINTENA nce, repair, rehabations.	FY2019 ENTERS ience centers. E has been recompe Capital asset FY2019	Ezell Pike site nmended one time FY2020 REHABILITA	FY2021 e in South Nashvil Tax district GSD FY2021 ATION, REPLACE	FY2022 le area has be Category Infr FY2022 MENTS, ETC	een approved. astructure FY2023 de program
Council Districts \$2,000,000 Proposed G.O. Bot 02PW006 In progress Council Districts \$2,500,000 Proposed G.O. Bot 02PW011 In progress	Countywide FY2017 Inds \$1,000,000 CONVENIENCE Construction of rous center in we are senter in we are senter. The senter in th	FY2018 0 \$1,000,000 / RECYCLING CE ecycling / conven st area of county Ty FY2018 0 \$500,000 RAM - MAINTENA nce, repair, rehabations.	FY2019 ENTERS ience centers. E has been recom pe Capital asset FY2019 NCE, REPAIR, illitation, replace	Ezell Pike site nmended one time FY2020 REHABILITA	FY2021 e in South Nashvil Tax district GSD FY2021 ATION, REPLACE , box culverts, var	FY2022 le area has be Category Infr FY2022 MENTS, ETC ious countywi	een approved. astructure FY2023 de program

02PW013	DOWNTOWN RE						
Not started	Downtown redeve	,					
Council Districts	Countywide	Countywide Type Capital asset - one time			Tax district GSD	Category Infrastructure	
\$15,000,000	FY2017	FY2018	FY2019	FY2020	FY2021	FY2022	FY2023
Proposed G.O. Bo	nds \$5,000,000	\$2,000,000	\$2,000,000	\$2,000,000	\$2,000,000	\$2,000,000	
02PW015	INTERSECTION I	MPROVEMENTS	S- COUNTYWIE	DE			
Not started	Intersection impro	vements.					
Council Districts	Countywide	Ty	Type Capital program			Category Infrastructure	
\$23,850,000	FY2017	FY2018	FY2019	FY2020	FY2021	FY2022	FY2023
Federal Funds	\$5,850,000						
Proposed G.O. Bo	nds \$3,000,000	\$3,000,000	\$3,000,000	\$3,000,000	\$3,000,000	\$3,000,000	
02PW016	LIGHTING UPGRA	ADES IN GSD F	OR STATE HIG	HWAYS AND	INTERSTATES		
Not started	Lighting upgrades	in GSD for state	highways and	interstates.			
Council Districts	Countywide	Ty	pe Capital prog	ram	Tax district GSD	Category Infra	structure
\$12,000,000	FY2017	FY2018	FY2019	FY2020	FY2021	FY2022	FY2023
Proposed G.O. Bo	nds \$2,000,000	\$2,000,000	\$2,000,000	\$2,000,000	\$2,000,000	\$2,000,000	
02PW020	ROADWAY IMPR	OVEMENTS IN	GSD.				
In progress	Roadway improve resurfacing, mark		ersections, signa	ls, paving main	tenance,		
		8,	301101				
Council Districts	Countywide	O,	pe Capital prog	ram	Tax district GSD	Category Infra	structure
Council Districts \$220,000,000	Countywide FY2017	O,		ram <i>F</i> Y2020	Tax district GSD	Category Infra	structure FY2023
\$220,000,000	FY2017	Ty FY2018	pe Capital prog	FY2020	FY2021		
\$220,000,000 Proposed G.O. Bo	FY2017	FY2018) \$25,000,000	rpe Capital prog FY2019 \$25,000,000	FY2020	FY2021	FY2022	
\$220,000,000 Proposed G.O. Bo 02TP002	FY2017 nds \$20,000,000	FY2018 0 \$25,000,000 EMENT PROGR	FY2019 \$25,000,000	FY2020 \$50,000,000	FY2021 \$50,000,000	FY2022 \$50,000,000	FY2023
\$220,000,000 Proposed G.O. Bo 02TP002 In progress	FY2017 nds \$20,000,000	FY2018 0 \$25,000,000 EMENT PROGR	FY2019 \$25,000,000	FY2020 \$50,000,000 v traffic signal	FY2021 \$50,000,000	FY2022 \$50,000,000	FY2023
	ry2017 nds \$20,000,000 TRAFFIC MANAG Annual growth tra	FY2018 0 \$25,000,000 EMENT PROGR	FY2019 \$25,000,000 AM - GSD	FY2020 \$50,000,000 v traffic signal	FY2021 \$50,000,000	FY2022 \$50,000,000 sting signals as	FY2023
\$220,000,000 Proposed G.O. Bo 02TP002 In progress Council Districts	ry2017 nds \$20,000,000 TRAFFIC MANAG Annual growth trac Countywide FY2017	FY2018 0 \$25,000,000 EMENT PROGR ffic signal equipr Ty FY2018	FY2019 \$25,000,000 AM - GSD ment install new	FY2020 \$50,000,000 v traffic signal: ram	\$50,000,000 s and modify exi Tax district GSD	\$50,000,000 sting signals as Category Infra:	FY2023 needed.
\$220,000,000 Proposed G.O. Bo 02TP002 In progress Council Districts \$10,000,000 Proposed G.O. Bo	ry2017 nds \$20,000,000 TRAFFIC MANAG Annual growth trac Countywide FY2017	FY2018 0 \$25,000,000 EMENT PROGR ffic signal equipr Ty FY2018 \$5,000,000	FY2019 \$25,000,000 AM - GSD ment install new type Capital prog	FY2020 \$50,000,000 v traffic signal: ram	\$50,000,000 s and modify exi Tax district GSD	\$50,000,000 sting signals as Category Infra:	FY2023 needed.
\$220,000,000 Proposed G.O. Bo 02TP002 In progress Council Districts \$10,000,000 Proposed G.O. Bo 02UW010	FY2017 nds \$20,000,000 TRAFFIC MANAG Annual growth trait Countywide FY2017 nds \$5,000,000	FY2018 0 \$25,000,000 EMENT PROGR ffic signal equipr Ty FY2018 \$5,000,000	FY2019 \$25,000,000 AM - GSD ment install new type Capital prog	FY2020 \$50,000,000 v traffic signal: ram	\$50,000,000 s and modify exi Tax district GSD	\$50,000,000 sting signals as Category Infra:	FY2023 needed.
\$220,000,000 Proposed G.O. Bo 02TP002 In progress Council Districts \$10,000,000	FY2017 nds \$20,000,000 TRAFFIC MANAG Annual growth tra Countywide FY2017 nds \$5,000,000 BIKEWAYS PROC	FY2018 0 \$25,000,000 EMENT PROGR ffic signal equipr Ty FY2018 \$5,000,000 GRAM STRATEG vs in the USD.	FY2019 \$25,000,000 AM - GSD ment install new type Capital prog	FY2020 \$50,000,000 v traffic signal ram FY2020	\$50,000,000 s and modify exi Tax district GSD	\$50,000,000 sting signals as Category Infra:	ry2023 needed. structure Fy2023
\$220,000,000 Proposed G.O. Bo 02TP002 In progress Council Districts \$10,000,000 Proposed G.O. Bo 02UW010 In progress	FY2017 nds \$20,000,000 TRAFFIC MANAG Annual growth trace Countywide FY2017 nds \$5,000,000 BIKEWAYS PROC Construct bikeway	FY2018 0 \$25,000,000 EMENT PROGR ffic signal equipr Ty FY2018 \$5,000,000 GRAM STRATEG vs in the USD.	FY2019 \$25,000,000 AM - GSD ment install new ripe Capital prog FY2019	FY2020 \$50,000,000 v traffic signal ram FY2020	FY2021 \$50,000,000 s and modify exi Tax district GSD FY2021	FY2022 \$50,000,000 sting signals as Category Infra: FY2022	ry2023 needed. structure Fy2023

03PW0017 ROADS RECONSTRUCTIONS

Not started Full depth repair.

Council Districts Countywide Type Capital program Tax district GSD Category Infrastructure

\$15,000,000 FY2017 FY2018 FY2019 FY2020 FY2021 FY2022 FY2023

Proposed G.O. Bonds \$2,500,000 \$2,500,000 \$2,500,000 \$2,500,000 \$2,500,000

03PW0018 EMERGENCY ROADS PROJECTS

Not started Emergency roads projects community -wide.

Council Districts Countywide Type Contingency Tax district GSD Category Infrastructure

\$6,000,000 FY2017 FY2018 FY2019 FY2020 FY2021 FY2022 FY2023

Proposed G.O. Bonds \$1,000,000 \$1,000,000 \$1,000,000 \$1,000,000 \$1,000,000

04PW0007 NORTH NASHVILLE ACCESS STUDY- INTERSECTION IMPROVEMENTS

Not started Intersection capacity improvements per the North Nashville access study to include engineering, right-of-

way, construction and signalization.

Council Districts Countywide Type Capital asset - one time Tax district GSD Category Infrastructure

\$3,500,000 FY2017 FY2018 FY2019 FY2020 FY2021 FY2022 FY2023

Proposed G.O. Bonds \$500,000 \$3,000,000

06PW0011 PAVING PROGRAM IN GSD

In progress Roadway maintenance for resurfacing, paving, and marking.

Council Districts Countywide Type Capital program Tax district GSD Category Infrastructure

\$210,000,000 FY2017 FY2018 FY2019 FY2020 FY2021 FY2022 FY2023

Proposed G.O. Bonds \$35,000,000 \$35,000,000 \$35,000,000 \$35,000,000 \$35,000,000

06PW0019 SIDEWALKS - CONSTRUCT AND IMPROVE IN GSD

In progress Sidewalks, construct and improve in accordinance with Mayor's sidewalk plan. [amounts amended by

Councilmember Allen].

Council Districts Countywide Type Capital program Tax district GSD Category Infrastructure

\$186,886,528 FY2017 FY2018 FY2019 FY2020 FY2021 FY2022 FY2023

Proposed G.O. Bonds \$30,000,000 \$30,450,000 \$30,906,750 \$31,370,351 \$31,840,907 \$32,318,520

06PW0026 TDOT STATE ROUTE PAVING PROGRAM - RAMPS - GSD

In progress Rehab sidewalks and ramps in GSD.

Council Districts Countywide Type Capital program Tax district GSD Category Infrastructure

\$4,000,000 FY2017 FY2018 FY2019 FY2020 FY2021 FY2022 FY2023

Proposed G.O. Bonds \$2,000,000 \$2,000,000

09PW0001 UNDERGROUND STORAGE TANK PROGRAM Not started Engineering and construction activities. Council Districts Tax district GSD Countywide Category Infrastructure Type Capital program \$900,000 FY2017 FY2018 FY2019 FY2020 FY2021 FY2022 FY2023 Proposed G.O. Bonds \$400,000 \$100,000 \$100,000 \$100,000 \$100,000 \$100,000 10PW0001 INTELLIGENT TRAFFIC SYSTEMS -NEXT PHASES Not started Communications devices; arterial deployment, wayfinding and guidance TIP items 2008 -2011. Council Districts Countywide Type Capital asset - one time Tax district GSD Category Infrastructure FY2019 \$4,510,000 FY2017 FY2018 FY2020 FY2021 FY2022 FY2023 Proposed G.O. Bonds \$1,000,000 \$710,000 Federal Funds \$2,800,000 INTERSECTION ACCIDENT MITIGATION IMPLEMENTATION 10PW0003 Not started Implement intersection improvements to mitigate high accident rates. Council Districts Countywide Type Capital asset - one time Tax district GSD Category Infrastructure \$5,125,000 FY2017 FY2018 FY2019 FY2020 FY2021 FY2022 FY2023 Federal Funds \$5,125,000 11PW0002 PARKING GARAGE FACILITIES AND EQUIPMENT NEEDS Not started Registers, gates and safety lighting, system upgrades. Council Districts Countywide Type General maintenance Tax district GSD Category Infrastructure \$1,000,000 FY2017 FY2018 FY2019 FY2020 FY2021 FY2022 FY2023 Proposed G.O. Bonds \$500,000 \$500,000 11PW0003 SNOW REMOVAL EQUIPMENT AND STORAGE FACILITIES Salt bin replacements and other snow removal equipment. Not started Council Districts Countywide Type General maintenance Tax district GSD Category Non-infrastructure \$150,000 FY2018 FY2020 FY2022 FY2017 FY2019 FY2021 FY2023 Proposed G.O. Bonds \$150,000 11PW0006 BIKEWAYS PROGRAM STRATEGIC PLAN GSD In progress Bikeways construction in the GSD.

FY2020

\$2,400,000

Type Capital program

FY2019

\$2,400,000

FY2018

\$2,400,000

Tax district GSD

FY2021

Category Infrastructure

FY2023

FY2022

Council Districts

Proposed G.O. Bonds

\$9,600,000

Countywide

FY2017

\$2,400,000

11PW0007 INTELLIGENT TRANSPORTATION SYSTEM (ITS) FOR TRAFFIC MANAGEMENT IN GSD

Not started ITS facilities, equipment and communication cabling for traffic management in GSD.

Council Districts Countywide Type Capital asset - one time Tax district GSD Category Non-infrastructure

\$5,000,000 FY2017 FY2018 FY2019 FY2020 FY2021 FY2022 FY2023

Proposed G.O. Bonds \$1,000,000 \$4,000,000

12PW0015 ARTERIAL CORRIDOR ITS COMMUNICATION

Not started Expanded system for ITS communications and DMS and CCTV camera deployment.

Council Districts Countywide Type Capital program Tax district GSD Category Infrastructure

\$3,000,000 FY2017 FY2018 FY2019 FY2020 FY2021 FY2022 FY2023

Proposed G.O. Bonds \$600,000 Federal Funds \$2,400,000

13PW0024 CORRIDOR REDEVELOPMENT / INCOMPLETE INFRASTRUCTURE PROGRAM - GSD

In progress Corridor redevelopment / incomplete infrastructure program - GSD.

Council Districts Countywide Type Capital asset - one time Tax district GSD Category Infrastructure

\$72,000,000 FY2017 FY2018 FY2019 FY2020 FY2021 FY2022 FY2023

Proposed G.O. Bonds \$12,000,000 \$12,000,000 \$12,000,000 \$12,000,000 \$12,000,000

13PW0025 CORRIDOR REDEVELOPMENT / INCOMPLETE INFRASTRUCTURE PROGRAM - USD

In progress Corridor redevelopment / incomplete infrastructure program - USD.

Council Districts Countywide Type Capital asset - one time Tax district USD Category Infrastructure

\$10,000,000 FY2017 FY2018 FY2019 FY2020 FY2021 FY2022 FY2023

Proposed G.O. Bonds \$10,000,000

15PW0016 PATHWAY CONSTRUCTION - FROM NASHVILLE ZOO TO CROFT MIDDLE SCHOOL

Not started Pathway construction - from Nashville Zoo to Croft Middle School.

Council Districts Countywide Type Capital asset - one time Tax district GSD Category Infrastructure

\$150,000 FY2017 FY2018 FY2019 FY2020 FY2021 FY2022 FY2023

Proposed G.O. Bonds \$150,000

16PW0001 STREET LIGHTING FOOTERS REPLACEMENTS CW

Not started Replacement of footers or bases CW for street lighting.

Council Districts Countywide Type Capital program Tax district GSD Category Infrastructure

\$150,000 FY2017 FY2018 FY2019 FY2020 FY2021 FY2022 FY2023

Proposed G.O. Bonds \$150,000

16PW0002 QUIET ZONES ALONG 3 RAILROAD CORRIDORS -CW

Not started Add railroad quiet zones along 3 railroad corridors.

Council Districts Countywide Type Study or plan Tax district GSD Category Infrastructure

\$5,000,000 FY2017 FY2018 FY2019 FY2020 FY2021 FY2022 FY2023

Proposed G.O. Bonds \$5,000,000

16PW0003 TRASH AND RECYCLING EQUIPMENT

Not started Included landfill maintenance; buzzard hollow; carts, trash, recycling; roll off containers; dual trash/recycling

containers.

Council Districts Countywide Type Asset protection Tax district GSD Category Non-infrastructure

\$8,737,500 FY2017 FY2018 FY2019 FY2020 FY2021 FY2022 FY2023

Proposed G.O. Bonds \$1,362,500 \$3,175,000 \$2,175,000 \$675,000 \$675,000 \$675,000

16PW0007 MULTIMODAL MOBILITY STUDY - SHORT-TERM IMPROVEMENTS

Not started Multimodal mobility study - short-term improvements - engineering and construction phases within the

inner-loop.

Council Districts Countywide Type Capital program Tax district GSD Category Infrastructure

\$6,000,000 FY2017 FY2018 FY2019 FY2020 FY2021 FY2022 FY2023

Proposed G.O. Bonds \$4,000,000 \$1,000,000

17PW0001 SIDEWALK COLLABORATION

New Coordination of sidewalk and drainage improvements with MWS.

Council Districts Countywide Type Tax district GSD Category Infrastructure

\$6,000,000 FY2017 FY2018 FY2019 FY2020 FY2021 FY2022 FY2023

Proposed G.O. Bonds \$1,000,000 \$1,000,000 \$1,000,000 \$1,000,000 \$1,000,000

17PW0003 SOLID WASTE PLANNING / STUDY

New Environmental level solid waste planning report to determine best options for long-range solid waste

management and implementation.

Council Districts Countywide Type Study or plan Tax district USD Category Non-infrastructure

\$500,000 FY2017 FY2018 FY2019 FY2020 FY2021 FY2022 FY2023

Proposed G.O. Bonds \$500,000

17PW0004 OMNIBUS PROJECT FOR COSTS RELATED TO ANNEXATION IN USD

New Omnibus project for costs related to annexation in USD - infrastructure, lighting, etc.

Council Districts Countywide Type Capital program Tax district USD Category Infrastructure

\$15,000,000 FY2017 FY2018 FY2019 FY2020 FY2021 FY2022 FY2023

Proposed G.O. Bonds \$5,000,000 \$5,000,000 \$5,000,000

17PW0017 PARKING FACILITY - TO BE USED FOR FARMERS MARKET AND THE ADJACENT TENNESSEE STATE

MUSEUM

New PARKING FACILITY - TO BE USED FOR FARMERS MARKET AND THE ADJACENT TENNESSEE STATE MUSEUM.

Council Districts Countywide Type Tax district USD Category More info needed

\$20,000,000 FY2017 FY2018 FY2019 FY2020 FY2021 FY2022 FY2023

Proposed G.O. Bonds \$20,000,000

17PW0021 SIDEWALKS - J E MOSS ELEMENTARY

New SIDEWALKS - J E MOSS ELEMENTARY.

Council Districts Countywide Type Tax district GSD Category More info needed

\$150,000 FY2017 FY2018 FY2019 FY2020 FY2021 FY2022 FY2023

Proposed G.O. Bonds \$150,000

90TP001B SIGNAL SYSTEM-DAVIDSON COUNTY

In progress New traffic infrastructure.

Council Districts Countywide Type Capital asset - one time Tax district GSD Category Infrastructure

\$60,000,000 FY2017 FY2018 FY2019 FY2020 FY2021 FY2022 FY2023

Proposed G.O. Bonds \$10,000,000 \$10,000,000 \$10,000,000 \$10,000,000 \$10,000,000

97PW020 RIGHT-OF-WAY ACQUISITION

Not started Right-of-way acquisition major route plan projects and major intersections.

Council Districts Countywide Type Capital asset - one time Tax district GSD Category Infrastructure

FY2021 \$7,700,000 FY2017 FY2018 FY2020 FY2019 FY2022 FY2023 Proposed G.O. Bonds \$2,500,000 \$1,000,000 \$1,000,000 \$1,100,000 \$1,100,000 \$1,100,000 \$1,000,000

97TP003 ATIS-TRAFFIC CONTROL CENTER

In progress Construction of traffic control center.

Council Districts Countywide Type Capital asset - one time Tax district GSD Category Infrastructure

\$1,891,100 FY2017 FY2018 FY2019 FY2020 FY2021 FY2022 FY2023

Federal Funds \$1,891,100

00PW011 NEELYS BEND ROAD - EXTENSION

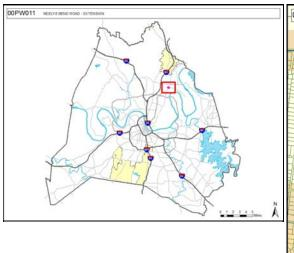
Not started New road: Neelys Bend Road extension Gallatin Pike to Douglas Street and Madison to OHB -SR45

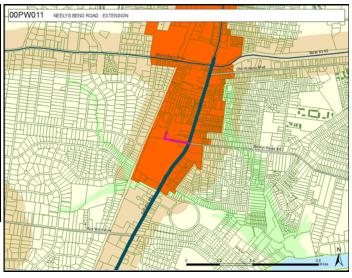
engineering-ROW-new construction and streetscape.

Council Districts 7,8 Type Capital asset - one time Tax district GSD Category Infrastructure

\$6,000,000 FY2017 FY2018 FY2019 FY2020 FY2021 FY2022 FY2023

Proposed G.O. Bonds \$6,000,000





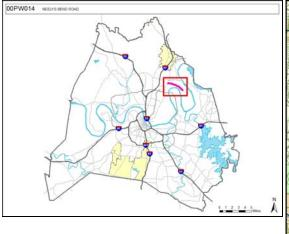
00PW014 NEELYS BEND ROAD

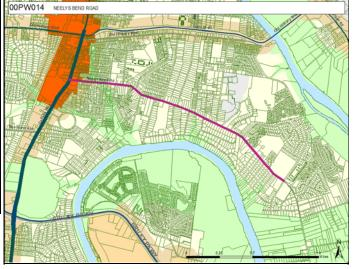
Not started Widen Neelys Bend Road to three lanes from Gallatin Pike to Cheyenne Boulevard.

Council Districts 7,9 Type Capital asset - one time Tax district GSD Category Infrastructure

 \$6,500,000
 FY2017
 FY2018
 FY2019
 FY2020
 FY2021
 FY2022
 FY2023

 Proposed G.O. Bonds
 \$500,000
 \$1,000,000
 \$3,000,000
 \$2,000,000





00PW016 BLACKMAN ROAD AT EDMONDSON PIKE INTERSECTION

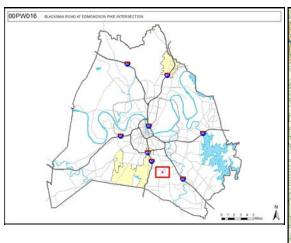
Not started Project improves intersection Blackman Road and Edmondson Pike by adding turn lanes , and improves

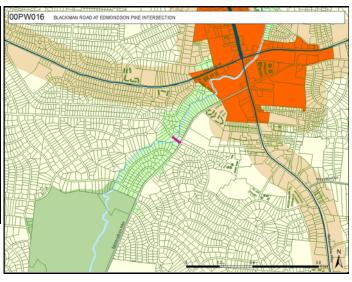
Blackman Road bridge over Seven Mile Creek and approach roadway.

Council Districts 26 Type Capital asset - one time Tax district GSD Category Infrastructure

\$7,750,000 FY2017 FY2018 FY2019 FY2020 FY2021 FY2022 FY2023

Proposed G.O. Bonds \$250,000 \$500,000 \$1,000,000 \$3,000,000 \$3,000,000





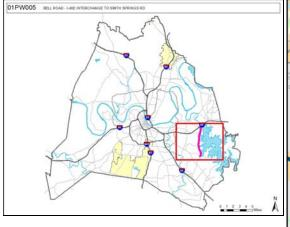
01PW005 BELL ROAD - I-40E INTERCHANGE TO SMITH SPRINGS RD

Not started Bell Road - I-40E to Smith Springs Rd - engineering, right-of-way, and reconstruction.

Council Districts 13, 14, 29 Type Capital asset - one time Tax district GSD Category Infrastructure

\$9,600,000 FY2017 FY2018 FY2019 FY2020 FY2021 FY2022 FY2023

Proposed G.O. Bonds \$600,000 \$3,000,000 \$3,000,000



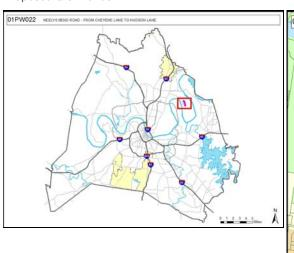


01PW022 NEELYS BEND ROAD - FROM CHEYENE LANE TO HUDSON LANE

Not started Widen to proposed three lane section.

Council Districts 9 Type Capital asset - one time Tax district GSD Category Infrastructure

\$3,180,000 FY2017 FY2018 FY2019 FY2020 FY2021 FY2022 FY2023
Proposed G.O. Bonds \$1,060,000 \$1,060,000





02PW007 JOHN HAGAR ROAD IMPROVEMENTS - NORTH SIDE

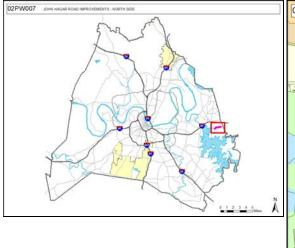
Not started Widening and improvements of John Hagar Road from New Hope Road to Earhart Road includes

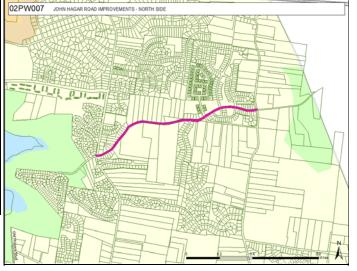
engineering, ROW and construction phases.

Council Districts 12 Type Capital asset - one time Tax district GSD Category Infrastructure

 \$1,500,000
 FY2017
 FY2018
 FY2019
 FY2020
 FY2021
 FY2022
 FY2023

 Proposed G.O. Bonds
 \$500,000
 \$500,000
 \$500,000
 \$500,000





02PW018 MUSIC VALLEY AND MCGAVOCK PIKE - COMBINED IMPROVEMENTS PHASE II

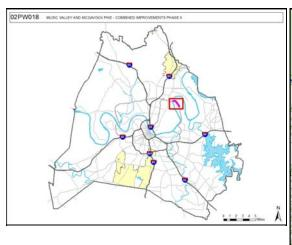
Not started Sidewalks and drainage - McGavock Pike gaps and Music Valley Drive from Music City Circle to KOA

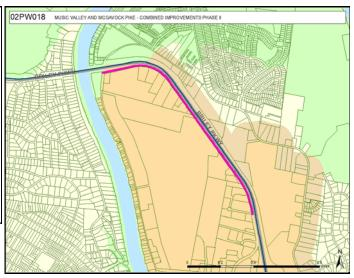
entrance - engineering, right-of-way acquisition and construction - final phase.

Council Districts 15 Type Capital asset - one time Tax district GSD Category Infrastructure

\$3,400,000 FY2017 FY2018 FY2019 FY2020 FY2021 FY2022 FY2023

Proposed G.O. Bonds \$3,400,000





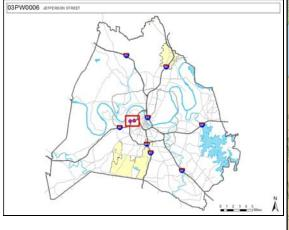
03PW0006 JEFFERSON STREET

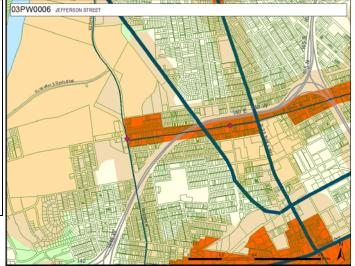
In progress Intersection improvements for 2 intersections on Jefferson Street at 21st and 28th Avenues N.

Council Districts 21 Type Capital asset - one time Tax district USD Category Infrastructure

\$1,410,000 FY2017 FY2018 FY2019 FY2020 FY2021 FY2022 FY2023

Federal Funds \$928,000 Approved G.O. Bonds \$482,000





03PW0009

ARTERIAL CCTV SURVEILLANCE & ITS COMMUNICATIONS DEPLOYMENT - PHASE 3

In progress

Install fiber optic lines & CCTV along 20 miles of Charlotte, Lebanon, Elm Hill & Donelson and, arterial

monitoring system (phase 2, 3).

Council Districts

11, 12, 13, 14, 15, 17, 19, 20, 21, 22, 23, 24, 28, 35

Type Capital program

Tax district GSD

Category Infrastructure

\$1,200,000

FY2017

FY2018

FY2019

FY2020

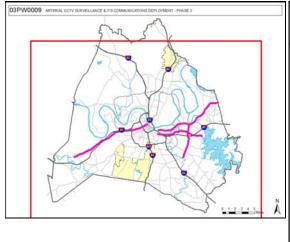
FY2021

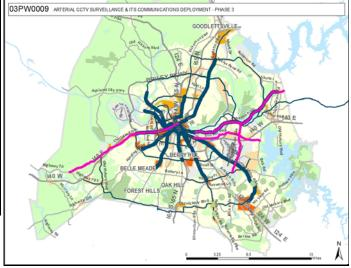
FY2022

FY2023

Federal Funds

\$1,200,000





04PW0019

CANE RIDGE ROAD - WIDEN

Not started

Widen Cane Ridge Road - phase 1 from old Franklin Road to Bell Road phase 2 Old Hickory Blvd to

Southeast Connector.

Council Districts

31, 32, 33

Type Capital asset - one time

Tax district GSD

FY2021

Category Infrastructure

FY2023

\$13,500,000

Approved G.O. Bonds

Proposed G.O. Bonds

FY2017

FY2018 \$5,500,000

\$1,000,000

\$1,000,000

FY2019

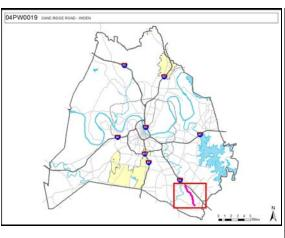
\$2,000,000

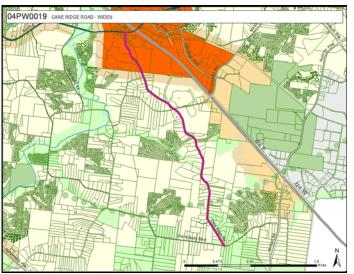
FY2020

\$2,000,000

\$2,000,000

FY2022





04PW0023 CLARKSVILLE HIGHWAY WIDENING

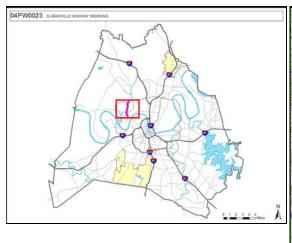
In progress Widen Clarksville Highway: Ashland City Hy to Briley Parkway.

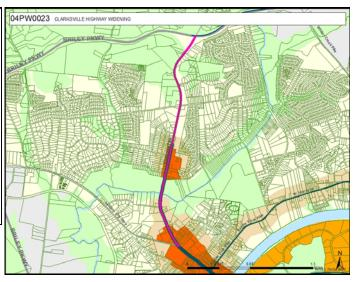
Council Districts 1, 2 Type Capital asset - one time Tax district GSD Category Infrastructure

\$12,000,000 FY2017 FY2018 FY2019 FY2020 FY2021 FY2022 FY2023

 State Funds
 \$2,000,000

 Federal Funds
 \$10,000,000





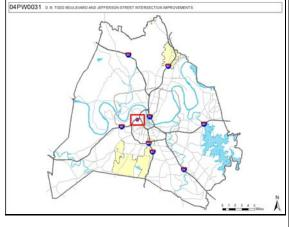
04PW0031 D. B. TODD BOULEVARD AND JEFFERSON STREET INTERSECTION IMPROVEMENTS

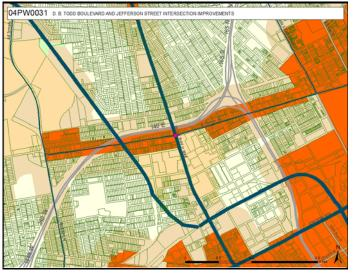
Not started D. B. Todd Blvd and Jefferson St intersection improvements.

Council Districts 21 Type Capital asset - one time Tax district GSD Category Infrastructure

\$250,000 FY2017 FY2018 FY2019 FY2020 FY2021 FY2022 FY2023

Proposed G.O. Bonds \$250,000





06PW0004 BLUE HOLE ROAD

Not started Widen and reconstruct from Bell Road-SR254 to Pettus Road.

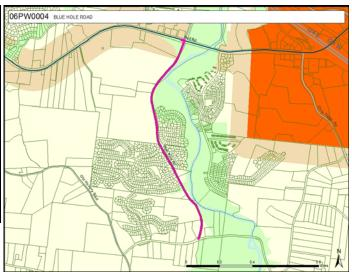
Council Districts 31, 32 Type Capital asset - one time Tax district GSD Category Infrastructure

 \$7,000,000
 FY2017
 FY2018
 FY2019
 FY2020
 FY2021
 FY2022
 FY2023

 Proposed G.O. Bonds
 \$7,000,000
 \$13,500,000

Proposed G.O. Bonds

D6PW0004 RULE HOLE ROAD



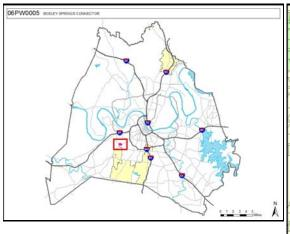
06PW0005 BOSLEY SPRINGS CONNECTOR

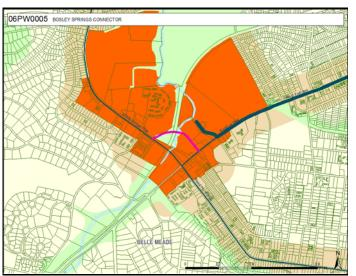
Not started From White Bridge Road to Harding Road new roadway in accordance with study.

Council Districts 24 Type Capital asset - one time Tax district GSD Category Infrastructure

 \$500,000
 FY2017
 FY2018
 FY2019
 FY2020
 FY2021
 FY2022
 FY2023

 Proposed G.O. Bonds
 \$500,000
 \$36,000,000





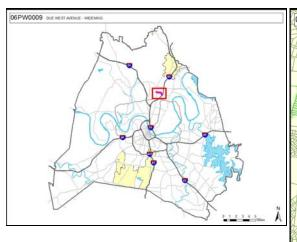
06PW0009 DUE WEST AVENUE - WIDENING

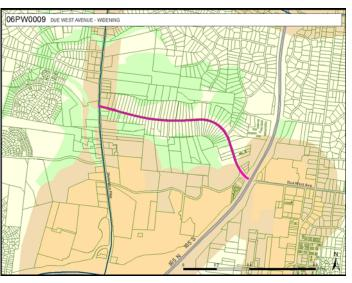
Not started Dickerson Road to I-65. Widening to 4 lanes.

Council Districts 8 Type Capital asset - one time Tax district GSD Category Infrastructure

\$7,000,000 FY2017 FY2018 FY2019 FY2020 FY2021 FY2022 FY2023

Proposed G.O. Bonds \$1,000,000 \$1,000,000 \$4,000,000





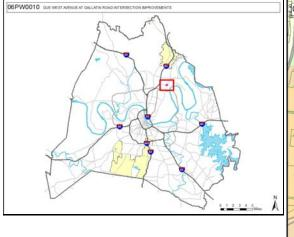
06PW0010 DUE WEST AVENUE AT GALLATIN ROAD INTERSECTION IMPROVEMENTS

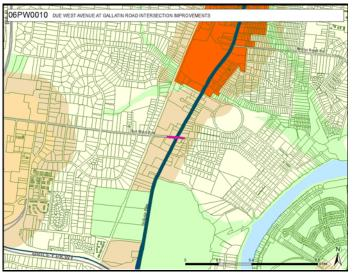
Not started Intersection work -add approach lanes and widen on both sides along Due West.

Council Districts 7, 8 Type Capital asset - one time Tax district GSD Category Infrastructure

\$1,500,000 FY2017 FY2018 FY2019 FY2020 FY2021 FY2022 FY2023

Proposed G.O. Bonds \$1,500,000





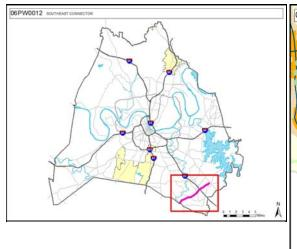
06PW0012 SOUTHEAST CONNECTOR

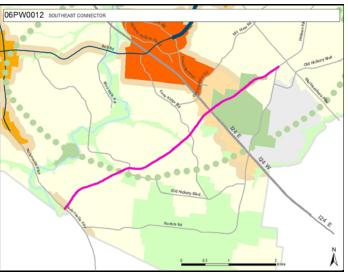
Not started New roadway - phase 1 from Concord Road at Nolensville Road to I-24E phase 2 from I-24 to Old Hickory

Council Districts 4, 31, 32, 33 Type Capital asset - one time Tax district GSD Category Infrastructure

\$10,500,000 FY2017 FY2018 FY2019 FY2022 FY2020 FY2021 FY2023 \$500,000 \$10,000,000 \$30,400,000

Proposed G.O. Bonds





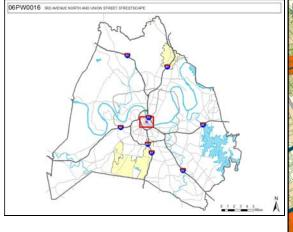
06PW0016 3RD AVENUE NORTH AND UNION STREET STREETSCAPE

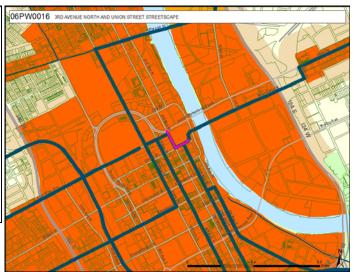
In progress Streetscape, signals and signs.

Council Districts 19 Type Capital asset - one time Tax district GSD Category Infrastructure

\$5,457,700 FY2017 FY2018 FY2019 FY2020 FY2021 FY2022 FY2023

Federal Funds \$4,366,200 Proposed G.O. Bonds \$1,091,500





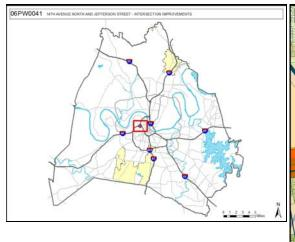
06PW0041 14TH AVENUE NORTH AND JEFFERSON STREET - INTERSECTION IMPROVEMENTS

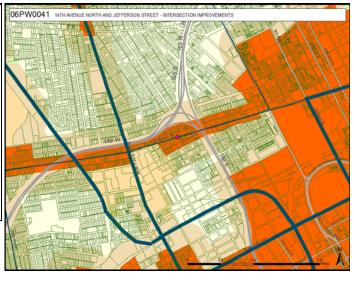
Not started Intersection improvements - 14th Ave at Jefferson Street.

Council Districts 19 Type Capital asset - one time Tax district GSD Category Infrastructure

\$250,000 FY2017 FY2018 FY2019 FY2020 FY2021 FY2022 FY2023

Proposed G.O. Bonds \$250,000





10TH AVENUE NORTH AND JEFFERSON STREET - INTERSECTION IMPROVEMENTS

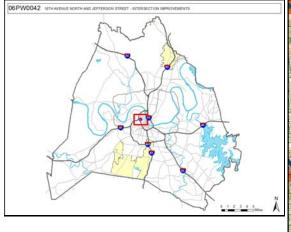
Not started Intersection improvements - 10th Ave North and Jefferson Street.

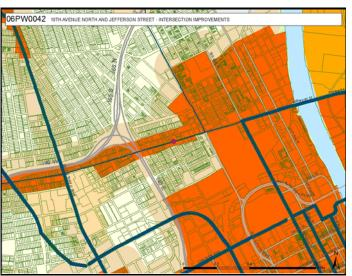
Council Districts 19 Type Capital asset - one time Tax district GSD Category Infrastructure

\$350,000 FY2017 FY2018 FY2019 FY2020 FY2021 FY2022 FY2023

Proposed G.O. Bonds \$350,000

06PW0042





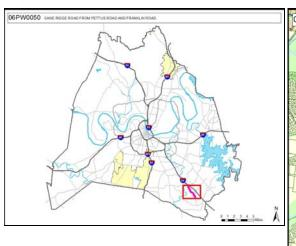
06PW0050 CANE RIDGE ROAD FROM PETTUS ROAD AND FRANKLIN ROAD.

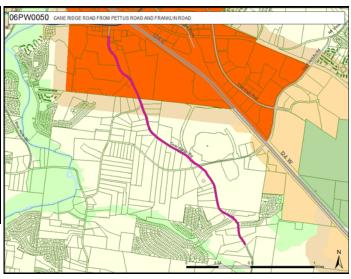
Not started New project initiated by a council member.

Council Districts 31, 32, 33 Type Capital asset - one time Tax district GSD Category Infrastructure

 \$8,500,000
 FY2017
 FY2018
 FY2019
 FY2020
 FY2021
 FY2022
 FY2023

 Proposed G.O. Bonds
 \$500,000
 \$4,000,000
 \$4,000,000
 \$21,000,000





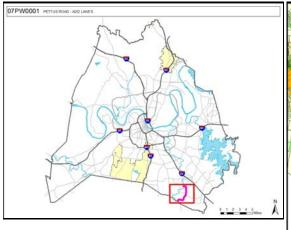
07PW0001 PETTUS ROAD - ADD LANES

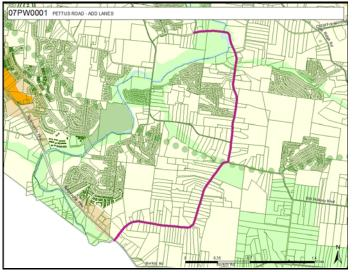
Not started Widen and reconstruct from SR 11-Nolensville Rd. to Blue Hole Road.

Council Districts 31, 32 Type Capital asset - one time Tax district GSD Category Infrastructure

 \$15,000,000
 FY2017
 FY2018
 FY2019
 FY2020
 FY2021
 FY2022
 FY2023

 Proposed G.O. Bonds
 \$500,000
 \$2,000,000
 \$10,500,000
 \$10,500,000





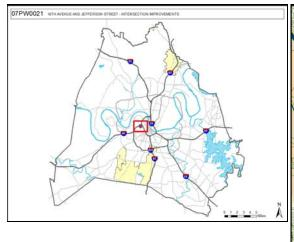
07PW0021 16TH AVENUE AND JEFFERSON STREET - INTERSECTION IMPROVEMENTS

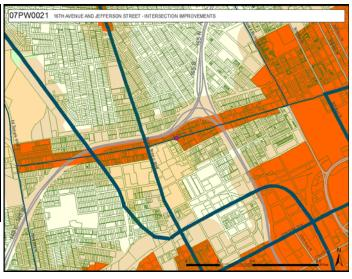
Not started Intersection improvements - 16th Avenue and Jefferson Street.

Council Districts 19 Type Capital asset - one time Tax district GSD Category Infrastructure

\$250,000 FY2017 FY2018 FY2019 FY2020 FY2021 FY2022 FY2023

Proposed G.O. Bonds \$250,000





07PW0022 ROSA PARKS BLVD - FROM JEFFERESON STREET TO I-65: INTERSECTION, MEDIAN, SIDEWALKS

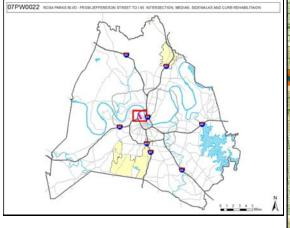
AND CURB REHABILITAION

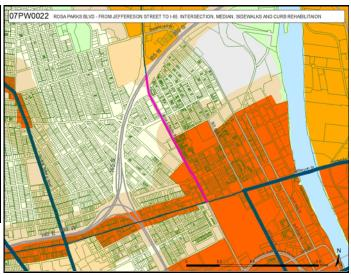
Not started Rosa Parks Blvd - from Jefferson Street to I-65: intersection, median, sidewalks and curb rehabilitation.

Council Districts 19 Type Capital asset - one time Tax district GSD Category Infrastructure

\$750,000 FY2017 FY2018 FY2019 FY2020 FY2021 FY2022 FY2023

Proposed G.O. Bonds \$750,000





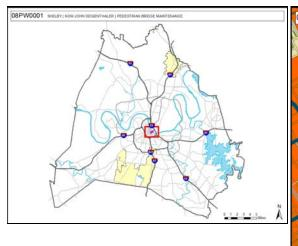
08PW0001 SHELBY (NOW JOHN SEIGENTHALER) PEDESTRIAN BRIDGE MAINTENANCE

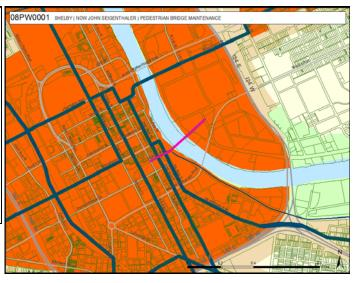
Not started Pier maintenance and protection.

Council Districts 6, 19 Type Asset protection Tax district USD Category Infrastructure

\$6,500,000 FY2017 FY2018 FY2019 FY2020 FY2021 FY2022 FY2023

Proposed G.O. Bonds \$6,500,000





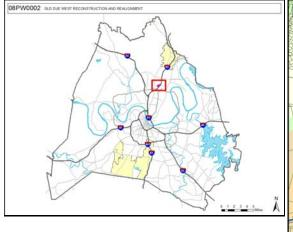
08PW0002 OLD DUE WEST RECONSTRUCTION AND REALIGNMENT

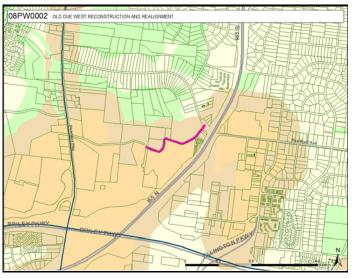
Not started From Due West Avenue to Skyline entrance.

Council Districts 8 Type Capital asset - one time Tax district USD Category Infrastructure

\$1,620,000 FY2017 FY2018 FY2019 FY2020 FY2021 FY2022 FY2023

Proposed G.O. Bonds \$1,620,000





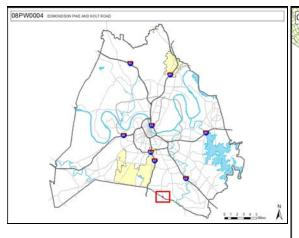
08PW0004 EDMONDSON PIKE AND HOLT ROAD

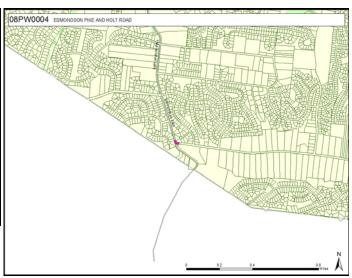
Not started Construct southbound left turn lane on Edmondson and westbound right turn lane on Holt Road.

Council Districts 4 Type Capital asset - one time Tax district GSD Category Infrastructure

\$2,520,000 FY2017 FY2018 FY2019 FY2020 FY2021 FY2022 FY2023

Proposed G.O. Bonds \$2,520,000





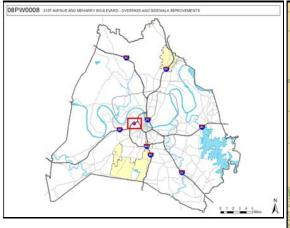
08PW0008 21ST AVENUE AND MEHARRY BOULEVARD - OVERPASS AND SIDEWALK IMPROVEMENTS

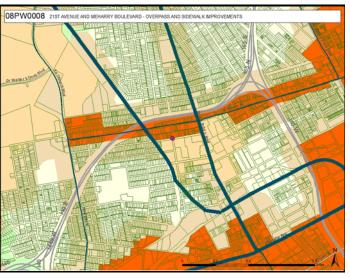
Not started Overpass and sidewalk improvements - 21st Ave at Meharry Blvd.

Council Districts 21 Type Capital asset - one time Tax district GSD Category Infrastructure

\$1,050,000 FY2017 FY2018 FY2019 FY2020 FY2021 FY2022 FY2023

Proposed G.O. Bonds \$50,000 \$1,000,000





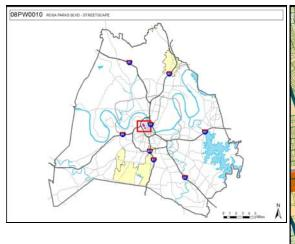
08PW0010 ROSA PARKS BLVD - STREETSCAPE

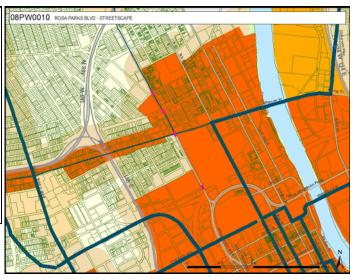
Not started Rosa Parks Blvd - streetscape.

Council Districts 19 Type Tax district GSD Category Infrastructure

\$12,000,000 FY2017 FY2018 FY2019 FY2020 FY2021 FY2022 FY2023

Proposed G.O. Bonds \$12,000,000





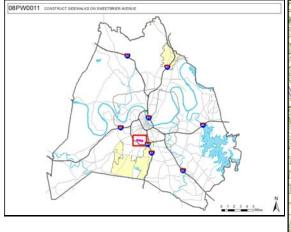
08PW0011 CONSTRUCT SIDEWALKS ON SWEETBRIER AVENUE

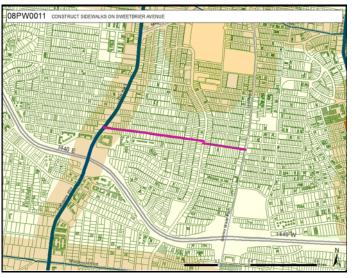
Not started Construct sidewalks on Sweetbrier Avenue.

Council Districts 17, 18 Type Capital asset - one time Tax district GSD Category Infrastructure

\$400,000 FY2017 FY2018 FY2019 FY2020 FY2021 FY2022 FY2023

Proposed G.O. Bonds \$400,000





08PW0015 SIDEWALK - ANDERSON ROAD - CONSTRUCT SIDEWALK ON ANDERSON ROAD

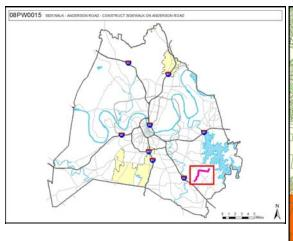
Not started Construct sidewalk on Anderson Road from Lakeshore Christian Church to the cul-de-sac. (Country Way

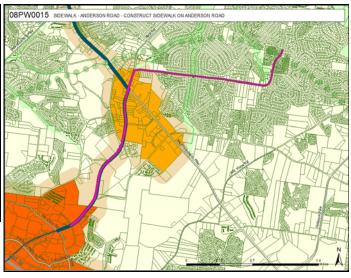
Road).

Council Districts 29, 32, 33 Type Capital asset - one time Tax district GSD Category Infrastructure

\$1,400,000 FY2017 FY2018 FY2019 FY2020 FY2021 FY2022 FY2023

Proposed G.O. Bonds \$1,400,000





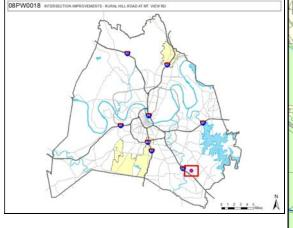
08PW0018 INTERSECTION IMPROVEMENTS - RURAL HILL ROAD AT MT. VIEW RD

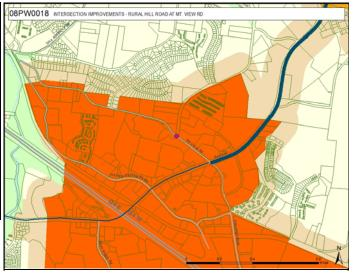
Not started Intersection improvements - Rural Hill Road at Mt. View road.

Council Districts 28 Type Capital asset - one time Tax district GSD Category Infrastructure

\$500,000 FY2017 FY2018 FY2019 FY2020 FY2021 FY2022 FY2023

Proposed G.O. Bonds \$500,000





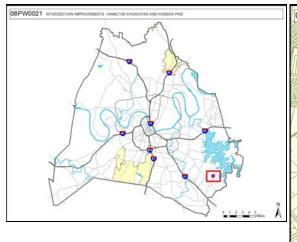
08PW0021 INTERSECTION IMPROVEMENTS - HAMILTON CHURCH RD AND HOBSON PIKE

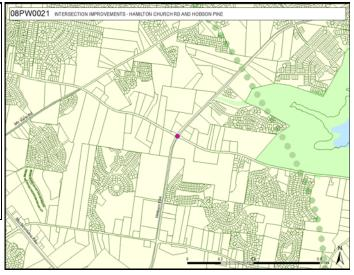
Not started Intersection improvements - Hamilton Church Rd and Hobson Pk.

Council Districts 33 Type Capital asset - one time Tax district GSD Category Infrastructure

\$500,000 FY2017 FY2018 FY2019 FY2020 FY2021 FY2022 FY2023

Proposed G.O. Bonds \$500,000





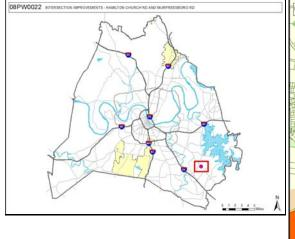
08PW0022 INTERSECTION IMPROVEMENTS - HAMILTON CHURCH RD AND MURFREESBORO RD

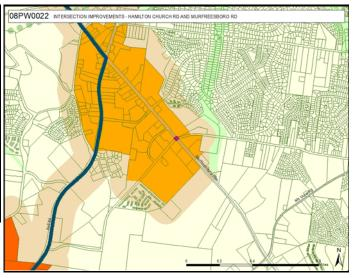
Not started Intersection improvements - Hamilton Church Rd and Murfreesboro Rd.

Council Districts 32 Type Capital asset - one time Tax district GSD Category Infrastructure

\$750,000 FY2017 FY2018 FY2019 FY2020 FY2021 FY2022 FY2023

Proposed G.O. Bonds \$750,000





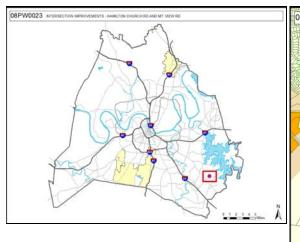
08PW0023 INTERSECTION IMPROVEMENTS - HAMILTON CHURCH RD AND MT. VIEW RD

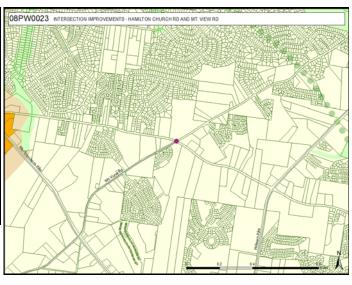
Not started Intersection improvements - Hamilton Church Rd and Mt. View Rd. And pave 4-way stop.

Council Districts 33 Type Capital asset - one time Tax district GSD Category Infrastructure

\$250,000 FY2017 FY2018 FY2019 FY2020 FY2021 FY2022 FY2023

Proposed G.O. Bonds \$250,000





SIDEWALKS - ELYSIAN FIELDS ROAD AND TROUSDALE DRIVE

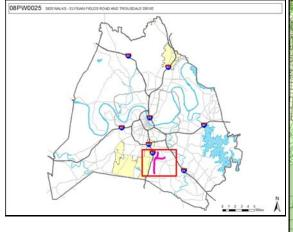
Not started Construct sidewalks on Elysian Fields Road and Trousdale Drive.

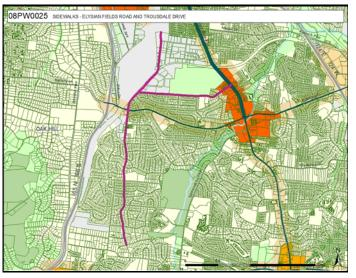
Council Districts 16, 26 Type Capital asset - one time Tax district GSD Category Infrastructure

\$4,000,000 FY2017 FY2018 FY2019 FY2020 FY2021 FY2022 FY2023

Proposed G.O. Bonds \$4,000,000

08PW0025





08PW0027 SIDEWALKS AND ROAD CONSTRUCTION ON HARDING PLACE BETWEEN I-65 SOUTH AND I-24

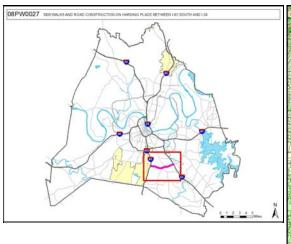
In progress Sidewalks and road construction on Harding Place between I-65 south and I-24 includes engineering, ROW,

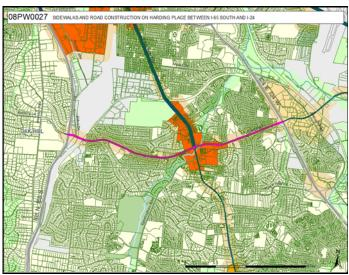
and construction.

Council Districts 16, 26, 30 Type Capital asset - one time Tax district GSD Category Infrastructure

\$6,800,000 FY2017 FY2018 FY2019 FY2020 FY2021 FY2022 FY2023

Proposed G.O. Bonds \$4,000,000 Federal Funds \$2,800,000





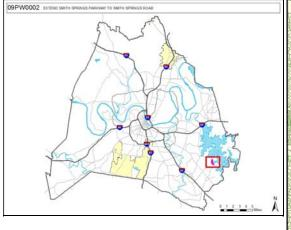
09PW0002 EXTEND SMITH SPRINGS PARKWAY TO SMITH SPRINGS ROAD

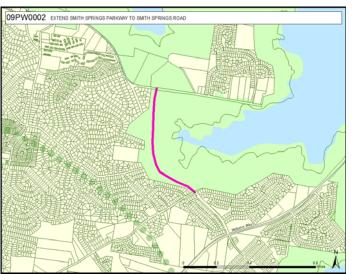
Not started Extend Smith Springs Parkway to Smith Springs Road.

Council Districts 33 Type Capital asset - one time Tax district GSD Category Infrastructure

\$5,500,000 FY2017 FY2018 FY2019 FY2020 FY2021 FY2022 FY2023

Proposed G.O. Bonds \$1,500,000 \$1,500,000 \$2,500,000





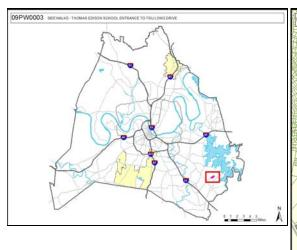
09PW0003 SIDEWALKS - THOMAS EDISON SCHOOL ENTRANCE TO TRU LONG DRIVE

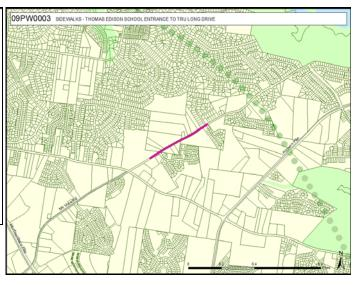
Not started Construct sidewalks on the same side of Thomas Edison School entrance to Tru Long Drive.

Council Districts 33 Type Capital asset - one time Tax district GSD Category Infrastructure

\$800,000 FY2017 FY2018 FY2019 FY2020 FY2021 FY2022 FY2023

Proposed G.O. Bonds \$800,000





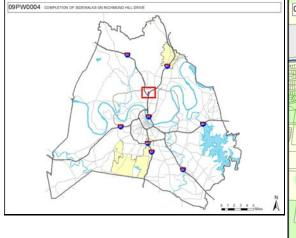
09PW0004 COMPLETION OF SIDEWALKS ON RICHMOND HILL DRIVE

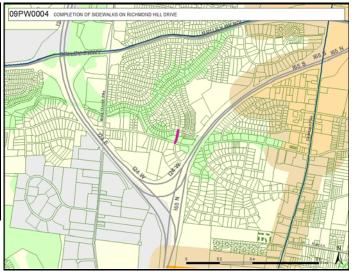
Not started Completion of sidewalks on Richmond Hill Drive.

Council Districts 2, 3 Type Capital asset - one time Tax district GSD Category Infrastructure

\$323,400 FY2017 FY2018 FY2019 FY2020 FY2021 FY2022 FY2023

Proposed G.O. Bonds \$323,400





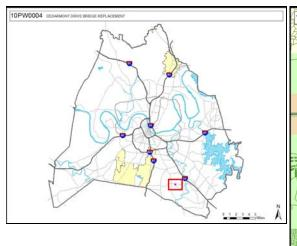
10PW0004 CEDARMONT DRIVE BRIDGE REPLACEMENT

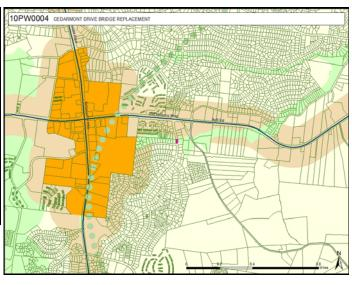
Not started Bridge replacement and stormdrainage improvements.

Council Districts 27, 31 Type Asset protection Tax district GSD Category Infrastructure

\$1,600,000 FY2017 FY2018 FY2019 FY2020 FY2021 FY2022 FY2023

Proposed G.O. Bonds \$1,600,000





10PW0009 LEBANON ROAD - SR-24 - SIDEWALKS AND STREETSCAPE.

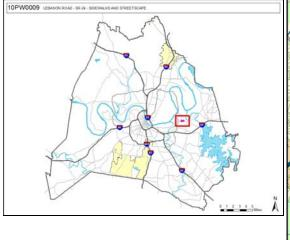
Not started Lebanon Road - SR-24 - sidewalks and streetscape. McGavock Pk to Old Lebanon Pk. Engineering, ROW,

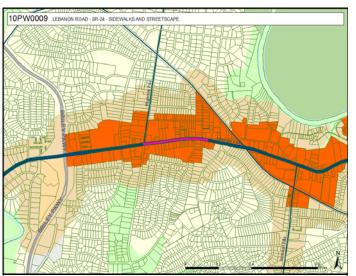
and construction.

Council Districts 15 Type Capital asset - one time Tax district GSD Category Infrastructure

\$3,800,000 FY2017 FY2018 FY2019 FY2020 FY2021 FY2022 FY2023

Proposed G.O. Bonds \$760,000 Federal Funds \$3,040,000





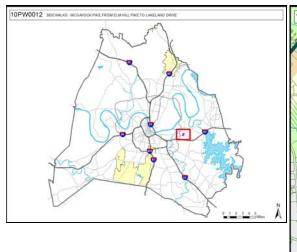
10PW0012 SIDEWALKS - MCGAVOCK PIKE FROM ELM HILL PIKE TO LAKELAND DRIVE

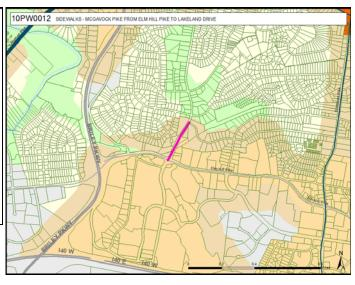
Not started Construct sidewalks - McGavock Pike from Elm Hill Pike to Lakeland Drive.

Council Districts 15 Type Capital asset - one time Tax district GSD Category Infrastructure

\$300,000 FY2017 FY2018 FY2019 FY2020 FY2021 FY2022 FY2023

Proposed G.O. Bonds \$300,000





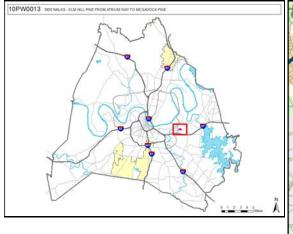
10PW0013 SIDEWALKS - ELM HILL PIKE FROM ATRIUM WAY TO MCGAVOCK PIKE

Not started Construct sidewalks - Elm Hill Pike from Atrium Way to McGavock Pike.

Council Districts 15 Type Capital asset - one time Tax district GSD Category Infrastructure

\$850,000 FY2017 FY2018 FY2019 FY2020 FY2021 FY2022 FY2023

Proposed G.O. Bonds \$850,000





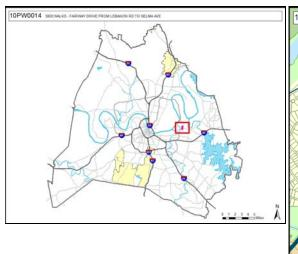
10PW0014 SIDEWALKS - FAIRWAY DRIVE FROM LEBANON RD TO SELMA AVE

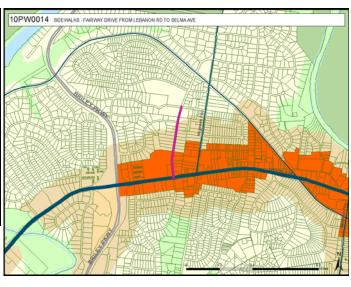
Not started Construct sidewalks - Fairway Drive from Lebanon Rd to Selma Ave.

Council Districts 15 Type Capital asset - one time Tax district GSD Category Infrastructure

\$0 FY2017 FY2018 FY2019 FY2020 FY2021 FY2022 FY2023

Proposed G.O. Bonds





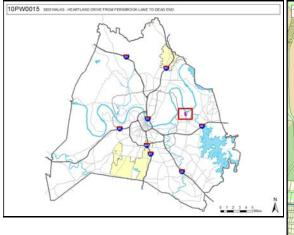
10PW0015 SIDEWALKS - HEARTLAND DRIVE FROM FERNBROOK LANE TO DEAD END

Not started Construct sidewalks - Heartland Drive from Fernbrook Lane to dead end.

Council Districts 15 Type Capital asset - one time Tax district GSD Category Infrastructure

\$700,000 FY2017 FY2018 FY2019 FY2020 FY2021 FY2022 FY2023

Proposed G.O. Bonds \$450,000 \$250,000





10PW0021 MCGAVOCK PIKE AND LINCOYA DRIVE - INTERSECTION AND TURN LANE IMPROVEMENTS.

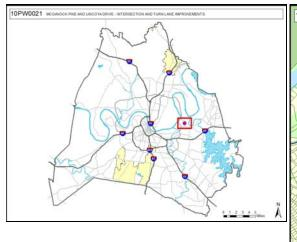
Not started McGavock Pike and Lincoya Drive - intersection and turn lane improvements.

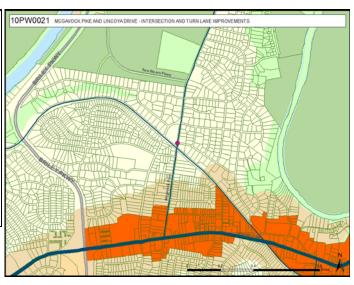
Council Districts 15 Type Capital asset - one time Tax district GSD Category Infrastructure

\$900,000 FY2017 FY2018 FY2019 FY2020 FY2021 FY2022 FY2023

Proposed G.O. Bonds \$900,000

10PW0027





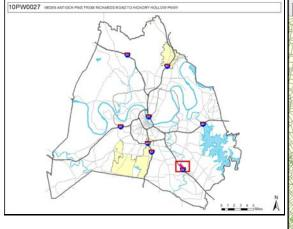
WIDEN ANTIOCH PIKE FROM RICHARDS ROAD TO HICKORY HOLLOW PKWY

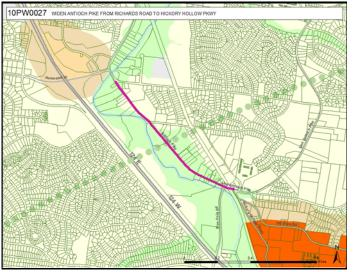
Not started Widen Antioch Pike from Richards Road to Hickory Hollow Pkwy.

Council Districts 28, 32 Type Capital asset - one time Tax district GSD Category Infrastructure

\$18,500,000 FY2017 FY2018 FY2019 FY2020 FY2021 FY2022 FY2023

Proposed G.O. Bonds \$12,900,000 \$5,600,000





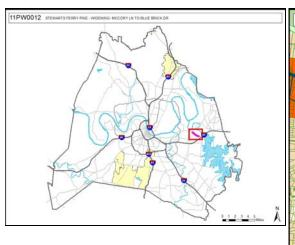
11PW0012 STEWARTS FERRY PIKE - WIDENING- MCCORY LN TO BLUE BRICK DR

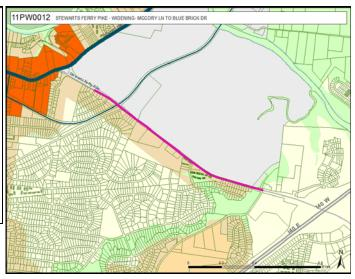
Not started Stewarts Ferry Pike - widening.

Council Districts 14, 15 Type Capital asset - one time Tax district GSD Category Infrastructure

\$7,000,000 FY2017 FY2018 FY2019 FY2020 FY2021 FY2022 FY2023

Proposed G.O. Bonds \$700,000 \$1,260,000 \$2,520,000 \$2,520,000





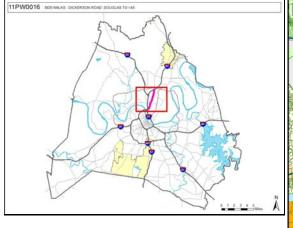
11PW0016 SIDEWALKS - DICKERSON ROAD: DOUGLAS TO I-65

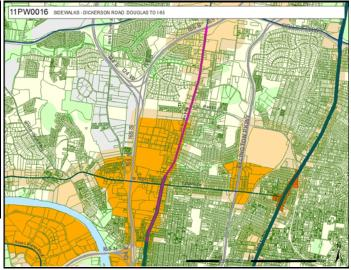
Not started Sidewalks - Dickerson Road: Douglas to I-65. Engineering and construction.

Council Districts 2, 3, 5, 8 Type Capital asset - one time Tax district GSD Category Infrastructure

\$11,900,000 FY2017 FY2018 FY2019 FY2020 FY2021 FY2022 FY2023

Proposed G.O. Bonds \$1,200,000 \$1,000,000 \$3,200,000 \$3,200,000 \$3,300,000





12PW0013 MCCRORY LANE WIDENING

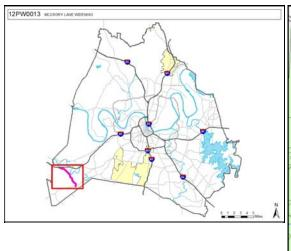
Not started Widen McCrory Lane to 4-lane divided highway from I-40 interchange to approximately 6,610 ft. south of

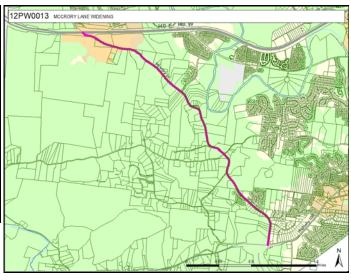
I-40 EB ramps. From SE-100 to I-40.

Council Districts 35 Type Capital asset - one time Tax district GSD Category Infrastructure

\$3,000,000 FY2017 FY2018 FY2019 FY2020 FY2021 FY2022 FY2023

Proposed G.O. Bonds \$3,000,000





12PW0014 I-40 / MCCRORY LANE INTERCHANGE - PHASE 1

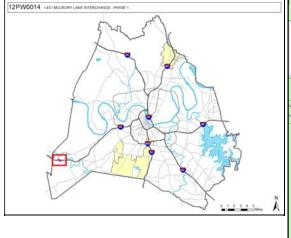
Not started

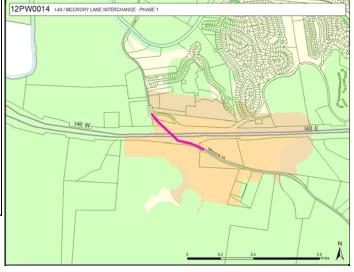
Improve I-40 EB exit & entrance ramps; reconfigure intersection; improve geometry & clearance under I-40 bridge. Relocate I-40 WB ramp to tie to McCrory; improve capacity & geometry. Signalize both ramp terminals; widen McCrory under center span of bridge.

Council Districts 35 Type Capital asset - one time Tax district GSD Category Infrastructure

\$8,200,000 FY2017 FY2018 FY2019 FY2020 FY2021 FY2022 FY2023

Proposed G.O. Bonds \$4,200,000 Federal Funds \$4,000,000





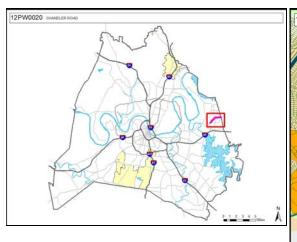
12PW0020 CHANDLER ROAD

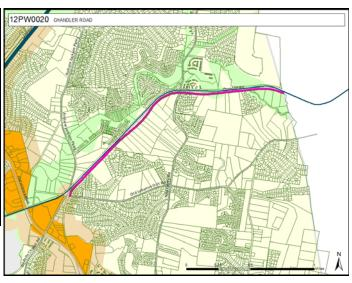
Not started Widen from 2 to 4 lanes: from OHB to Wilson County line.

Council Districts 11, 12 Type Capital asset - one time Tax district GSD Category Infrastructure

\$8,900,000 FY2017 FY2018 FY2019 FY2020 FY2021 FY2022 FY2023

Proposed G.O. Bonds \$8,900,000





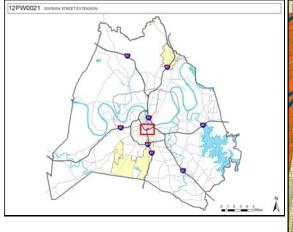
12PW0021 DIVISION STREET EXTENSION

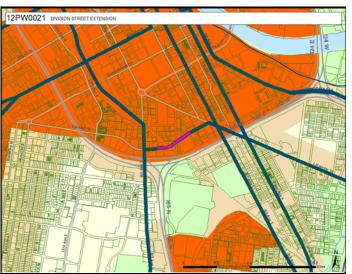
In progress From 8th Avenue South to Ash Street. Includes bridge over CSX. Engineering, right-of-way, and construction.

Council Districts 19 Type Capital asset - one time Tax district USD Category Infrastructure

\$25,000,000 FY2017 FY2018 FY2019 FY2020 FY2021 FY2022 FY2023

Approved G.O. Bonds \$25,000,000





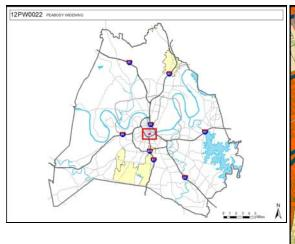
12PW0022 PEABODY WIDENING

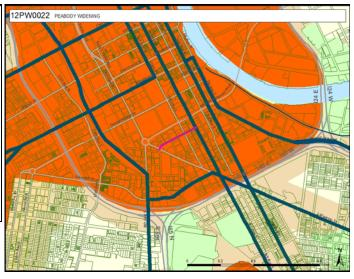
Not started From 4th to 8th Avenues S. Engineering, ROW, construction.

Council Districts 19 Type Capital asset - one time Tax district USD Category Infrastructure

\$2,500,000 FY2017 FY2018 FY2019 FY2020 FY2021 FY2022 FY2023

Proposed G.O. Bonds \$2,500,000





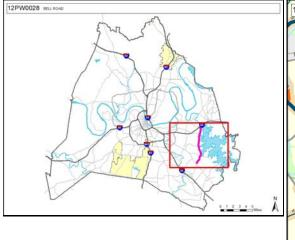
12PW0028 BELL ROAD

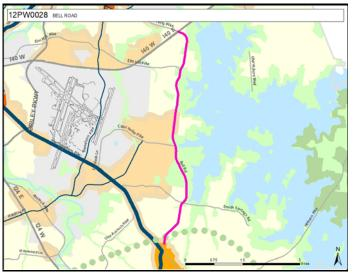
Not started Widen existing 2-lane roadway to provide a center turn lane. From Anderson Road to I40E.

Council Districts 13, 14, 29 Type Capital asset - one time Tax district GSD Category Infrastructure

\$8,000,000 FY2017 FY2018 FY2019 FY2020 FY2021 FY2022 FY2023

Proposed G.O. Bonds \$8,000,000





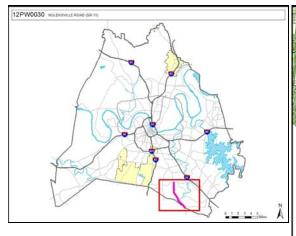
12PW0030 NOLENSVILLE ROAD (SR-11)

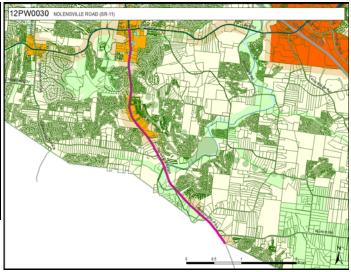
Not started Widen from 2 to 5 lanes, OHB (SR254) to Williamson County line.

Council Districts 4, 27, 31 Type Capital asset - one time Tax district GSD Category Infrastructure

\$34,200,000 FY2017 FY2018 FY2019 FY2020 FY2021 FY2022 FY2023

Federal Funds \$27,400,000 State Funds \$6,800,000





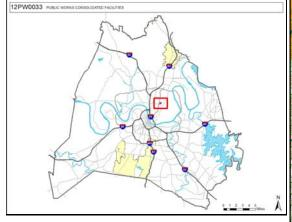
12PW0033 PUBLIC WORKS CONSOLIDATED FACILITIES

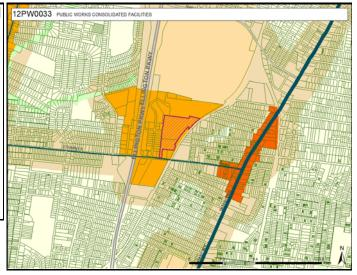
Not started Relocation of Metro Public Works 5th Street campus.

Council Districts 5 Type Capital asset - one time Tax district GSD Category Infrastructure

\$10,500,000 FY2017 FY2018 FY2019 FY2020 FY2021 FY2022 FY2023

Proposed G.O. Bonds \$10,500,000





12PW0036 37TH AVENUE NORTH CONNECTOR

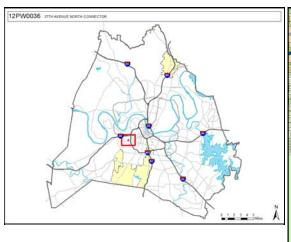
Not started 37th Avenue North connector - design and construct railroad underpass for pedestrian, bike and vehicle

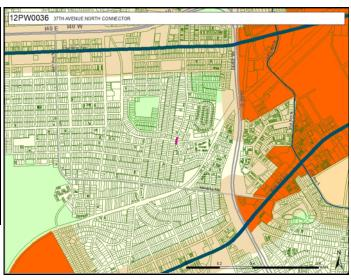
movement.

Council Districts 24 Type Capital asset - one time Tax district GSD Category Infrastructure

\$800,000 FY2017 FY2018 FY2019 FY2020 FY2021 FY2022 FY2023

Proposed G.O. Bonds \$250,000 \$550,000





13PW0003 EWING LN IMPROVEMENTS

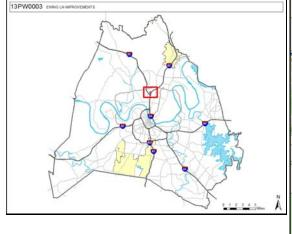
Not started Widen and add turn lanes Ewing Lane @ Richmond Hills Dr: new project initiated by councilmember 2012.

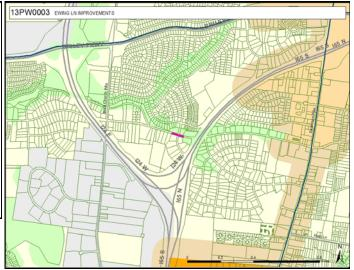
Engineering, design, ROW, construction.

Council Districts 2 Type Capital asset - one time Tax district GSD Category Infrastructure

\$500,000 FY2017 FY2018 FY2019 FY2020 FY2021 FY2022 FY2023

Proposed G.O. Bonds \$500,000





13PW0005 STEWARTS FERRY FROM LEBANON PIKE TO MCCRORY CREEK ROAD IMPROVEMENTS

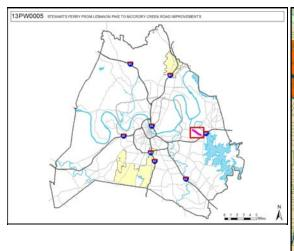
Not started New sidewalk (west side) including pedestrian bridge over McCrory Creek, traffic signal enhancements, and

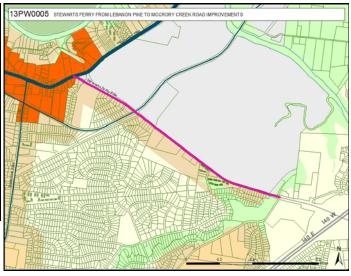
street lighting. Requested by Art Institute and councilmember. Engineering, design, and construction.

Council Districts Type Capital asset - one time Tax district GSD Category Infrastructure

\$3,600,000 FY2017 FY2018 FY2019 FY2021 FY2023 FY2020 FY2022

Proposed G.O. Bonds \$360,000 \$1,080,000 \$1,080,000 \$1,080,000





13PW0006 RIVER PLANTATION ROUNDABOUT

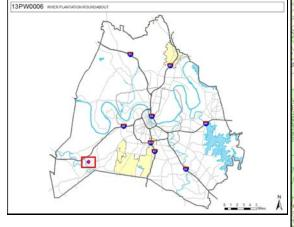
Not started From intersection of Sawyer Brown Rd to Todd Pries Dr. Eng, construction. New project initiated by

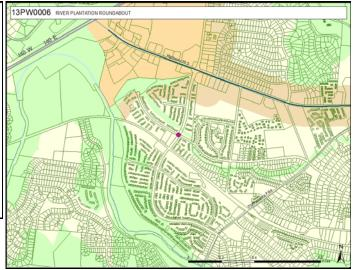
councilmember 2012.

Council Districts 22 Type Capital asset - one time Tax district GSD Category Infrastructure

\$250,000 FY2017 FY2018 FY2019 FY2020 FY2021 FY2022 FY2023

Proposed G.O. Bonds \$250,000





13PW0008 ANTIOCH PIKE IMPROVEMENTS - SE DAVIDSON CO PROJECT

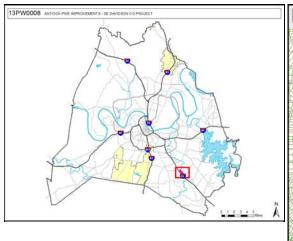
Not started Widen from Haywood Lane to Blue Hole Road. Project includes signal upgrades, sidewalks and ROW

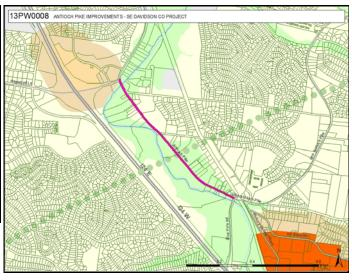
acquisition. ROW, eng, design, construction. New project initiated by councilmember 2012.

Council Districts 28, 32 Type Capital asset - one time Tax district GSD Category Infrastructure

\$7,000,000 FY2017 FY2018 FY2019 FY2020 FY2021 FY2022 FY2023

Proposed G.O. Bonds \$7,000,000





13PW0009 OLD HICKORY BLVD FROM BURKETT ROAD TO PETTUS IMPROVEMENTS - SE DAVIDSON CO

PROJECT

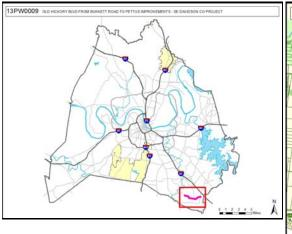
Not started Widening and reconstruction; includes new sidewalk, signals, ROW acquisition. Design, eng, ROW,

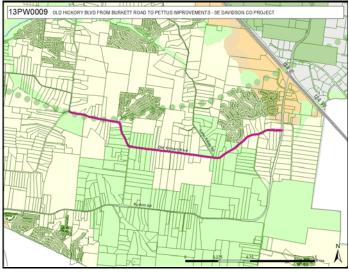
construction. New project initiated by councilmember 2012.

Council Districts 31, 33 Type Capital asset - one time Tax district GSD Category Infrastructure

\$14,000,000 FY2017 FY2018 FY2019 FY2020 FY2021 FY2022 FY2023

Proposed G.O. Bonds \$1,400,000 \$1,400,000 \$9,800,000





13PW0010 PETTUS ROAD - OLD HICKORY BLVD TO NOLENSVILLE PK IMPROVEMENTS

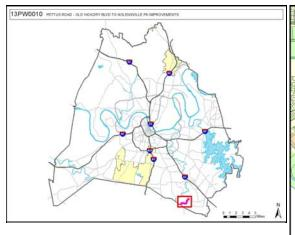
Not started Reconstruction including sidewalks, resurfacing and signals. Design and construction. New project initiated

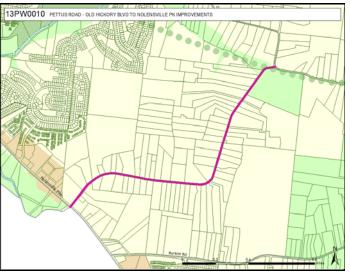
by councilmember 2012.

Council Districts 31 Type Capital asset - one time Tax district GSD Category Infrastructure

\$6,990,000 FY2017 FY2018 FY2019 FY2020 FY2021 FY2022 FY2023

Proposed G.O. Bonds \$690,000 \$1,500,000 \$4,800,000





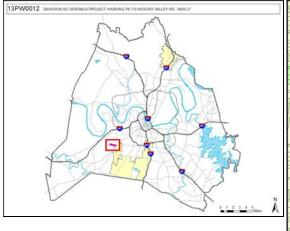
13PW0012 DAVIDSON RD SIDEWALK PROJECT: HARDING PK TO HICKORY VALLEY RD - 4600 LF

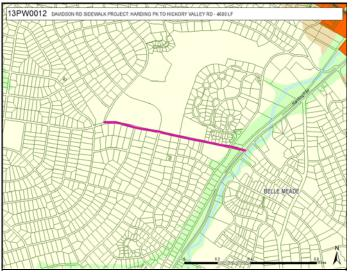
Not started Sidewalk construction, easement. Includes stormwater infrastructure to replace existing ditch drainage.

Council Districts 23 Type Capital asset - one time Tax district GSD Category Infrastructure

\$1,800,000 FY2017 FY2018 FY2019 FY2020 FY2021 FY2022 FY2023

Proposed G.O. Bonds \$1,800,000





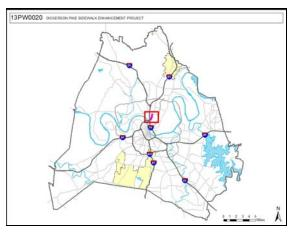
13PW0020 DICKERSON PIKE SIDEWALK ENHANCEMENT PROJECT

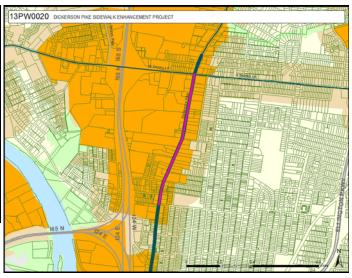
In progress Douglas Avenue to East Trinity Lane. East side. Curb, gutter and sidewalk improvements.

Council Districts 5 Type Capital program Tax district GSD Category Infrastructure

\$6,000,000 FY2017 FY2018 FY2019 FY2020 FY2021 FY2022 FY2023

Proposed G.O. Bonds \$1,000,000 Federal Funds \$5,000,000





13PW0022 BUTLER RD SIDEWALK - BLUEWATER DR TO SMITH SPRINGS DR

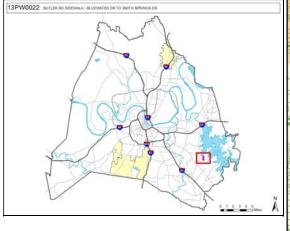
Not started Bluewater Dr to Smith Springs Dr (1500 lf). Includes stormwater infrastructure, design, and ROW. New

project initiated by councilmember 2012.

Council Districts 29 Type Capital asset - one time Tax district GSD Category Infrastructure

\$600,000 FY2017 FY2018 FY2019 FY2020 FY2021 FY2022 FY2023

Proposed G.O. Bonds \$600,000





13PW0028 SIDEWALKS - DESIGN, SURVEY AND RIGHT-OF-WAY MURFREESBORO PIKE -SR1 FROM RANSOM

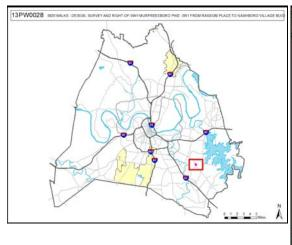
PLACE TO NASHBORO VILLAGE BLVD

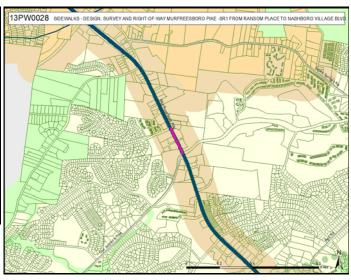
Not started Sidewalks - design, survey and right-of-way SR-1 from Ransom Place to Nashboro Village Blvd.

Council Districts 28, 29 Type Capital asset - one time Tax district GSD Category Infrastructure

\$400,000 FY2017 FY2018 FY2019 FY2020 FY2021 FY2022 FY2023

Proposed G.O. Bonds \$400,000





13PW0029 ANDERSON ROAD SW - FROM SMITH SPRINGS RD TO HARBOUR TOWN

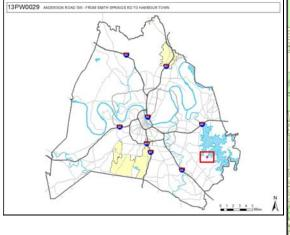
Not started Anderson Road SW - from Smith Springs Rd to Harbour Town: construct sidewalks - multi use trail, right-of-

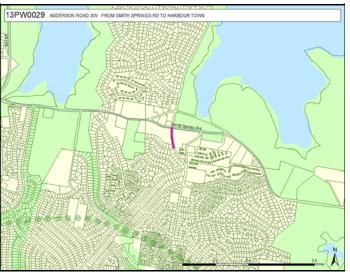
way and stormwater drainage.

Council Districts 29 Type Capital asset - one time Tax district GSD Category Infrastructure

\$1,500,000 FY2017 FY2018 FY2019 FY2020 FY2021 FY2022 FY2023

Proposed G.O. Bonds \$1,500,000





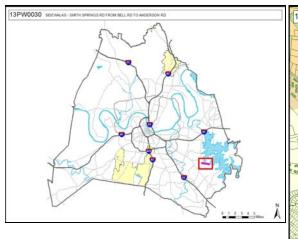
13PW0030 SIDEWALKS - SMITH SPRINGS RD FROM BELL RD TO ANDERSON RD

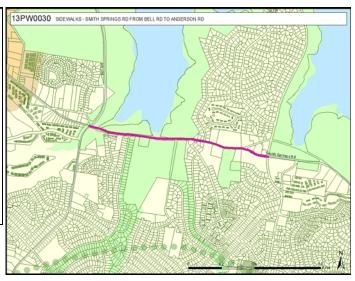
Not started Sidewalks - Smith Springs Rd from Bell Rd to Anderson Rd.

Council Districts 29 Type Capital asset - one time Tax district GSD Category Infrastructure

\$7,500,000 FY2017 FY2018 FY2019 FY2020 FY2021 FY2022 FY2023

Proposed G.O. Bonds \$750,000 \$6,750,000





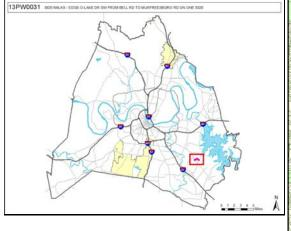
13PW0031 SIDEWALKS - EDGE-O-LAKE DR SW FROM BELL RD TO MURFREESBORO RD ON ONE SIDE

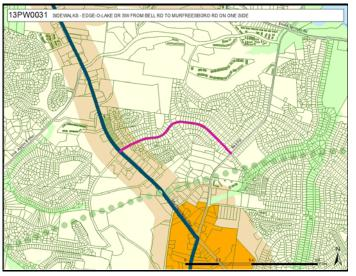
Not started Sidewalks - Edge-O-Lake DR SW from Bell Rd to Murfreesboro Rd on one side.

Council Districts 28, 29 Type Capital asset - one time Tax district GSD Category Infrastructure

\$1,500,000 FY2017 FY2018 FY2019 FY2020 FY2021 FY2022 FY2023

Proposed G.O. Bonds \$1,500,000





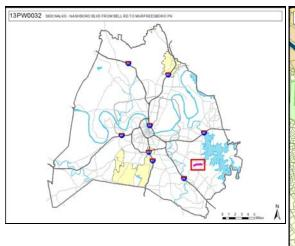
13PW0032 SIDEWALKS - NASHBORO BLVD FROM BELL RD TO MURFREESBORO PK

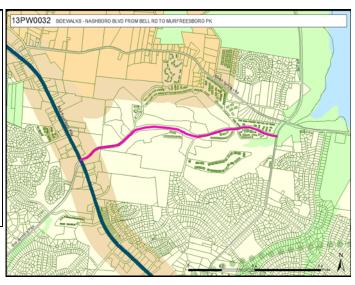
Not started Sidewalks - Nashboro Blvd from Bell Rd to Murfreesboro Pk - to fill in incomplete areas.

Council Districts 29 Type Capital asset - one time Tax district GSD Category Infrastructure

\$2,200,000 FY2017 FY2018 FY2019 FY2020 FY2021 FY2022 FY2023

Proposed G.O. Bonds \$2,200,000





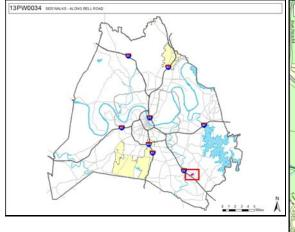
13PW0034 SIDEWALKS - ALONG BELL ROAD

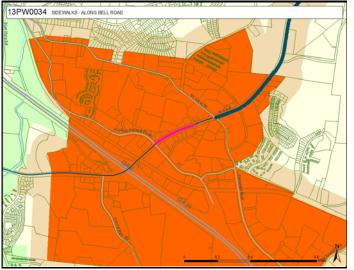
Not started Sidewalks - along Bell Road from 5325 Hickory Hollow Ln to Hickory Hollow Pkwy.

Council Districts 32 Type Capital asset - one time Tax district GSD Category Infrastructure

\$750,000 FY2017 FY2018 FY2019 FY2020 FY2021 FY2022 FY2023

Proposed G.O. Bonds \$750,000





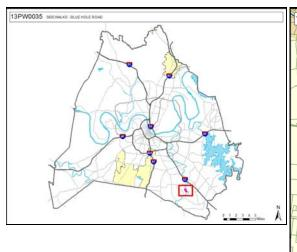
13PW0035 SIDEWALKS - BLUE HOLE ROAD

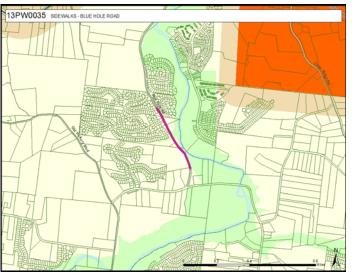
Not started Sidewalks - along Blue Hole Rd from Oak Highland Dr to Maxwell Elementary.

Council Districts 31, 32 Type Capital asset - one time Tax district GSD Category Infrastructure

\$650,000 FY2017 FY2018 FY2019 FY2020 FY2021 FY2022 FY2023

Proposed G.O. Bonds \$650,000





STREETSCAPE, MARKERS AND IMPROVEMENTS AT THE BELL ROAD EXITS FROM I-24

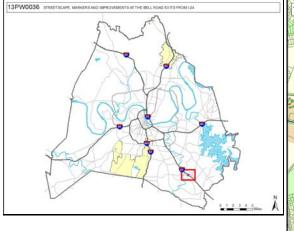
Not started Streetscape, markers and improvements at the Bell Road exits from I-24.

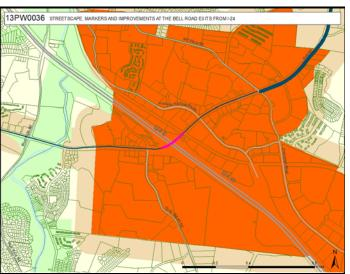
Council Districts 32 Type Capital asset - one time Tax district GSD Category Infrastructure

\$50,000 FY2017 FY2018 FY2019 FY2020 FY2021 FY2022 FY2023

Proposed G.O. Bonds \$50,000

13PW0036





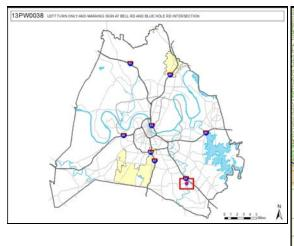
13PW0038 LEFT TURN ONLY AND MARKING SIGN AT BELL RD AND BLUE HOLE RD INTERSECTION

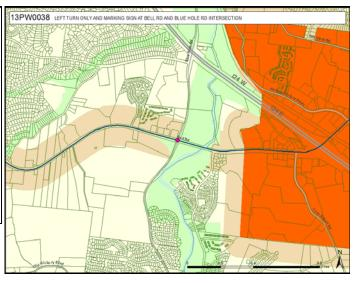
Not started Left turn only and marking sign at Bell Rd and Blue Hole Rd intersection.

Council Districts 31 Type Capital asset - one time Tax district GSD Category Infrastructure

\$45,000 FY2017 FY2018 FY2019 FY2020 FY2021 FY2022 FY2023

Proposed G.O. Bonds \$45,000





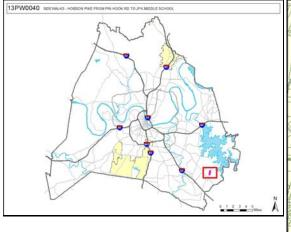
13PW0040 SIDEWALKS - HOBSON PIKE FROM PIN HOOK RD TO JFK MIDDLE SCHOOL

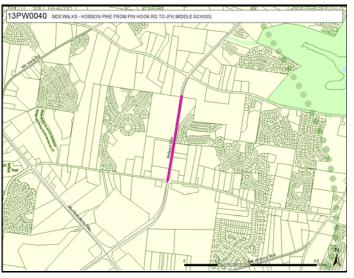
Not started Sidewalks - Hobson Pike from Pin Hook Rd to JFK Middle School.

Council Districts 33 Type Capital asset - one time Tax district GSD Category Infrastructure

\$1,000,000 FY2017 FY2018 FY2019 FY2020 FY2021 FY2022 FY2023

Proposed G.O. Bonds \$1,000,000





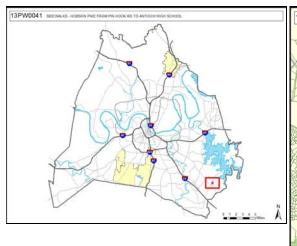
13PW0041 SIDEWALKS - HOBSON PIKE FROM PIN HOOK RD TO ANTIOCH HIGH SCHOOL

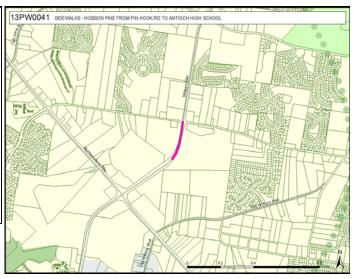
Not started Sidewalks - Hobson Pike from Pin Hook Rd to Antioch High School.

Council Districts 33 Type Capital asset - one time Tax district GSD Category Infrastructure

\$600,000 FY2017 FY2018 FY2019 FY2020 FY2021 FY2022 FY2023

Proposed G.O. Bonds \$600,000





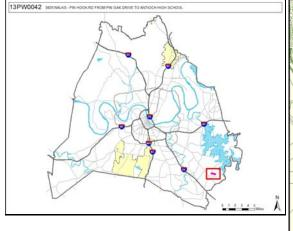
13PW0042 SIDEWALKS - PIN HOOK RD FROM PIN OAK DRIVE TO ANTIOCH HIGH SCHOOL

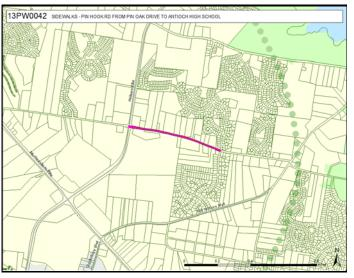
Not started Sidewalks - Pin Hook Rd from Pin Oak Dr to Antioch High School - on the side nearest to driveway.

Council Districts 33 Type Capital asset - one time Tax district GSD Category Infrastructure

\$750,000 FY2017 FY2018 FY2019 FY2020 FY2021 FY2022 FY2023

Proposed G.O. Bonds \$750,000





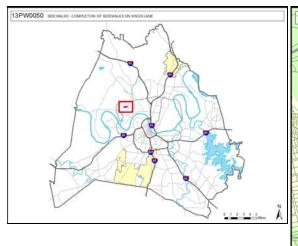
13PW0050 SIDEWALKS - COMPLETION OF SIDEWALKS ON KINGS LANE

Not started Sidewalks - completion of sidewalks on Kings Lane Temple Baptist Church to Drakes Branch Road.

Council Districts 1 Type Capital asset - one time Tax district GSD Category Infrastructure

\$700,000 FY2017 FY2018 FY2019 FY2020 FY2021 FY2022 FY2023

Proposed G.O. Bonds \$700,000





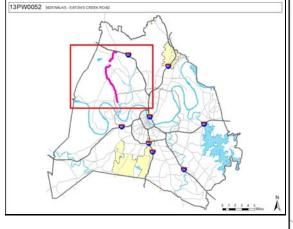
13PW0052 SIDEWALKS - EATON'S CREEK ROAD

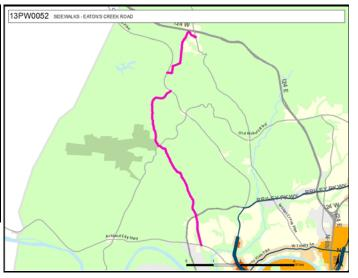
Not started Sidewalks - Eaton's Creek Road.

Council Districts 1 Type Capital asset - one time Tax district GSD Category Infrastructure

\$1,100,000 FY2017 FY2018 FY2019 FY2020 FY2021 FY2022 FY2023

Proposed G.O. Bonds \$700,000 \$400,000





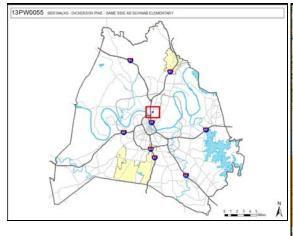
13PW0055 SIDEWALKS - DICKERSON PIKE - SAME SIDE AS SCHWAB ELEMENTARY

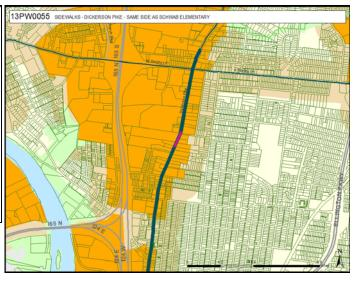
Not started Sidewalks - Dickerson Pike - +/- 500 feet in front of Schwab Elementary.

Council Districts 5 Type Tax district GSD Category Infrastructure

\$700,000 FY2017 FY2018 FY2019 FY2020 FY2021 FY2022 FY2023

Proposed G.O. Bonds \$700,000





SIDEWALKS - 25TH AVE, SOUTH - BETWEEN ASHWOOD DR & BLAIR AVE

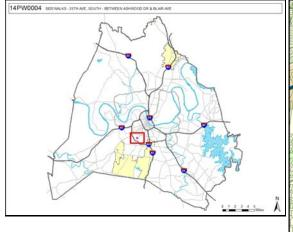
Not started Sidewalks - 25th Avenue South - fill in half-block gap of sidewalk between Ashwood Dr and Blair Avenue.

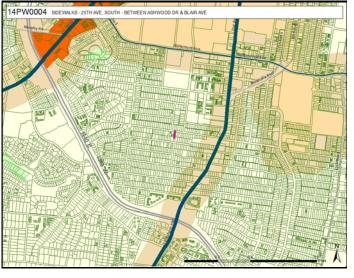
Council Districts 18 Type Capital asset - one time Tax district GSD Category Infrastructure

\$40,000 FY2017 FY2018 FY2019 FY2020 FY2021 FY2022 FY2023

Proposed G.O. Bonds \$40,000

14PW0004





14PW0005 SIDEWALKS - 18TH AVENUE, SOUTH - ONE SIDE OF PORTLAND AVE TO LINDEN AVE

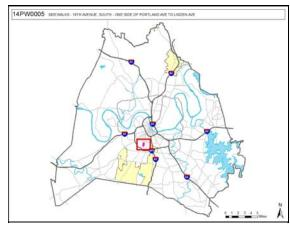
Not started Sidewalks - 18th Avenue, South - including engineering, design, right-of-way, utility adjustments and

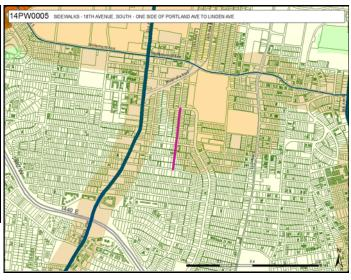
construction.

Council Districts 18 Type Capital asset - one time Tax district GSD Category Infrastructure

\$500,000 FY2017 FY2018 FY2019 FY2020 FY2021 FY2022 FY2023

Proposed G.O. Bonds \$500,000





14PW0006 SIDEWALKS - GALE LANE - EXTENSION FROM BELMONT BLVD TO EXISTING SIDEWALK ON

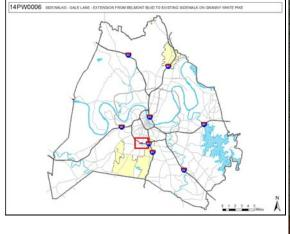
GRANNY WHITE PIKE

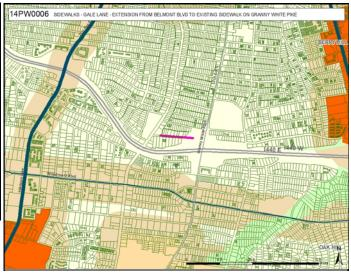
Not started Sidewalks - Gale Lane - sidewalk extension from Belmont Blvd to existing sidewalk on Granny White Pike.

Council Districts 18 Type Capital asset - one time Tax district GSD Category Infrastructure

\$1,000,000 FY2017 FY2018 FY2019 FY2020 FY2021 FY2022 FY2023

Proposed G.O. Bonds \$1,000,000





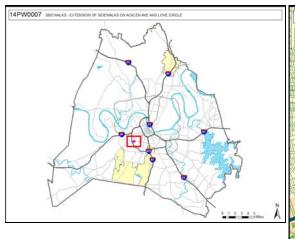
14PW0007 SIDEWALKS - EXTENSION OF SIDEWALKS ON ACKLEN AVE AND LOVE CIRCLE

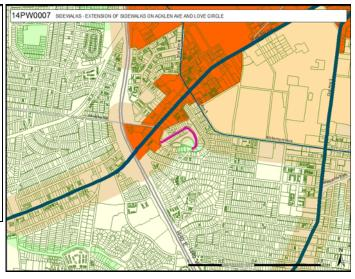
Not started Sidewalks - extension of sidewalks on Acklen Ave and Love Circle.

Council Districts 18 Type Capital asset - one time Tax district GSD Category Infrastructure

\$1,800,000 FY2017 FY2018 FY2019 FY2020 FY2021 FY2022 FY2023

Proposed G.O. Bonds \$200,000 \$320,000 \$640,000 \$640,000





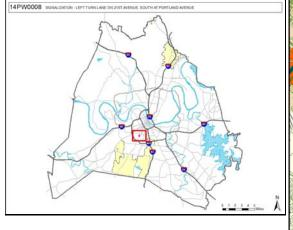
14PW0008 SIGNALIZATION - LEFT TURN LANE ON 21ST AVENUE, SOUTH AT PORTLAND AVENUE

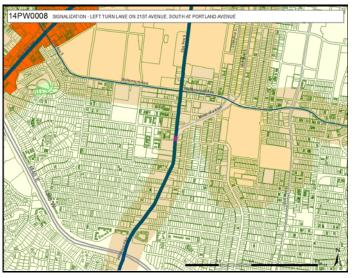
Not started Signalization - left turn lane on 21st Avenue, south at Portland Avenue.

Council Districts 18 Type Capital asset - one time Tax district GSD Category Infrastructure

\$500,000 FY2017 FY2018 FY2019 FY2020 FY2021 FY2022 FY2023

Proposed G.O. Bonds \$500,000





14PW0009 SIDEWALKS - SWEETBRIAR AVENUE - HAWTHORNE PLACE TO HAZELWOOD DR

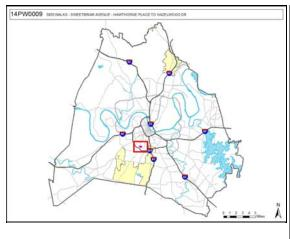
Not started Sidewalks - Sweetbriar Avenue - includes engineering, design, right-of-way, utility adjustments and

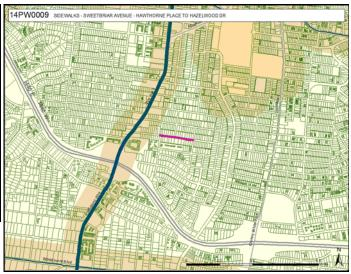
construction on one side.

Council Districts 18 Type Capital asset - one time Tax district GSD Category Infrastructure

\$400,000 FY2017 FY2018 FY2019 FY2020 FY2021 FY2022 FY2023

Proposed G.O. Bonds \$400,000





14PW0013 SIDEWALKS - SMITH SPRINGS ROAD - FROM ANDERSON RD TO MILBRIDGE RD

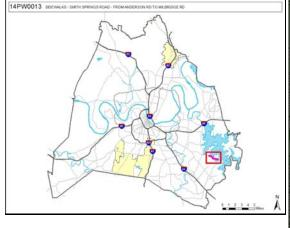
Not started Sidewalks - Smith Springs Road - from Anderson Rd to Milbridge Rd - construct sidewalk and curbing on one

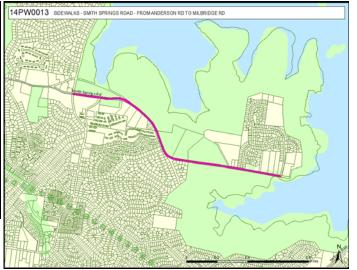
side.

Council Districts 29, 33 Type Capital asset - one time Tax district GSD Category Infrastructure

\$3,400,000 FY2017 FY2018 FY2019 FY2020 FY2021 FY2022 FY2023

Proposed G.O. Bonds \$3,400,000





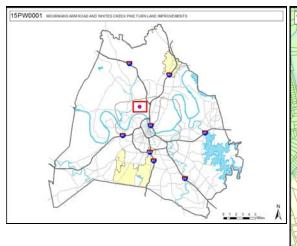
15PW0001 MOORMANS ARM ROAD AND WHITES CREEK PIKE TURN LANE IMPROVEMENTS

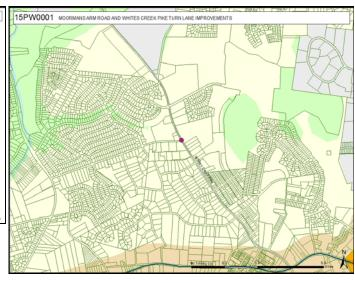
Not started Turn lane improvements engineering, and construction.

Council Districts 2 Type Capital asset - one time Tax district GSD Category Infrastructure

\$300,000 FY2017 FY2018 FY2019 FY2020 FY2021 FY2022 FY2023

Proposed G.O. Bonds \$300,000





15PW0002 PEDESTRIAN BRIDGE

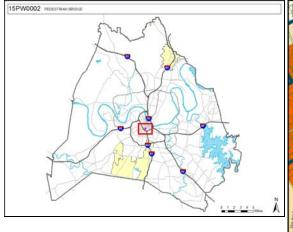
In progress Construction of pedestrain connector over railroad. ("A - misc. Funds" represents funding derived from the

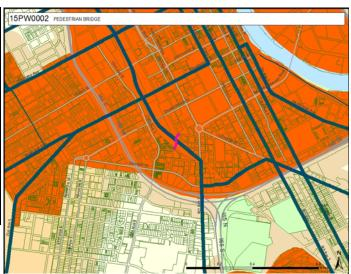
property owners in the Gulch area).

Council Districts 19 Type Capital asset - one time Tax district GSD Category Infrastructure

\$18,000,000 FY2017 FY2018 FY2019 FY2020 FY2021 FY2022 FY2023

Miscellaneous Funds \$18,000,000





15PW0003 SIDEWALKS - BOWLING AVENUE. FROM BRIGHTON TO WOODMONT

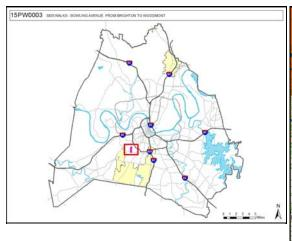
Not started Sidewalks - Bowling Avenue. From Brighton Ave to Woodmont Blvd. Engineering, right-of-way and

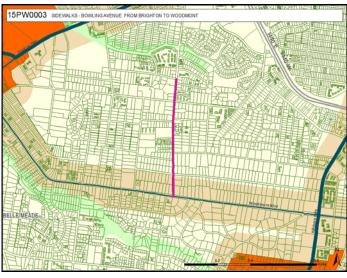
construction.

Council Districts 24, 25 Type Capital asset - one time Tax district GSD Category Infrastructure

\$2,500,000 FY2017 FY2018 FY2019 FY2020 FY2021 FY2022 FY2023

Proposed G.O. Bonds \$2,500,000





15PW0004 SIDEWALKS - FOSTER AVENUE FROM THOMPSON LN / SR155 TO I-440

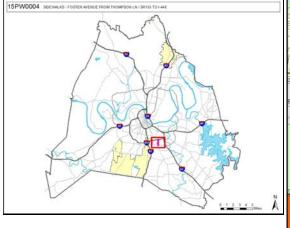
Not started Sidewalks - Foster Avenue on south side from Thompson Ln / SR155 to I-440. Engineering, right-of-way and

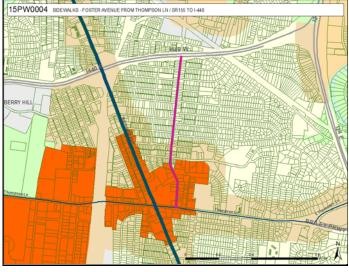
construction.

Council Districts 16 Type Capital asset - one time Tax district GSD Category Infrastructure

\$2,600,000 FY2017 FY2018 FY2019 FY2020 FY2021 FY2022 FY2023

Proposed G.O. Bonds \$210,000 \$500,000 \$945,000 \$945,000





15PW0007 SIDEWALKS - MCGAVOCK PIKE. MEADOWOOD DR TO TWO RIVERS MIDDLE SCHOOL

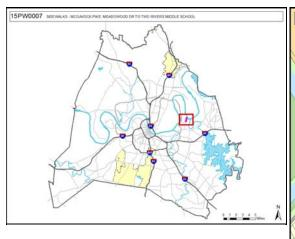
Not started Sidewalks - McGavock Pike. Meadowood Dr to Two Rivers Middle School. Engineering, right-of-way and

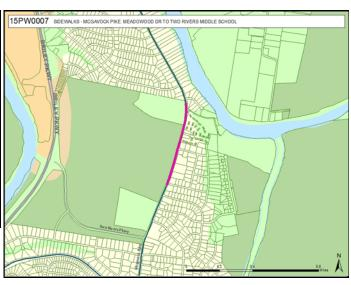
construction.

Council Districts 15 Type Capital asset - one time Tax district GSD Category Infrastructure

\$1,010,000 FY2017 FY2018 FY2019 FY2020 FY2021 FY2022 FY2023

Proposed G.O. Bonds \$1,010,000





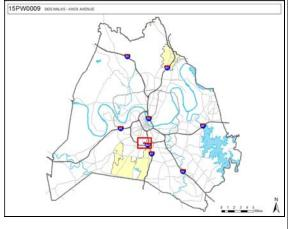
15PW0009 SIDEWALKS - KNOX AVENUE

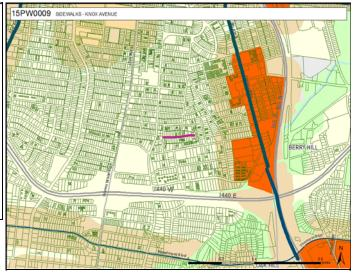
Not started Sidewalks - Knox Avenue. Construction, engineering and right-of-way easements.

Council Districts 17 Type Capital asset - one time Tax district GSD Category Infrastructure

\$400,000 FY2017 FY2018 FY2019 FY2020 FY2021 FY2022 FY2023

Proposed G.O. Bonds \$400,000





15PW0010 SIDEWALKS - GALE AVENUE. LEALAND AVENUE TO VAULX LANE.

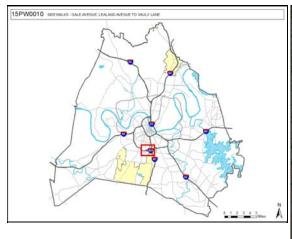
Not started Sidewalks - Gale Avenue. Lealand Avenue to Vaulx Lane. Construction, engineering and right-of-way

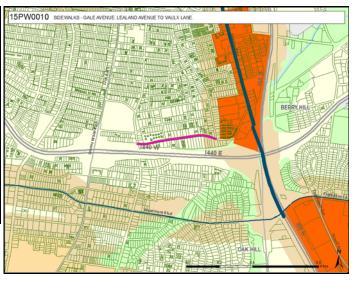
easements.

Council Districts 17 Type Capital asset - one time Tax district GSD Category Infrastructure

\$1,060,000 FY2017 FY2018 FY2019 FY2020 FY2021 FY2022 FY2023

Proposed G.O. Bonds \$1,060,000





15PW0011 SIDEWALKS - VAULX LANE. 9TH AVENUE SOUTH TO GALE LANE.

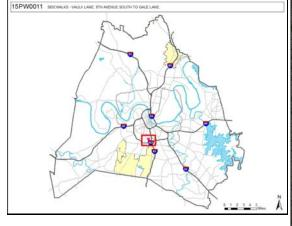
Not started Sidewalks - Vaulx Lane. 9th Avenue south to Gale Lane. Construction, engineering and right-of-way

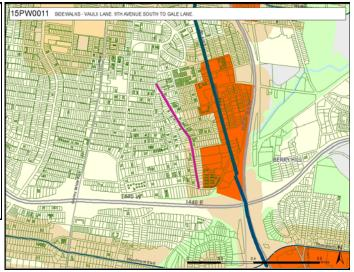
easements.

Council Districts 17 Type Capital asset - one time Tax district GSD Category Infrastructure

\$1,600,000 FY2017 FY2018 FY2019 FY2020 FY2021 FY2022 FY2023

Proposed G.O. Bonds \$1,600,000





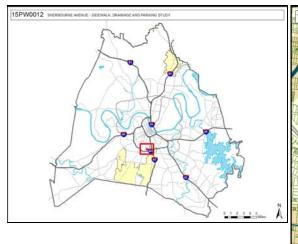
15PW0012 SHERBOURNE AVENUE - SIDEWALK, DRAINAGE AND PARKING STUDY

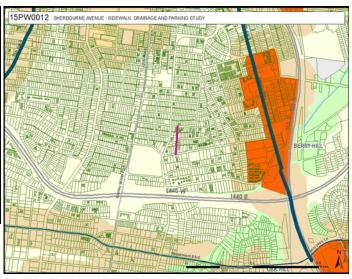
Not started Sherbourne Avenue - sidewalk, drainage and parking study. Sherbourne Avenue to deadend.

Council Districts 17 Type Capital asset - one time Tax district GSD Category Infrastructure

\$100,000 FY2017 FY2018 FY2019 FY2020 FY2021 FY2022 FY2023

Proposed G.O. Bonds \$100,000





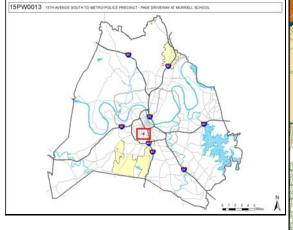
15PW0013 13TH AVENUE SOUTH TO METRO POLICE PRECINCT - PAVE DRIVEWAY AT MURRELL SCHOOL.

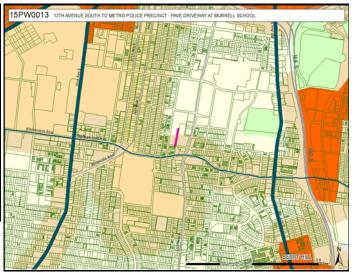
Not started 13th Avenue South to Metro Police precinct - pave driveway at Murrell School.

Council Districts 17 Type Capital asset - one time Tax district GSD Category Infrastructure

\$60,000 FY2017 FY2018 FY2019 FY2020 FY2021 FY2022 FY2023

Proposed G.O. Bonds \$60,000





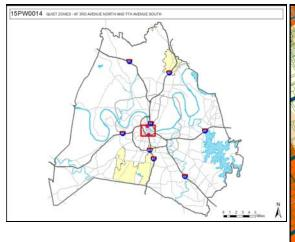
15PW0014 QUIET ZONES - AT 3RD AVENUE NORTH AND 7TH AVENUE SOUTH

In progress Quiet zones - at 3rd Avenue North and 7th Avenue South.

Council Districts 19 Type Study or plan Tax district GSD Category Non-infrastructure

\$1,000,000 FY2017 FY2018 FY2019 FY2020 FY2021 FY2022 FY2023

Proposed G.O. Bonds \$1,000,000





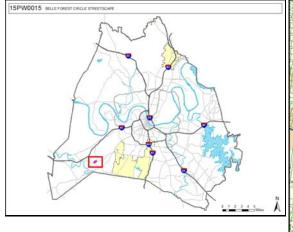
15PW0015 BELLE FOREST CIRCLE STREETSCAPE.

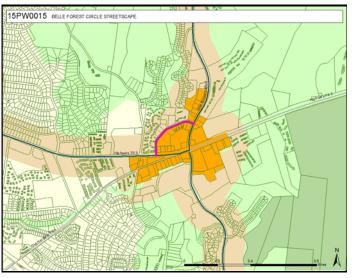
Not started Belle Forest Circle streetscape. Engineering, right-of-way easements and construction.

Council Districts 22, 23 Type Capital asset - one time Tax district GSD Category Infrastructure

\$1,350,000 FY2017 FY2018 FY2019 FY2020 FY2021 FY2022 FY2023

Proposed G.O. Bonds \$1,350,000





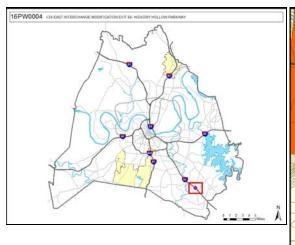
16PW0004 I-24 EAST INTERCHANGE MODIFICATION EXIT 60- HICKORY HOLLOW PARKWAY

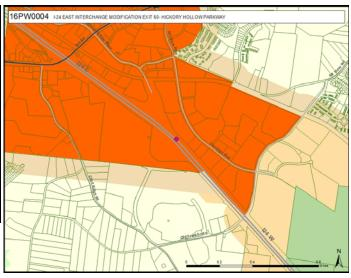
Not started Interchange modification for Hickory Hollow area.

Council Districts 32 Type Capital asset - one time Tax district GSD Category Infrastructure

\$25,200,000 FY2017 FY2018 FY2019 FY2020 FY2021 FY2022 FY2023

Federal Funds \$22,700,000 Proposed G.O. Bonds \$2,500,000





16PW0005 MURFREESBORO PIKE SR1 STREETSCAPE

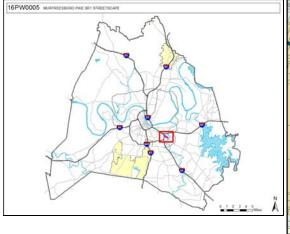
Not started From Spence Lane / plus park to Foothills Drive sidewalks , signals, pedestrian signals , and streetscape

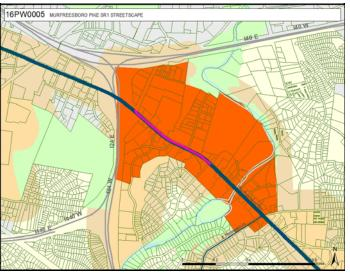
improvements.

Council Districts 15, 16, 19 Type Capital asset - one time Tax district GSD Category Infrastructure

\$3,903,200 FY2017 FY2018 FY2019 FY2020 FY2021 FY2022 FY2023

Federal Funds \$3,123,200 Proposed G.O. Bonds \$780,000





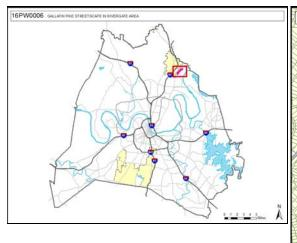
16PW0006 GALLATIN PIKE STREETSCAPE IN RIVERGATE AREA

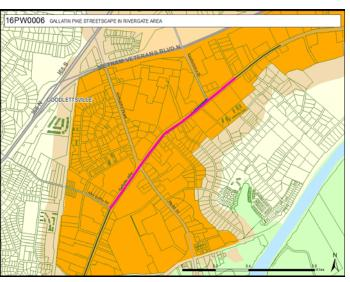
Not started From Alta Loma Road to Liberty Lane - sidewalks, signals, pedestrian signals and crosswalks.

Council Districts 10 Type Capital asset - one time Tax district GSD Category Infrastructure

\$5,383,300 FY2017 FY2018 FY2019 FY2020 FY2021 FY2022 FY2023

Proposed G.O. Bonds \$1,661,100 Federal Funds \$3,722,200





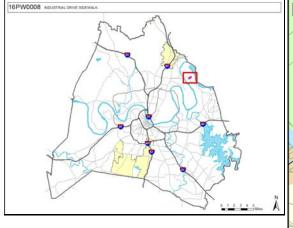
16PW0008 INDUSTRIAL DRIVE SIDEWALK

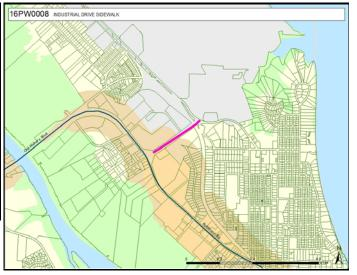
Not started Industrial Drive sidewalk - from SR45, Old Hickory Blvd to Martingale Dr. 3000 lf.

Council Districts 11 Type Capital asset - one time Tax district GSD Category Infrastructure

\$760,000 FY2017 FY2018 FY2019 FY2020 FY2021 FY2022 FY2023

Proposed G.O. Bonds \$760,000





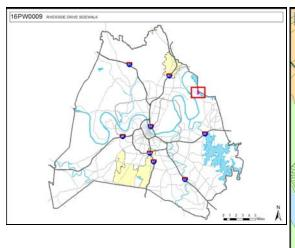
16PW0009 RIVERSIDE DRIVE SIDEWALK

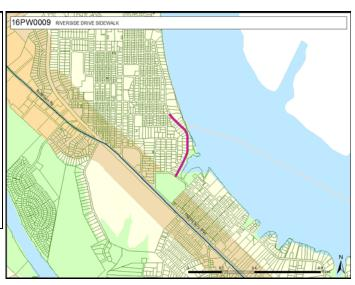
Not started Riverside Drive sidewalk - from 15th Street to 20th Street, 1100 lf.

Council Districts 11 Type Capital asset - one time Tax district GSD Category Infrastructure

\$750,000 FY2017 FY2018 FY2019 FY2020 FY2021 FY2022 FY2023

Proposed G.O. Bonds \$750,000





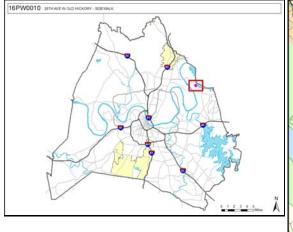
16PW0010 20TH AVE IN OLD HICKORY - SIDEWALK

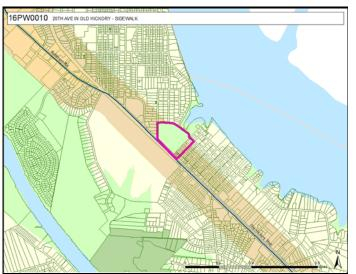
Not started 20th Ave in Old Hickory - sidewalk - from Overton St to 22nd Ave. For Dupont Hadley Middle School. 1400 lf.

Council Districts 11 Type Capital asset - one time Tax district GSD Category Infrastructure

\$700,000 FY2017 FY2018 FY2019 FY2020 FY2021 FY2022 FY2023

Proposed G.O. Bonds \$700,000





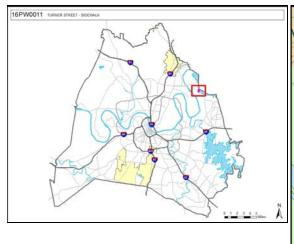
16PW0011 TURNER STREET - SIDEWALK

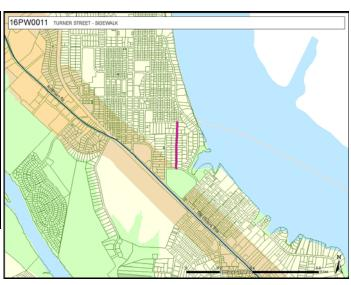
Not started Turner street - sidewalk - from 15th Ave to 20th Ave. 1300 lf.

Council Districts 11 Type Capital asset - one time Tax district GSD Category Infrastructure

\$500,000 FY2017 FY2018 FY2019 FY2020 FY2021 FY2022 FY2023

Proposed G.O. Bonds \$500,000





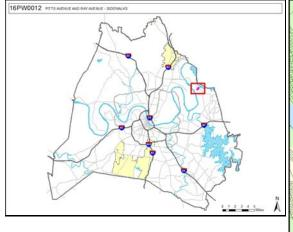
16PW0012 PITTS AVENUE AND RAY AVENUE - SIDEWALKS

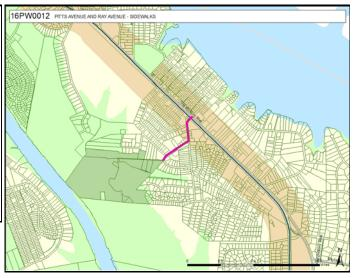
Not started Pitts Avenue and Ray Avenue - sidewalks - from SR45 - Robinson Rd to Crooked Branch Park. 1900 lf.

Council Districts 11 Type Capital asset - one time Tax district GSD Category Infrastructure

\$820,000 FY2017 FY2018 FY2019 FY2020 FY2021 FY2022 FY2023

Proposed G.O. Bonds \$820,000





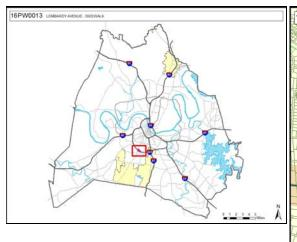
16PW0013 LOMBARDY AVENUE - SIDEWALK

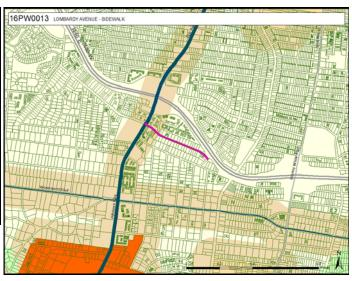
Not started Lombardy Avenue - sidewalk - from SR106, Hillsboro Pike to Brightwood Ave. 2250 lf.

Council Districts 25 Type Capital asset - one time Tax district GSD Category Infrastructure

\$1,450,000 FY2017 FY2018 FY2019 FY2020 FY2021 FY2022 FY2023

Proposed G.O. Bonds \$1,450,000





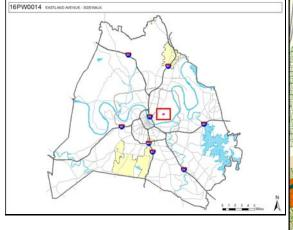
16PW0014 EASTLAND AVENUE - SIDEWALK

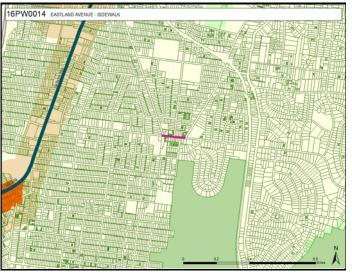
Not started Eastland Avenue - sidewalk - southside, from Wild Crow to Porter Road. 550 lf.

Council Districts 6 Type Capital asset - one time Tax district GSD Category Infrastructure

\$600,000 FY2017 FY2018 FY2019 FY2020 FY2021 FY2022 FY2023

Proposed G.O. Bonds \$600,000





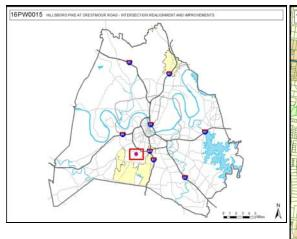
16PW0015 HILLSBORO PIKE AT CRESTMOOR ROAD - INTERSECTION REALIGNMENT AND IMPROVEMENTS

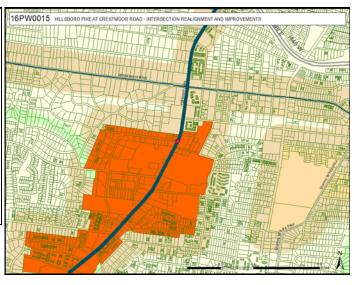
Not started Hillsboro Pike at Crestmoor Road - intersection realignment and improvements.

Council Districts 25 Type Capital asset - one time Tax district GSD Category Infrastructure

\$7,000,000 FY2017 FY2018 FY2019 FY2020 FY2021 FY2022 FY2023

Proposed G.O. Bonds \$2,000,000 \$5,000,000





16PW0016 HARDING TOWN CENTER CONNECTOR

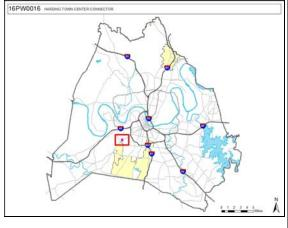
Not started Harding Town Center Connector - from Harding Rd North approx. 350 feet to proposed Hospital Road.

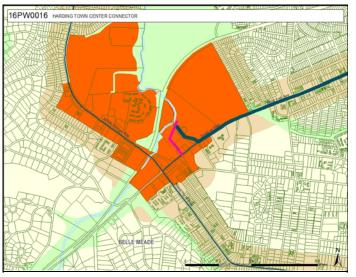
Engineering, ROW and construction to extend Ridgefield Way.

Council Districts 24 Type Capital asset - one time Tax district GSD Category Infrastructure

\$2,000,000 FY2017 FY2018 FY2019 FY2020 FY2021 FY2022 FY2023

Approved G.O. Bonds \$2,000,000





16PW0017 PUBLIC WORKS SALT BIN IN GSD

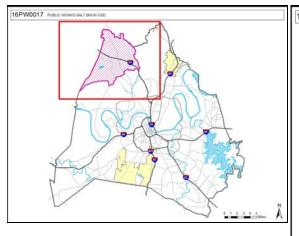
Not started Public works salt bin in GSD. Engineering and construction.

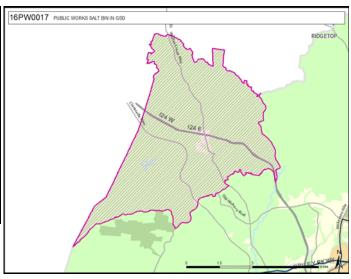
Council Districts 1, 3 Type Capital asset - one time Tax district GSD Category Non-infrastructure

\$425,000 FY2017 FY2018 FY2019 FY2020 FY2021 FY2022 FY2023

Proposed G.O. Bonds \$425,000

16PW0018





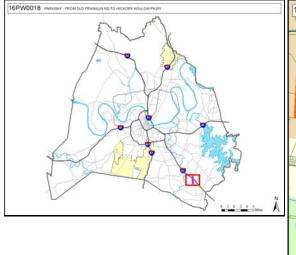
PARKWAY - FROM OLD FRANKLIN RD TO HICKORY HOLLOW PKWY

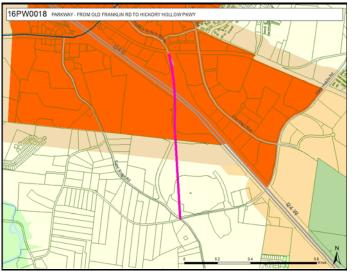
Not started Parkway - from Old Franklin Rd to Hickory Hollow Pkwy. Engineering, right-of-way, and construction.

Council Districts 32, 33 Type Capital asset - one time Tax district GSD Category Infrastructure

\$4,000,000 FY2017 FY2018 FY2019 FY2020 FY2021 FY2022 FY2023

Proposed G.O. Bonds \$400,000 \$800,000 \$2,800,000





16PW0019 OLD FRANKLIN ROAD - IMPROVEMENTS FROM CANE RIDGE RD TO CROSSINGS BLVD

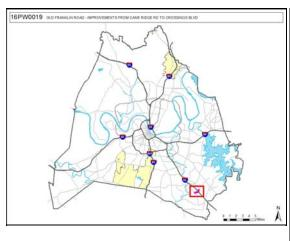
Not started Old Franklin Road - improvements from Cane Ridge Rd to Crossings Blvd. Engineering, right-of-way and

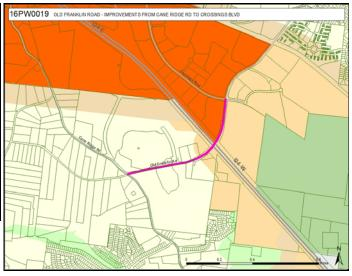
construction.

Council Districts 32, 33 Type Capital asset - one time Tax district GSD Category Infrastructure

\$3,000,000 FY2017 FY2018 FY2019 FY2020 FY2021 FY2022 FY2023

Proposed G.O. Bonds \$3,000,000





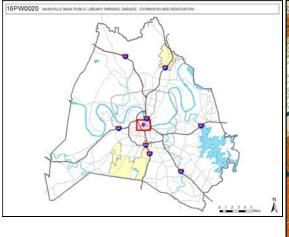
16PW0020 NASHVILLE MAIN PUBLIC LIBRARY PARKING GARAGE - EXPANSION AND RENOVATION

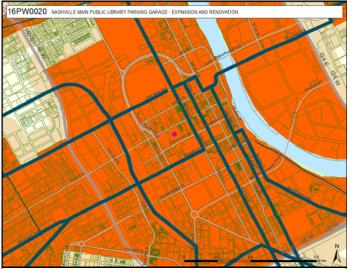
In progress Nashville Main Public Library parking garage - expansion and renovation.

Council Districts 19 Type Capital asset - one time Tax district GSD Category Infrastructure

\$13,000,000 FY2017 FY2018 FY2019 FY2020 FY2021 FY2022 FY2023

Approved G.O. Bonds \$10,000,000 Proposed G.O. Bonds \$3,000,000





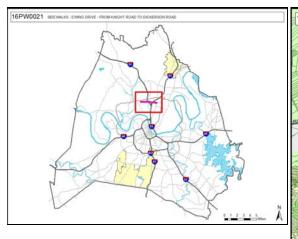
16PW0021 SIDEWALKS - EWING DRIVE - FROM KNIGHT ROAD TO DICKERSON ROAD

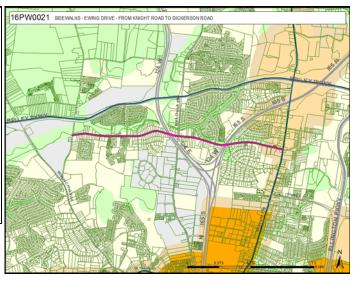
Not started Sidewalks - Ewing Drive - from Knight Road to Dickerson Road.

Council Districts 2,8 Type Capital asset - one time Tax district GSD Category Infrastructure

\$8,000,000 FY2017 FY2018 FY2019 FY2020 FY2021 FY2022 FY2023

Proposed G.O. Bonds \$750,000 \$1,000,000 \$3,125,000 \$3,125,000





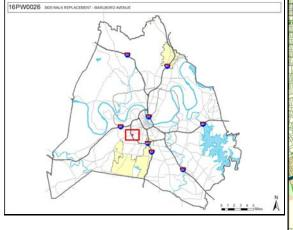
16PW0026 SIDEWALK REPLACEMENT - MARLBORO AVENUE

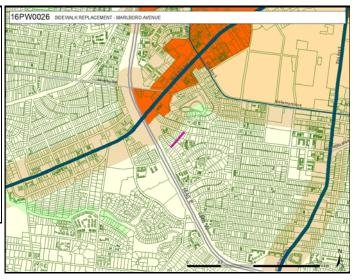
Not started Sidewalk replacement - Marlboro Avenue - between Fairfax Ave and Chesterfield Ave.

Council Districts 18 Type Capital asset - one time Tax district GSD Category Infrastructure

\$220,000 FY2017 FY2018 FY2019 FY2020 FY2021 FY2022 FY2023

Proposed G.O. Bonds \$220,000





16PW0028 STREETSCAPE - SE NASHVILLE / MURFREESBORO ROAD BUSINESS DISTRICT CORRIDOR

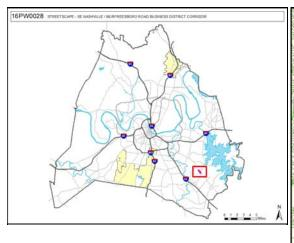
Not started Streetscape project - improvements include: sidewalks, decorative street lighting and native landscaping in

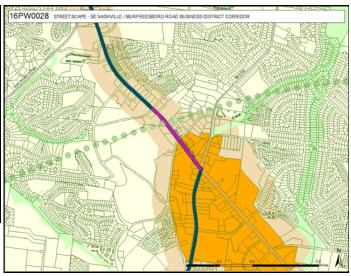
planting beds.

Council Districts 28, 29, 32 Type Capital asset - one time Tax district GSD Category Infrastructure

\$1,500,000 FY2017 FY2018 FY2019 FY2020 FY2021 FY2022 FY2023

Proposed G.O. Bonds \$1,500,000





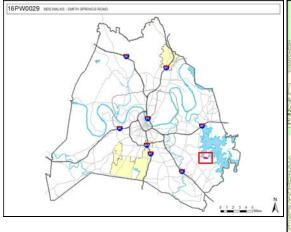
16PW0029 SIDEWALKS - SMITH SPRINGS ROAD

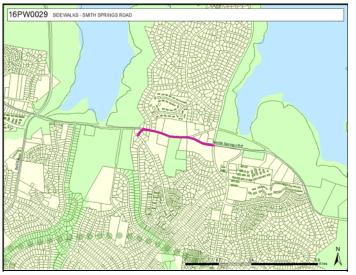
Not started Sidewalks - Smith Springs Road - from Anderson Rd to Castlegate Dr.

Council Districts 29 Type Capital asset - one time Tax district GSD Category Infrastructure

\$1,500,000 FY2017 FY2018 FY2019 FY2020 FY2021 FY2022 FY2023

Proposed G.O. Bonds \$1,500,000





16PW0031 SIDEWALKS - BROOKVIEW ESTATES DRIVE

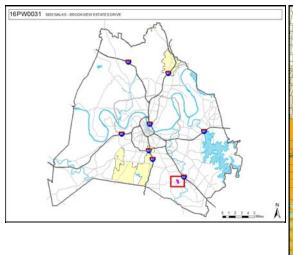
Not started Sidewalks - Brookview Estates Drive - one side, from Ocala Drive to SR254-Bell Road. Engineering, ROW and

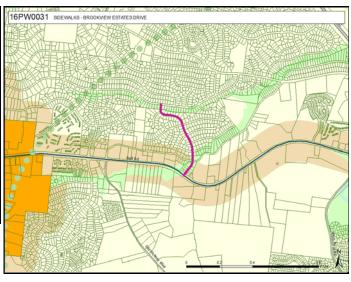
construction.

Council Districts 30, 31 Type Capital asset - one time Tax district GSD Category Infrastructure

\$1,900,000 FY2017 FY2018 FY2019 FY2020 FY2021 FY2022 FY2023

Proposed G.O. Bonds \$1,900,000





16PW0032 SIDEWALKS - EULALA DRIVE

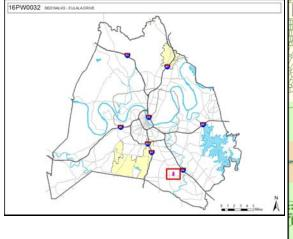
Not started Sidewalks - Eulala Drive - one side, from Ocala Drive to SR254-Bell Road. Engineering, ROW and

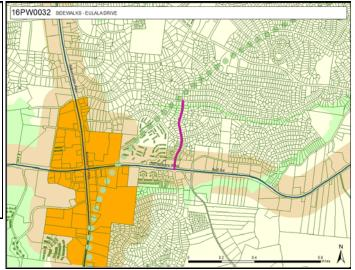
construction.

Council Districts 27, 31 Type Capital asset - one time Tax district GSD Category Infrastructure

\$1,400,000 FY2017 FY2018 FY2019 FY2020 FY2021 FY2022 FY2023

Proposed G.O. Bonds \$1,400,000





16PW0033 SIDEWALKS AND TURN LANE - BLUE HOLE ROAD

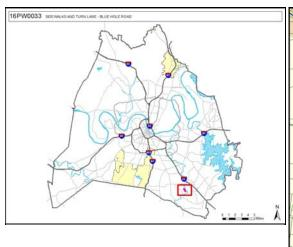
Not started From West Highland Dr to Maxwell School entrance. Includes left turn lane at school. Engineering, ROW and

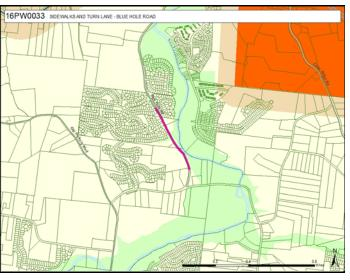
construction.

Council Districts 31, 32 Type Capital asset - one time Tax district GSD Category Infrastructure

\$3,830,000 FY2017 FY2018 FY2019 FY2020 FY2021 FY2022 FY2023

Proposed G.O. Bonds \$370,000 \$660,000 \$2,800,000





17PW0002 OLD HARDING FROM HWY 70 S TO LEARNING LN

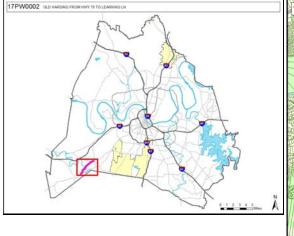
New Reconstruct and widen approx. 3 miles including 3 lanes with curb, gutter, sidewalks, bike lanes, drainage,

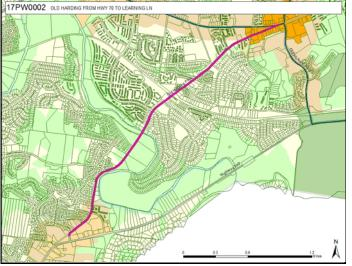
2-box culverts, 1-rail crossing, 2-signalized intersections, engineering & ROW phases.

Council Districts 22, 34, 35 Type Capital asset - one time Tax district GSD Category Infrastructure

\$10,620,000 FY2017 FY2018 FY2019 FY2020 FY2021 FY2022 FY2023

Proposed G.O. Bonds \$1,060,000 \$710,000 \$4,425,000 \$4,425,000





17PW0005 SPRING STREET - INTERSECTION IMPROVEMENTS

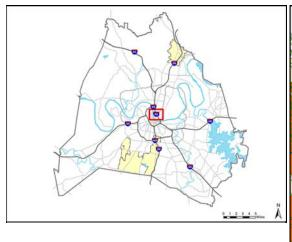
New SPRING STREET - TO BE STRIPED WITH INSIDE LANE AS LEFT TURN, THE CENTER LANE AS LEFT TURN OR

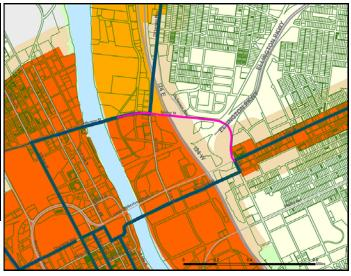
STRAIGHT, AND THE OUTSIDE LANE AS THROUGH / RIGHT TURN.

Council Districts 5 Type Tax district GSD Category More info needed

\$100,000 FY2017 FY2018 FY2019 FY2020 FY2021 FY2022 FY2023

Proposed G.O. Bonds \$100,000



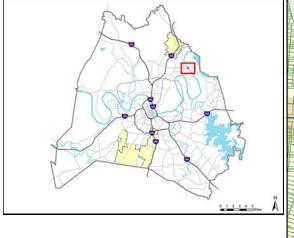


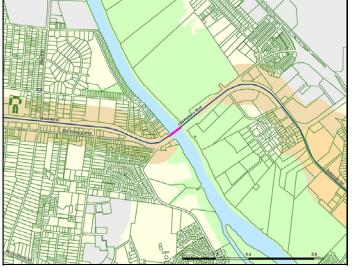
17PW0006 BRIDGES - OLD HICKORY BRIDGE AT STATE ROUTE 45 - INSTALLATION OF LIGHTS New BRIDGES - OLD HICKORY BRIDGE AT STATE ROUTE 45 - INSTALLATION OF LIGHTS.

Council Districts 9, 11 Type Tax district GSD Category More info needed

\$300,000 FY2017 FY2018 FY2019 FY2020 FY2021 FY2022 FY2023

Proposed G.O. Bonds \$300,000





17PW0007

BANNER POLES ON HADLEY AVE FOR THE CENTENNIAL CELEBRATION OF OLD HICKORY VILLAGE. BANNER POLES ON HADLEY AVE FOR THE CENTENNIAL CELEBRATION OF OLD HICKORY VILLAGE.

Council Districts

11

Туре

Tax district GSD

Category More info needed

\$20,000

New

FY2018

FY2019

FY2020

FY2021

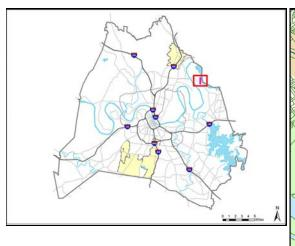
FY2022

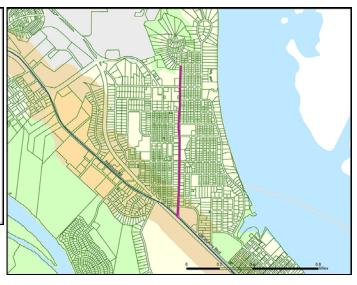
FY2023

Proposed G.O. Bonds

\$20,000

FY2017





17PW0008

New

SIDEWALKS - PRIMROSE AVE FROM BRIGHTWOOD DRIVE TO CEDAR LN SIDEWALKS - PRIMROSE AVE FROM BRIGHTWOOD DRIVE TO CEDARWOOD DRIVE.

Council Districts

18

Туре

Tax district GSD

Category More info needed

\$2,000,000

FY2017

FY2018

FY2019

FY2020

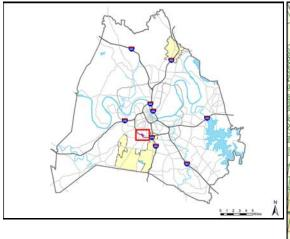
FY2021

FY2022

FY2023

Proposed G.O. Bonds

\$2,000,000





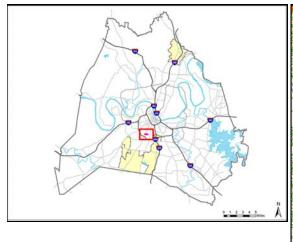
17PW0009 SIDEWALKS - LINDEN AVENUE FROM OAKLAND AVE TO 21ST AVE

New SIDEWALKS - LINDEN AVENUE FROM OAKLAND AVE TO 21ST AVE.

Council Districts 18 Type Tax district GSD Category More info needed

\$2,500,000 FY2017 FY2018 FY2019 FY2020 FY2021 FY2022 FY2023

Proposed G.O. Bonds \$2,500,000





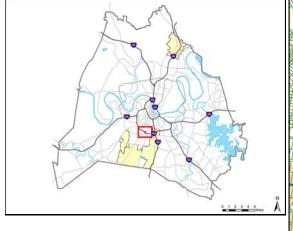
17PW0010 SIDEWALKS - BRIGHTWOOD AVE FROM PRIMROSE AVE TO GALE LANE

New SIDEWALKS - BRIGHTWOOD AVE FROM PRIMROSE AVE TO GALE LANE.

Council Districts 18 Type Tax district GSD Category More info needed

\$500,000 FY2017 FY2018 FY2019 FY2020 FY2021 FY2022 FY2023

Proposed G.O. Bonds \$500,000





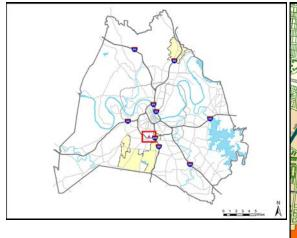
17PW0011 SIDEWALKS - 12TH AVENUE FROM CEDAR LANE TO CLAYTON AVE

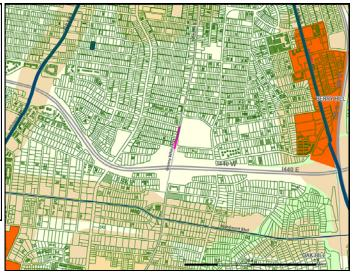
New SIDEWALKS - 12TH AVENUE FROM CEDAR LANE TO CLAYTON AVE.

Council Districts 18 Type Tax district GSD Category More info needed

\$500,000 FY2017 FY2018 FY2019 FY2020 FY2021 FY2022 FY2023

Proposed G.O. Bonds \$500,000





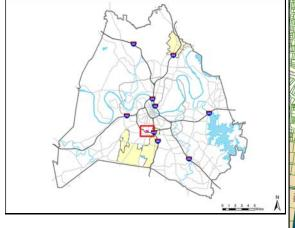
17PW0012 SIDEWALKS - FERGUSON AVENUE FROM GRANNY WHITE PIKE TO BELMONT

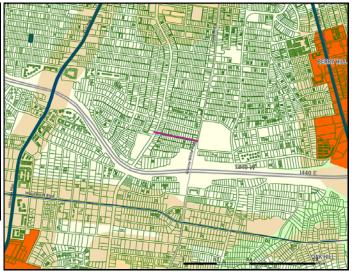
New SIDEWALKS - FERGUSON AVENUE FROM GRANNY WHITE PIKE TO BELMONT.

Council Districts 18 Type Tax district GSD Category More info needed

\$600,000 FY2017 FY2018 FY2019 FY2020 FY2021 FY2022 FY2023

Proposed G.O. Bonds \$600,000





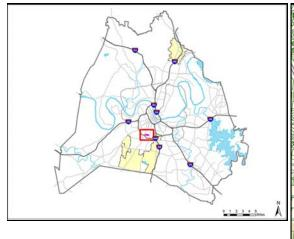
17PW0013 SIDEWALKS - ROSEWOOD AVENUE FROM BELMONT TO HAZELWOOD

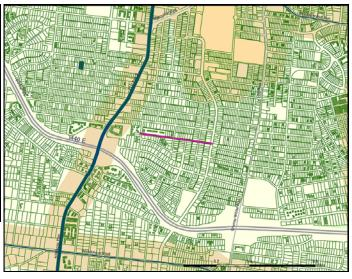
New SIDEWALKS - ROSEWOOD AVENUE FROM BELMONT TO HAZELWOOD.

Council Districts 18 Type Tax district GSD Category More info needed

\$1,200,000 FY2017 FY2018 FY2019 FY2020 FY2021 FY2022 FY2023

Proposed G.O. Bonds \$1,200,000





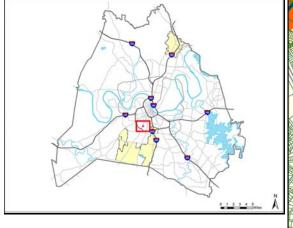
17PW0014 SIDEWALKS - 20TH AVENUE FROM ASHWOOD AVE TO LINDEN AVE

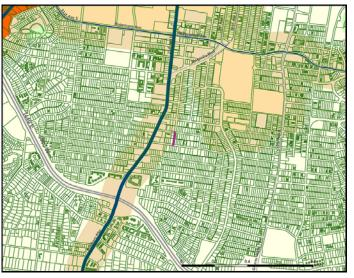
New SIDEWALKS - 20TH AVENUE FROM ASHWOOD AVE TO LINDEN AVE.

Council Districts 18 Type Tax district GSD Category More info needed

\$300,000 FY2017 FY2018 FY2019 FY2020 FY2021 FY2022 FY2023

Proposed G.O. Bonds \$300,000





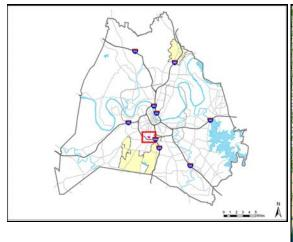
17PW0015 SIDEWALKS - KIRKWOOD AVENUE FROM BELMONT TO 12TH AVE

New SIDEWALKS - KIRKWOOD AVENUE FROM BELMONT TO 12TH AVE.

Council Districts 18 Type Tax district GSD Category More info needed

\$600,000 FY2017 FY2018 FY2019 FY2020 FY2021 FY2022 FY2023

Proposed G.O. Bonds \$600,000





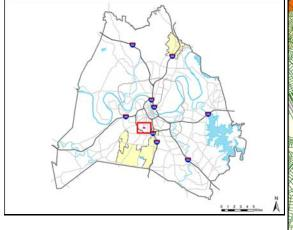
17PW0016 SIDEWALKS - ASHWOOD AVENUE FROM 18TH AVE TO 20TH AVE

New SIDEWALKS - ASHWOOD AVENUE FROM 18TH AVE TO 20TH AVE.

Council Districts 18 Type Tax district GSD Category More info needed

\$600,000 FY2017 FY2018 FY2019 FY2020 FY2021 FY2022 FY2023

Proposed G.O. Bonds \$600,000





17PW0018 BRIDGES - CONSTRUCT BRIDGE AT THE WEST END OF ROBERTSON ROAD NORTH TO

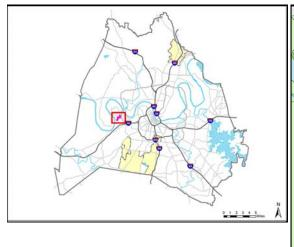
CENTENNIAL BLVD

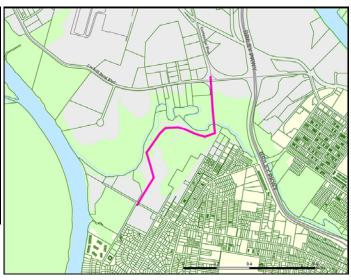
New BRIDGES - CONSTRUCT BRIDGE AT THE WEST END OF ROBERTSON ROAD NORTH TO CENTENNIAL BLVD.

Council Districts 20 Type Tax district GSD Category More info needed

\$4,700,000 FY2017 FY2018 FY2019 FY2020 FY2021 FY2022 FY2023

Proposed G.O. Bonds \$4,700,000





17PW0019 HICKS ROAD - WIDEN BETWEEN SAWYER BROWN ROAD AND HWY 70

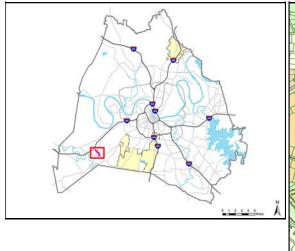
New HICKS ROAD - WIDEN BETWEEN SAWYER BROWN ROAD AND HWY 70. ENGINEERING, ROW ACQUISITION,

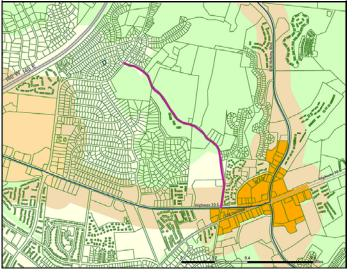
CEI INSPECTION AND CONSTRUCTION.

Council Districts 22 Type Tax district GSD Category More info needed

\$11,190,000 FY2017 FY2018 FY2019 FY2020 FY2021 FY2022 FY2023

Proposed G.O. Bonds \$11,190,000





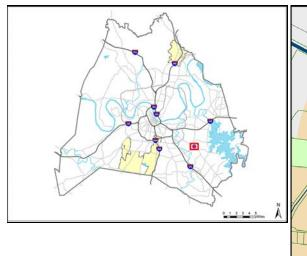
17PW0020 SIGNALIZATION - AT MURFREESBORO PIKE AND TOWN PARK PLACE

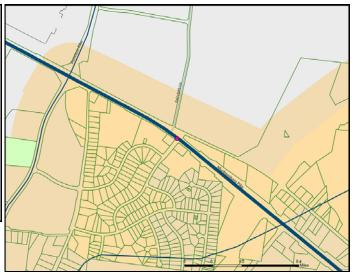
New SIGNALIZATION - AT MURFREESBORO PIKE AND TOWN PARK PLACE.

Council Districts 28, 29 Type Tax district GSD Category More info needed

\$250,000 FY2017 FY2018 FY2019 FY2020 FY2021 FY2022 FY2023

Proposed G.O. Bonds \$250,000





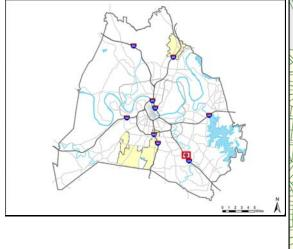
17PW0022 STREETSCAPE - AT ANTIOCH PIKE AND HAYWOOD LANE

New STREETSCAPE - AT ANTIOCH PIKE AND HAYWOOD LANE.

Council Districts 28 Type Tax district GSD Category More info needed

\$250,000 FY2017 FY2018 FY2019 FY2020 FY2021 FY2022 FY2023

Proposed G.O. Bonds \$250,000





17PW0023

MAXWELL ROAD - LAVERGNE COUCHVILLE PIKE TO SOPHIE ROAD - IMPROVEMENTS

New MAXWELL ROAD - LAVERGNE COUCHVILLE PIKE TO SOPHIE ROAD - WIDENING, BIKE LANES, ENGINEERING

AND ROAD IMPROVEMENTS.

Council Districts 33

Туре

FY2018

Tax district GSD

Category More info needed

\$1,250,000

FY2017

FY2019

FY2020

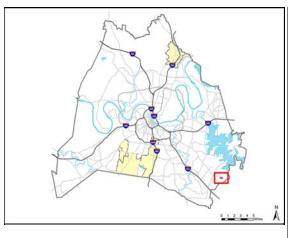
FY2021

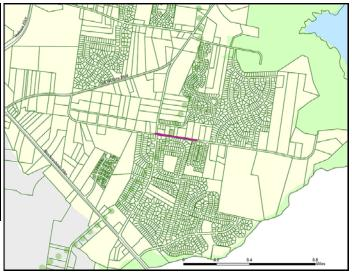
FY2022

FY2023

Proposed G.O. Bonds

\$1,250,000





17PW0024

SIDEWALK - EXTENSION ON PAGE ROAD

New

SIDEWALK - EXTENSION ON PAGE ROAD FROM BELLE PARK / JARDIN DE BELLE PUD TO BROOKFIELD AVE;

AND BROOKFIELD AVE TO HEADY DRIVE.

Council Districts

34

Туре

Tax district GSD

Category More info needed

\$1,000,000

FY2017

FY2018

FY2019

FY2020

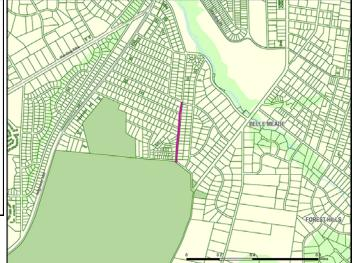
FY2021

FY2022

FY2023

Proposed G.O. Bonds

\$1,000,000



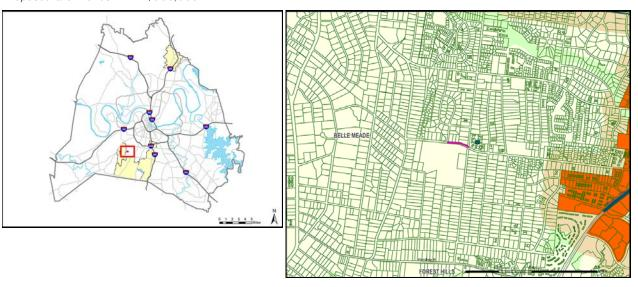
17PW0025 SIDEWALKS - EXTENSION ON HOBBS ROAD FROM ESTES ROAD TO COPELAND ROAD New

SIDEWALKS - EXTENSION ON HOBBS ROAD FROM ESTES ROAD TO COPELAND ROAD.

Council Districts Туре Tax district GSD Category More info needed 34

\$500,000 FY2017 FY2018 FY2019 FY2020 FY2021 FY2022 FY2023

Proposed G.O. Bonds \$500,000

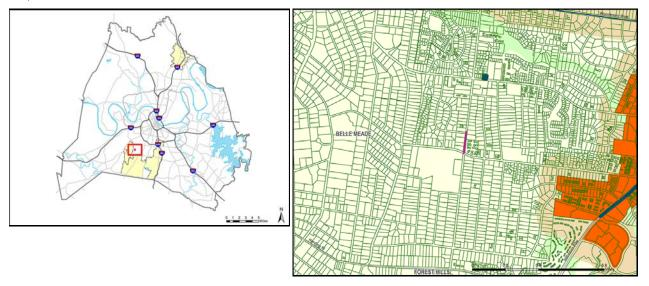


17PW0026 SIDEWALKS - CONSTRUCT FROM HOBBS ROAD TO DORCAS DRIVE SIDEWALKS - CONSTRUCT FROM HOBBS ROAD TO DORCAS DRIVE. New

Council Districts Туре Tax district GSD Category More info needed

\$500,000 FY2017 FY2018 FY2019 FY2020 FY2021 FY2022 FY2023

Proposed G.O. Bonds \$500,000



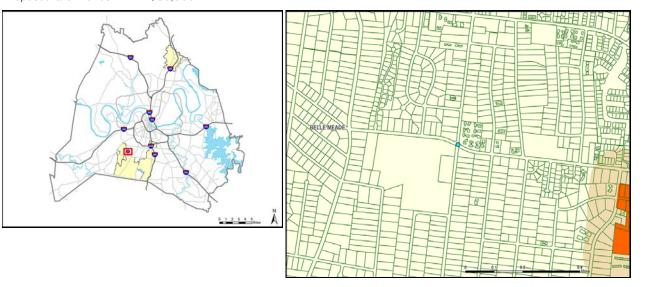
17PW0027 SIGNALIZATION - CROSSWALK SIGNALIZATION AT HOBBS ROAD AND ESTES ROAD

New SIGNALIZATION - CROSSWALK SIGNALIZATION AT HOBBS ROAD AND ESTES ROAD.

Council Districts 34 Type Tax district GSD Category More info needed

\$80,000 FY2017 FY2018 FY2019 FY2020 FY2021 FY2022 FY2023

Proposed G.O. Bonds \$80,000

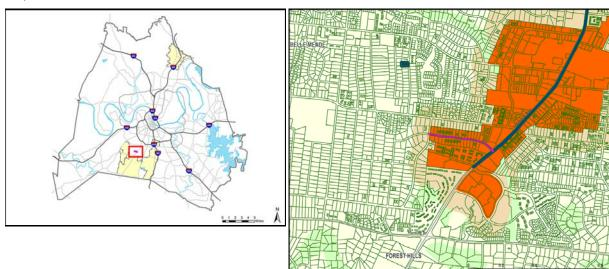


17PW0028 SIDEWALKS - CONSTRUCT ON CASTLEMAN DR FROM TRIMBLE RD TO HILLSBORO PIKE New SIDEWALKS - CONSTRUCT ON CASTLEMAN DRIVE FROM TRIMBLE ROAD TO HILLSBORO PIKE.

Council Districts 34 Type Tax district GSD Category More info needed

\$1,500,000 FY2017 FY2018 FY2019 FY2020 FY2021 FY2022 FY2023

Proposed G.O. Bonds \$1,500,000



72PW210B2 CENTRAL PIKE - COMBINED IMPROVEMENTS

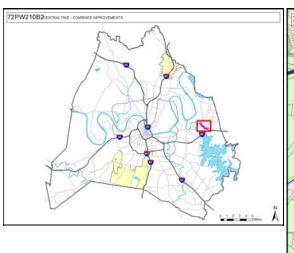
In progress Stoner Creek to Old Hickory Blvd-SR45. Engineering, right-of-way, reconstruct and widen. Phases include

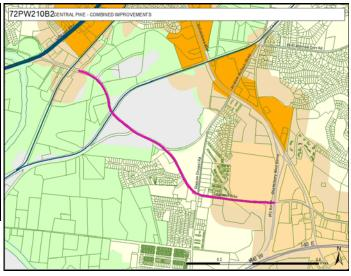
new bridge over Stoner Creek, and intersection improvements.

Council Districts 14 Type Capital asset - one time Tax district GSD Category Infrastructure

\$7,000,000 FY2017 FY2018 FY2019 FY2020 FY2021 FY2022 FY2023

Proposed G.O. Bonds \$4,500,000 \$1,500,000 \$1,000,000 \$14,000,000





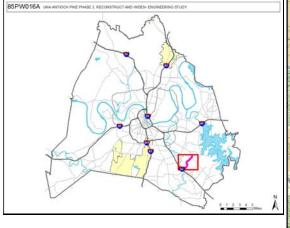
85PW016A UNA-ANTIOCH PIKE PHASE 3, RECONSTRUCT AND WIDEN- ENGINEERING STUDY

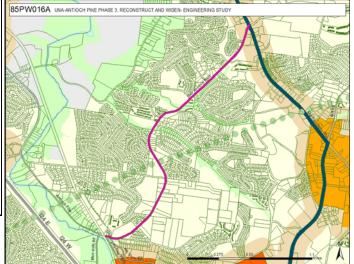
Not started Una-Antioch pike phase 3 Murfreesboro Pike to 800 feet east of Hickory Hollow Parkway reconstruct and

widen includes engineering, ROW, and construction phases.

Council Districts 28, 29 Type Capital asset - one time Tax district GSD Category Infrastructure

\$6,700,000 FY2017 FY2018 FY2019 FY2020 FY2021 FY2022 FY2023
Proposed G.O. Bonds \$100,000 \$100,000 \$250,000 \$3,000,000 \$3,000,000





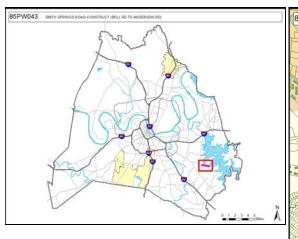
85PW043 SMITH SPRINGS ROAD-CONSTRUCT (BELL RD TO ANDERSON RD)

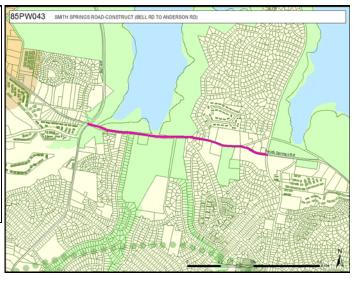
Not started Widening engineering-ROW-construct phases new project re-initiated by councilmember 2012.

Council Districts 29 Type Capital asset - one time Tax district GSD Category Infrastructure

\$7,500,000 FY2017 FY2018 FY2019 FY2020 FY2021 FY2022 FY2023

Proposed G.O. Bonds \$750,000 \$1,350,000 \$2,700,000 \$2,700,000



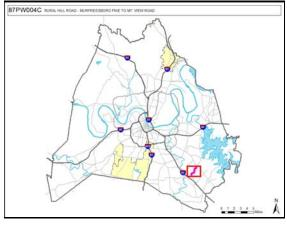


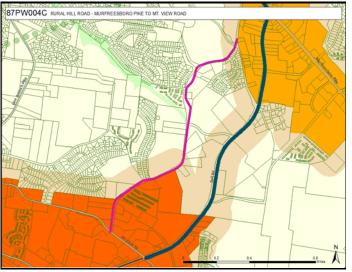
87PW004C RURAL HILL ROAD - MURFREESBORO PIKE TO MT. VIEW ROAD

Not started Rural Hill Road - phase 4: engineering, right-of-way acquisition; and construction.

Council Districts 28, 32 Type Capital asset - one time Tax district GSD Category Infrastructure

\$13,500,000 FY2017 FY2018 FY2019 FY2020 FY2021 FY2022 FY2023
Proposed G.O. Bonds \$2,000,000 \$2,000,000 \$2,000,000 \$2,000,000 \$3,500,000





91PW002A

HICKORY HOLLOW PKWY EXTENSION - COMBINED IMPROVEMENTS

Not started

From Blue Hole Rd to Hickory Hollow Pkwy: includes phase 1 engineering & right of way. Construct a new alignment bridge and approaches over Mill Creek and CSX RR. Phase 2 - roadway upgrade along Hickory Hollow Pkwy.

Council Districts

32

Type Capital asset - one time

Tax district GSD

Category Infrastructure

\$8,500,000

FY2017

FY2019

FY2018

FY2020

FY2021

FY2022

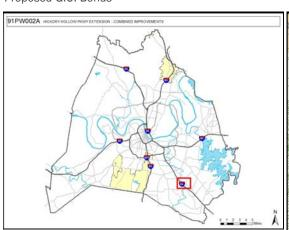
FY2023

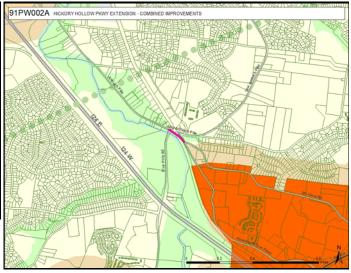
Proposed G.O. Bonds

\$500,000

\$5,000,000

\$3,000,000





92PW003

ANTIOCH PIKE

Not started

Phase 1 - widen on present alignment from Richards Road to Reeves Road; phase 2 - construct on new alignment from Reeves Road to Blue Hole Road includes new bridge over Mill Creek and roadway.

Council Districts

28.32

Type Capital asset - one time

Tax district **GSD**

Category Infrastructure

\$7,492,000

FY2017

FY2018

FY2019

FY2020

FY2021

FY2022

FY2023

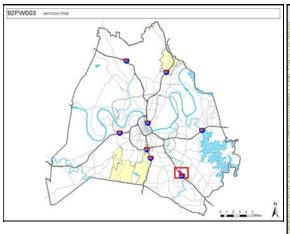
Proposed G.O. Bonds

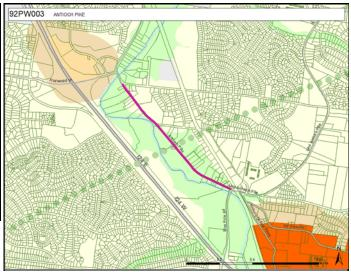
\$2,000,000

\$4,692,000

\$800,000

\$1,500,000





94PW010 HART LANE SIDEWALK RESTORATION

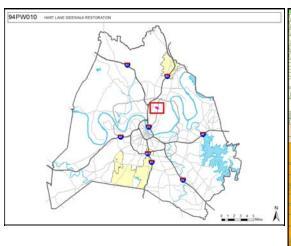
In progress Hart Lane sidewalks between Ellington Parkway and Jere Baxter Middle School, stabilization of rock bluffs

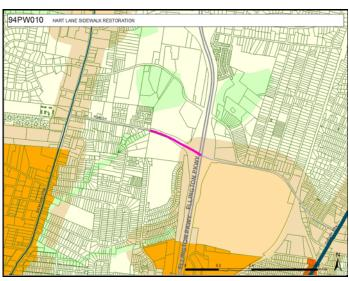
on both sides to mitigate falling rock and allow sidewalks to be reopened.

Council Districts 8 Type Capital asset - one time Tax district GSD Category Infrastructure

\$1,944,900 FY2017 FY2018 FY2019 FY2020 FY2021 FY2022 FY2023

Proposed G.O. Bonds \$389,000 Federal Funds \$1,555,900





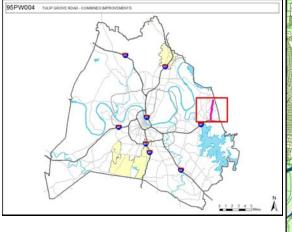
95PW004 TULIP GROVE ROAD - COMBINED IMPROVEMENTS

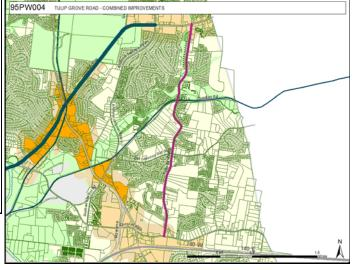
Not started Tulip Grove Road Lebanon Pike- SR24 to Central Pike- SR265 engineering, right-of-way acquisition

reconstruct and widen from 2-5 lanes. New railroad bridge.

Council Districts 11, 12 Type Capital asset - one time Tax district GSD Category Infrastructure

\$20,000,000 FY2017 FY2018 FY2019 FY2020 FY2021 FY2022 FY2023 Proposed G.O. Bonds \$1,000,000 \$2,000,000 \$5,000,000 \$5,000,000 \$5,000,000 \$2,000,000 \$30,000,000





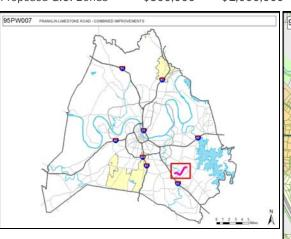
95PW007 FRANKLIN LIMESTONE ROAD - COMBINED IMPROVEMENTS

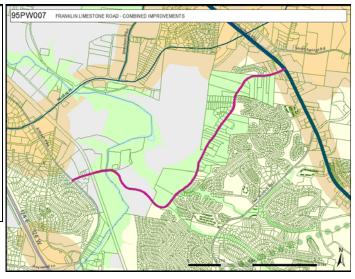
Not started Upgraded 2 lane road to include turn lanes. Project limits Antioch Pike to Murfreesboro Pike.

Council Districts 28 Type Capital asset - one time Tax district GSD Category Infrastructure

 \$12,500,000
 FY2017
 FY2018
 FY2019
 FY2020
 FY2021
 FY2022
 FY2023

 Proposed G.O. Bonds
 \$500,000
 \$1,000,000
 \$3,000,000
 \$4,000,000
 \$3,000,000





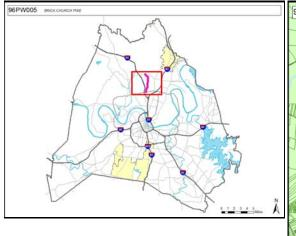
96PW005 BRICK CHURCH PIKE

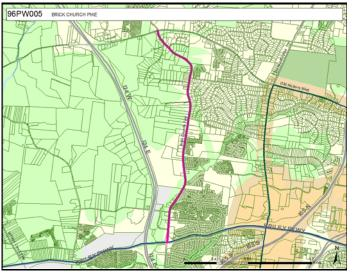
Not started Briley Parkway SR155 to Old Hickory Boulevard-SR 45 widen and improve.

Council Districts 3 Type Capital asset - one time Tax district GSD Category Infrastructure

 \$9,000,000
 FY2017
 FY2018
 FY2019
 FY2020
 FY2021
 FY2022
 FY2023

 Proposed G.O. Bonds
 \$750,000
 \$2,250,000
 \$3,000,000
 \$3,000,000





96PW012 EDMONDSON PIKE - COMBINED IMPROVEMENTS

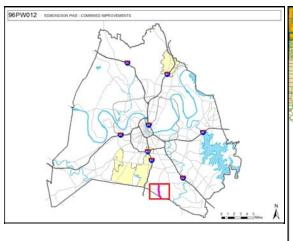
Not started Edmondson Pike - Old Hickory Boulevard (State Route 254) to Williamson County line engineering, right-of-

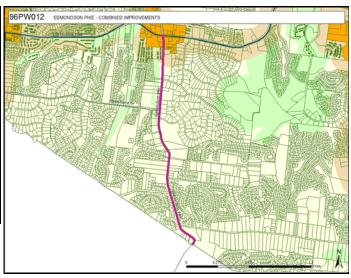
way, construct.

Council Districts 4, 27 Type Capital asset - one time Tax district GSD Category Infrastructure

\$10,500,000 FY2017 FY2018 FY2019 FY2020 FY2021 FY2022 FY2023

Proposed G.O. Bonds \$500,000 \$7,000,000 \$3,000,000





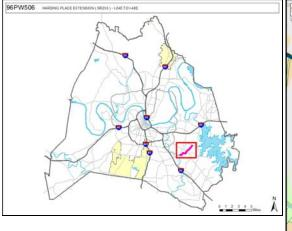
96PW506 HARDING PLACE EXTENSION (SR255) - I-24E TO I-40E

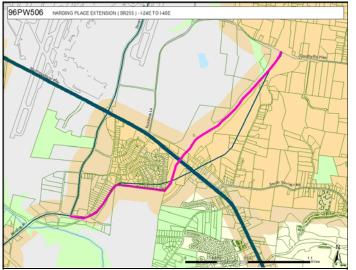
In progress Harding Place extension - phase 1 ROW (Ezell Pike to Couchville Pike).

Council Districts 13, 28, 29 Type Capital asset - one time Tax district GSD Category Infrastructure

\$94,000,000 FY2017 FY2018 FY2019 FY2020 FY2021 FY2022 FY2023

Federal Funds \$10,000,000 \$24,000,000 \$60,000,000





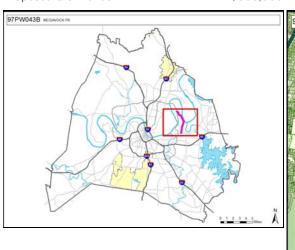
97PW043B MCGAVOCK PK

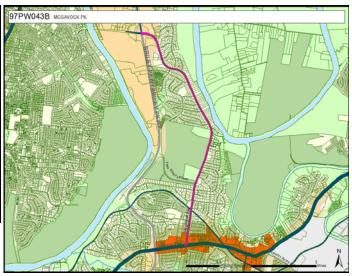
Not started Widening from Lebanon Pike to Briley Parkway engineering, right of way, & construction.

Council Districts 15 Type Capital asset - one time Tax district GSD Category Infrastructure

 \$1,000,000
 FY2017
 FY2018
 FY2019
 FY2020
 FY2021
 FY2022
 FY2023

 Proposed G.O. Bonds
 \$500,000
 \$500,000
 \$500,000





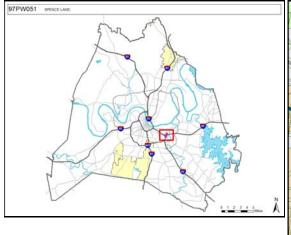
97PW051 SPENCE LANE-

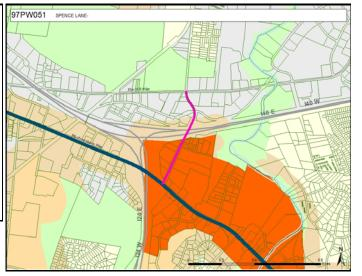
Not started Widening and add lanes from Elm Hill to Murfreesboro Pike.

Council Districts 15, 19 Type Capital asset - one time Tax district GSD Category Infrastructure

 \$4,500,000
 FY2017
 FY2018
 FY2019
 FY2020
 FY2021
 FY2022
 FY2023

 Proposed G.O. Bonds
 \$250,000
 \$1,000,000
 \$3,000,000





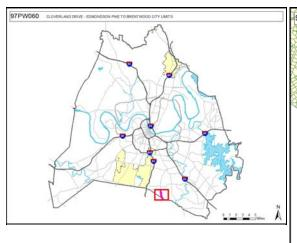
97PW060 CLOVERLAND DRIVE - EDMONDSON PIKE TO BRENTWOOD CITY LIMITS

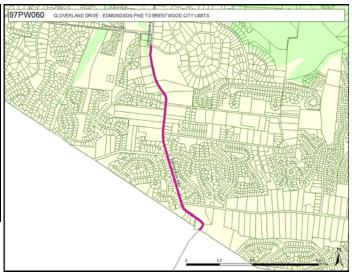
Not started A new project initiated by a council member Cloverland Drive - Edmondson Pike to Brentwood city limits

engineering, ROW, reconstruct, widen 3 lane section.

Council Districts 4 Type Capital asset - one time Tax district GSD Category Infrastructure

\$6,000,000 FY2017 FY2018 FY2019 FY2020 FY2021 FY2022 FY2023
Proposed G.O. Bonds \$500,000 \$500,000 \$1,000,000 \$4,000,000 \$18,000,000





98PW010 CENTRAL PIKE - SR 45 TO WILSON COUNTY LINE (SR 265)

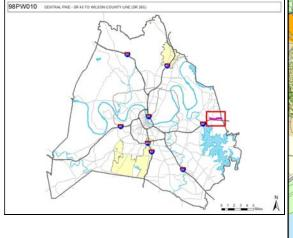
Not started Central Pike - SR 45 to Wilson County line (SR 265) widen and upgrade.

Council Districts 12 Type Capital asset - one time Tax district GSD Category Infrastructure

\$36,191,500 FY2017 FY2018 FY2019 FY2020 FY2021 FY2022 FY2023

Proposed G.O. Bonds \$2,000,000 \$2,000,000 \$2,000,000 \$4,500,000 \$5,000,000

State Funds \$191,500 Approved G.O. Bonds \$500,000





FY2023

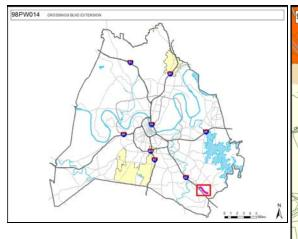
98PW014 CROSSINGS BLVD EXTENSION

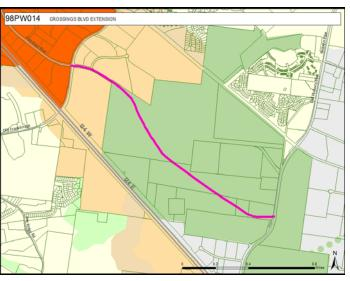
Not started Extension from Old Franklin Road to Old Hickory Blvd (SR171) engineering, right-of-way, and construction.

Council Districts 33 Type Capital asset - one time Tax district GSD Category Infrastructure

\$25,000,000 FY2017 FY2018 FY2019 FY2020 FY2021 FY2022 FY2023

Proposed G.O. Bonds \$5,000,000 \$10,000,000 \$10,000,000





98UW001 STREET LIGHTING - UPGRADE PROGRAM IN U.S.D.

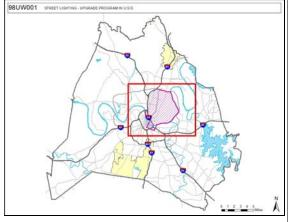
Not started Replacement project for bases and conduit items below ground on targeted routes. Coordinate with NES on

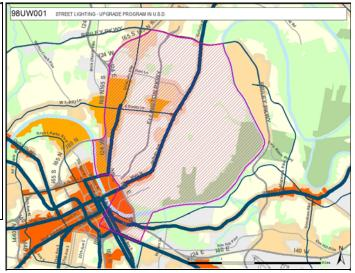
new poles and fixtures. Work through potential enhancements with NES & TVA.

Council Districts 2, 3, 5, 6, 7, 8, 15, 17, 19 Type Capital program Tax district USD Category Non-infrastructure

 \$6,000,000
 FY2017
 FY2018
 FY2019
 FY2020
 FY2021
 FY2022

 Proposed G.O. Bonds
 \$1,000,000
 \$1,000,000
 \$1,000,000
 \$1,000,000
 \$1,000,000
 \$1,000,000





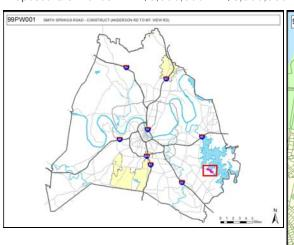
99PW001 SMITH SPRINGS ROAD - CONSTRUCT (ANDERSON RD TO MT. VIEW RD)

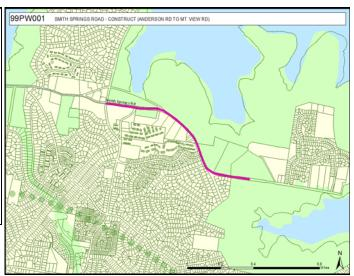
Not started Engineer-ROW-construct roadway on new alignment.

Council Districts 29, 33 Type Capital asset - one time Tax district GSD Category Infrastructure

 \$15,500,000
 FY2017
 FY2018
 FY2019
 FY2020
 FY2021
 FY2022
 FY2023

 Proposed G.O. Bonds
 \$3,500,000
 \$3,500,000
 \$1,000,000
 \$7,500,000
 \$7,000,000





99PW006 28TH AVENUE NORTH

Not started From north of the Nashville & Western railroad to Jefferson Street. Widening, engineering, right-of-way

acquisition and construction. Including streetscape and intersections. Phase 1.

Council Districts 21 Type Capital asset - one time Tax district GSD Category Infrastructure

 \$24,500,000
 FY2017
 FY2018
 FY2019
 FY2020
 FY2021
 FY2022
 FY2023

 Proposed G.O. Bonds
 \$500,000
 \$6,000,000
 \$12,000,000
 \$12,000,000

