# **Report on Council Requests**

FY2019 - FY2024 Capital Improvements Budget

**REVISED December 20, 2017** 



Pursuant to Council Rule 17, this report is intended to support Council's prioritization of Councilmember requests for the FY2019-FY2024 Capital Improvements Budget.

This report incorporates Councilmember requests for projects during the FY19 request period, as well as projects added by request of Councilmembers or by Council action during the FY18 CIB process. The report includes two sets of assessments:

- An assessment by Planning Department staff of how projects align with NashvilleNext's Guiding Principles and Growth & Preservation Concept Map, as well as the Efficient Government criteria used in the Planning Commission's Capital Improvements Budget prioritization.
- Departmental assessments of requests, including cost estimates and alignment with master plans, where available.

#### **Capital projects and programs**

A capital project is one that costs more than \$50,000 with an anticipated lifespan of 10 years or more. While capital projects may require ongoing operating costs (such as staff to operate a library or maintenance at a park), operating costs themselves are not part of the capital improvements budget. Operating costs for capital projects included in the CIB are intended to provide guidance on the ultimate impact of selected projects. Operating requests are not eligible for inclusion in the CIB.

In some cases, small projects purchased or constructed in large numbers are considered to be capital projects. For example, individual fleet purchases, computers, and road striping may be too small to count as capital projects alone. However, these purchases are organized into overarching programs. In some cases, Councilmember requests are for these kinds of projects. Generally, the Planning Department recommends addressing these requests through the appropriate Department's capital program.

#### **Project numbering**

Projects in the Capital Improvements Budget receive a Project ID when they are entered into the Finance Department's budget management system. An example Project ID is "18FD0001." Each project ID has three parts:

- The first two numbers are the last two digits of the year submitted ("18" for FY18).
- The next two letters are a department code ("FD" is the Fire Department)
- The last four numbers are incremented for each project submitted ("0001" is the first project submitted by the Fire Department in FY18).

These numbers show the order projects are added to the system and do not represent a department's priority. Additionally, departments may initially add more projects than they ultimately decide to submit; therefore, these numbers may include gaps in the numbering.

Generally, once a project is submitted into the CIB, it retains its Project ID from year to year.

Projects included in the FY18 CIB retained their Project IDs, including new Councilmember requests that overlap with an existing department project.

Councilmember requests that have not yet been included in the CIB are assigned a temporary Project ID. An example temporary project ID is "19-22-12," and has three parts:

- The first two digits are the last two digits of the year submitted ("19" for FY19).
- The next two digits are the Council district requesting the project
- The last two digits are incremented for each project submitted.

A final Project ID is not assigned to each request until it is entered into Finance's budget management system.

#### **Project phasing**

The construction of some capital projects is relatively straightforward. For example, while particular sidewalk segments may be difficult to engineer or acquire property for, sidewalks generally have well understood dimensional requirements. Other projects are more complicated, and require costly advanced planning and land acquisition to determine an appropriate site.

Beginning this year, project requests will break out the costs by project phase:

- Plan/study: Projects in need of conceptual, early planning to scope land, space, and location needs.
- Land/right-of-way: Infrastructure needing additional ROW or facilities without an identified location
- **Build/purchase:** Projects with clear scopes or established cost standards.

In some cases, a plan or study is needed to develop a cost estimate for land or to construct. This is particularly the case in road redesign projects, in which a study of the travel patterns and multimodal requirements means that alternative designs are considered.

Though new to the CIB process, this is in line with past practice for Nashville for major capital projects. Funding a project for one phase does not guarantee later phases will be funded.

#### **Alignment with NashvilleNext**

Requests were assessed against the NashvilleNext Guiding Principles, Growth & Preservation Concept Map, and Capital Improvements Planning's Efficient Government factors.

#### **Guiding Principles**

Icons representing the seven Guiding Principles are shown for each request. Requests that support a Principle are shown in color; requests that partially support a Principle are shown half in color.

#### **Efficient Government**

The Capital Improvements Budget uses seven Efficient Government factors to identify how projects are using public money through coordination, implementing masters plans, or focusing on the areas of greatest need or worst condition first. Requests' Efficient Government factors are shown in list form.

#### **Growth & Preservation Concept Map**

Where possible, each request is mapped and shown in context with the Growth & Preservation Concept Map. The primary feature of the Concept Map that the request supports is shown above the map. Features include Centers and Corridors, the Green Network, and Existing Conditions.

#### **Project effectiveness**

When possible, the Planning Department estimates the service population for each request. The service population is calculated based on service standards in master plans, proximity to similar services, or similarity to existing facilities. Service populations were not estimated for projects with unclear scopes or service standards.

For major project categories (sidewalks, roads/intersections, parks), Project Effectiveness is calculated by dividing the cost of each request by its service population. Effectiveness scores are divided by thirds to report projects with a High, Medium, or Low effectiveness. These comparisons are only made within project categories and not across categories (such as comparing sidewalks to parks). In some cases, there were too few similar projects to calculate an effectiveness score.

# District 1 Leonardo

FY18 requests 5

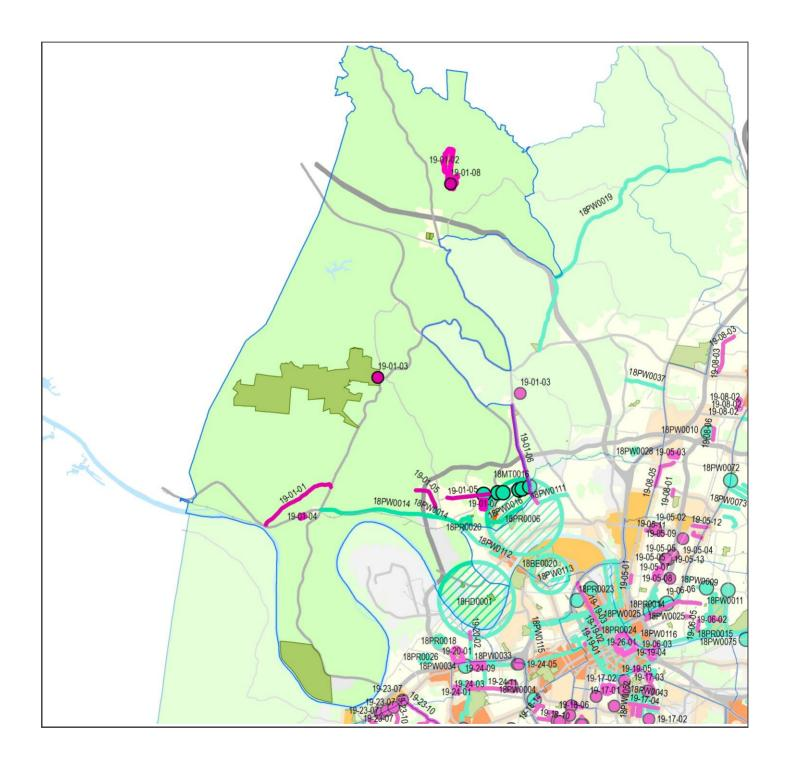
FY19 requests 8

#### **Map of Council requests**

O Council district

Request in FY18 CIB

O FY19 request



# Included in FY18 CIB District 1 | Leonardo

#### 18MT0016

Title Bus shelter on Kings Lane

#### NashvilleNext Guiding Principles





Efficient government factors

#### **Project need**

Concept Map: Existing conditions



#### **Department comments and estimates**

#### **Metro Transit Authority**

Department comment In the last year, MTA has worked with the Councilmember to prioritize a shelter in the district. The current planned location is on Clarksville Pike, for after Clarksville Widening is completed.

	Funding estimates Including FY18 estimate where available.									
Department	FY18 request	FY19	FY20	FY21	FY22	FY23	Beyond			
Metro Transit Authority	\$20,000									

#### Included in FY18 CIB **District 1 | Leonardo**

#### 18PR0020

Expansion of Mullins Park Title

NashvilleNext Guiding Principles







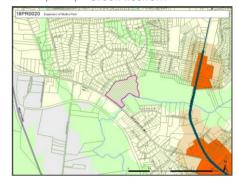


Efficient government factors

#### **Project need**

Park effectiveness Low

Concept Map: Green network



# **Department comments and estimates**

**Parks** Park

Further development contingent on completion of Clarksville Pike Road widening project. Site slated for 8 multi-Department comment

use sports fields with lighting, parking greenway trailhead and other amenities. Estimate below is for design.

#### **Funding estimates** Including FY18 estimate where available. Department FY18 request FY19 FY20 FY21 FY22 FY23 Beyond Parks \$650,000 Plan/Study

#### Included in FY18 CIB **District 1 | Leonardo**

#### 18PW0014

Title

Repave Eatons Creek from Ashland City Hwy to Old Hickory Blvd

NashvilleNext Guiding Principles









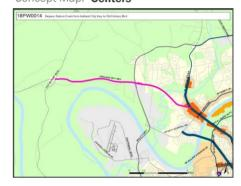
Low

Efficient government factors

#### **Condition, Project need**

Road or intersection effectiveness

Concept Map: Centers



# **Department comments and estimates**

**Public Works** Road or intersection

Department comment Re-pave road

#### **Funding estimates**

Including FY18 estimate where available.

Department FY18 request FY19 FY20 FY21 FY22 FY23 Beyond

Public Works \$650,000 \$805,000

# Included in FY18 CIB District 1 | Leonardo

#### 18PW0016

Title Sidewalks on West Hamilton form Clarksville Pike to Tucker Rd

Walk n Bike sidewalk score 78

NashvilleNext Guiding Principles











Efficient government factors

**Condition, Project need** 

Sidewalk effectiveness Low

Concept Map: Centers



# **Department comments and estimates**

Public Works Sidewalk

Department comment Design and construct sidewalk on one side.

Planning Commission

(Support)

Department comment Sidewalk project underway on West Hamilton Avenue, from Clarksville Pike to Harold Prewett Drive. (Construction

Scheduled for 2/18/2018)

**Funding estimates** 

Including FY18 estimate where available.

Department FY18 request FY19 FY20 FY21 FY22 FY23 Beyond

Public Works \$5,900,000 \$6,100,000

# Included in FY18 CIB District 1 | Leonardo

#### 18PW0026

Title Sidewalks in Cato Road from Ashland City Highway to Jordan Ridge

Drive, to serve Cumberland Elementary School

Walk n Bike sidewalk score 43

NashvilleNext Guiding Principles









Efficient government factors

#### Project need

Sidewalk effectiveness

Low

Concept Map: Existing conditions



# **Department comments and estimates**

Public Works Sidewalk

Department comment Design and construct sidewalk on one side.

#### **Funding estimates**

Including FY18 estimate where available.

Department FY18 request FY19 FY20 FY21 FY22 FY23 Beyond

Public Works \$6,000,000 \$5,180,000

# District 1 | Leonardo

#### 18PL0005

Details

Title Computer lab at Paradise Ridge Park

The nearest computer lab is at the Bordeaux Library which is 16 miles Need from the proposed location. I was thinking that we could place a trailer Efficient government factors

> at Morgan Park and open up a computer lab since we have a need, its cheap, Parks already owns the property and its cheaper than a library

Expansion | Is project in department master plan? No

Planning note Further review of water capacity by Fire Department is needed.

NashvilleNext Guiding Principles









Planning context, Project leveraging, **Project need** 

Concept Map: Green network



# **Department comments and estimates** Library (Lead) Department comment There is a new library proposed in this area at Paradise Park in the FY18 CIB submittal. Rather than just small computer lab there is a need for all library services in this area. If the Library could acquire enough property from Parks to build a small community branch in that area, this would be preferable. Water & Sewer Water (Support) Department comment Based on the proposed location, it appears that domestic water is available as well as fire flows up to 500 gpm. Public sewer is limited in the area. Depending on the size of the library, there could be constraints relative to sewer availability. And if the Fire Marshall required greater that 500 gpm fire flow, then a line extension would be necessary. Water Services anticipates the library construction project would bear the costs for any needed water/sewer infrastructure improvements associated with the project. Parks (Support) Community center Department comment Computer labs are not a typical community center program. No space available at existing center; public water infrastructure on Morgan Road does not support addition to center. Suggest that Nashville Public Library take

	Funding estimates Including FY18 estimate where available.									
Department	FY18 request	FY19	FY20	FY21	FY22	FY23	Beyond			
Library	\$5,196,000									
	Build/purchase									

# **District 1 | Leonardo**

#### 19-01-01

Repave Pecan Valley Dr Title

Description Between Ashland City Hwy and Old Hickory Blvd

Need Repaving of Pecan Valley Dr. It has not been repaved since Fulton

Details Renovation | Is project in department master plan? NO NashvilleNext Guiding Principles









Efficient government factors

#### **Project need**

Concept Map: Green network



#### **Department comments and estimates**

**Public Works** Road or intersection

Department comment Re-pave road

# **Funding estimates**

Including FY18 estimate where available.

Department FY18 request FY19 FY20 FY21 FY22 FY23 Beyond

Public Works \$415,000

# District 1 | Leonardo

#### 19-01-02

Title Expansion of Paradise Ridge Park

Description Including dog park, lights for multipurpose field and parking, gym

divider, and construct 2 additional rooms on to the current park facility. Efficient government factors

Need Expansion of Paradise Ridge Park. | Is project in department master

plan? Ukn

Add a dog park Details

Add outside lights for multipurpose field

Add additional lights in the parking area- only 1 now Add a gym divider for community meetings and classes

Place rock along the roadway to keep folks from parking on the grass

Construct 2 additional rooms on to the current park facility.

NashvilleNext Guiding Principles





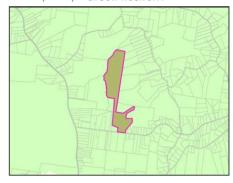




**Project need** 

Park effectiveness Low

Concept Map: Green network



# **Department comments and estimates**

**Parks** Park, Community center

Department comment Pricing provided below includes sportsfield lighting, gym divider. Note: sportsfield lighting would shift from

community use to permitted league use.

Public water infrastructure on Morgan Road does not support addition to center.

Development density does not support dog park. Periodic grass overflow parking acceptable - department has

not detected excessive damage.

#### **Funding estimates**

Including FY18 estimate where available.

Department FY18 request FY19 FY20 FY21 FY22 FY23 Beyond

Parks \$400,000

# District 1 | Leonardo

#### 19-01-03

Title Create a Whites Creek Heritage Center

Whites Creek Heritage Center. Whites Creek is on the national historic Need register and is extremely rich in history. We even have a Whites Creek

Historical Society that has been in place for years. The area is rich in

history and we need a place to showcase the history.

Details Just a room dedicated with photos and videos about the whites creek

area and its history. Expansion | Is project in department master plan?

NO

Best part is that Metro already owns the parks and the nature center at beaman park has the space to create a Whites Creek heritage

center.

NashvilleNext Guiding Principles











High

Efficient government factors

**Project leveraging, Project need** 

Community center effectiveness

Concept Map: Green network



# **Department comments and estimates**

**Parks** Community center

Department comment Plan to Play does not recommend a White's Creek Heritage Center. Historical interpretation is typically

incorporated into existing facilities. This could be part of larger natural and cultural history exhibits at Beaman

Nature Center, which is priced below.

Build/purchase

#### **Funding estimates**

Including FY18 estimate where available.

Department FY18 request **FY20** FY21 FY22 Beyond Parks \$200,000

# **District 1 | Leonardo**

#### 19-01-04

Title Scottsboro Community Club Renovation

The Scottsboro Community Club is the only center for the community in Need

> this location and is in bad need of repairs. Bells Bend, Whites Creek and Bordeaux use this facility. Renovation | Is project in department

master plan? No

Details complete re-wiring of the electrical box \$14,000.00

Updated Kitchen equip- \$20,000.00

Updated playground including handicap accessibility- \$20,000.00

Planning note The Agricultural Extension works with the Scottsboro Community Club

in an advisory capacity, but is not involved with the construction or

maintenance of the facility.

NashvilleNext Guiding Principles









Efficient government factors

#### **Project need**

#### Concept Map: Green network



#### **Department comments and estimates**

**Parks** Community center

Department comment Ineligible. Not Metro Parks property.

# **District 1 | Leonardo**

#### 19-01-05

Title Sidewalks on Kings Lane and Cato Rd

Description On Kings Lane between Clarksville Pike and Queens Lane and

sidewalk on Cato Rd in front of Cumberland Elementary.

Need We need sidewalks in Bordeaux which is USD, UZO and Minority

community

Details new sidewalks | Is project in department master plan? not sure

Walk n Bike sidewalk score 47

NashvilleNext Guiding Principles











Efficient government factors

Planning context, Project leveraging, Project need

Sidewalk effectiveness Low

Concept Map: Existing conditions



Similar proj	Similar projects included in FY18 CIB									
ProjectID	Title		Amount							
13PW0050	SIDEWALKS -	COMPLETION OF SIDEWALKS ON KINGS LANE	\$700,000							
Relationship	Similar	New request includes older project.								
18PW0003	Sidewalks on	Kings Lane from Temple Baptist Chuch to Shady Dale Rd	\$2,800,000							
Relationship	Similar	New request includes older project.								

#### **Department comments and estimates**

Public Works Sidewalk

Department comment Design and construct sidewalk on one side.

**Planning Commission** 

(Support)

Department comment Kings Lane included in the Walk n Bike Priority Sidewalk Network.

	Funding estimates Including FY18 estimate where available.										
Department	FY18 request	FY19	FY20	FY21	FY22	FY23	Beyond				
Public Works		\$6,300,000									
		Build/purchase	е								

# **District 1 | Leonardo**

#### 19-01-06

Title Pavement on Buena Vista Pike

Description From Mormons Arm Road to the intersection with Lloyd Rd

Need Buena Vista Pike is the worst road in D1

Details This needs repaving badly and its a minority district. Renovation | Is

project in department master plan? not sure

NashvilleNext Guiding Principles











Efficient government factors

#### **Condition, Project need**

Road or intersection effectiveness **Medium** 

Concept Map: Green network



# **Department comments and estimates**

Public Works Road or intersection

Department comment Re-pave road

**Funding estimates** 

Including FY18 estimate where available.

Department FY18 request FY19 FY20 FY21 FY22 FY23 Beyond

Public Works \$520,000

# **District 1 | Leonardo**

#### 19-01-07

Improvements at Timothy Park Title

Description To include picnic shed, lighting, and ballfield

Need a picnic shed, better lighting and a ball field in Timothy Park on Need

Timothy Drive in Bordeaux

New facility | Is project in department master plan? NO Details

NashvilleNext Guiding Principles











Efficient government factors

#### **Project need**

Park effectiveness Medium

Concept Map: Green network



# **Department comments and estimates**

**Parks** Park

Pricing below includes a multi-use sports field with lighting and irrigation, pavilion, site lighting, playground Department comment

resurfacing, stormwater improvements and site amenities.

#### **Funding estimates** Including FY18 estimate where available. Department FY18 request FY19 FY20 FY21 FY22 FY23 Beyond Parks \$50,000 \$700,000 Build/purchase Plan/Study

# District 2 Hastings

FY18 requests **7** 

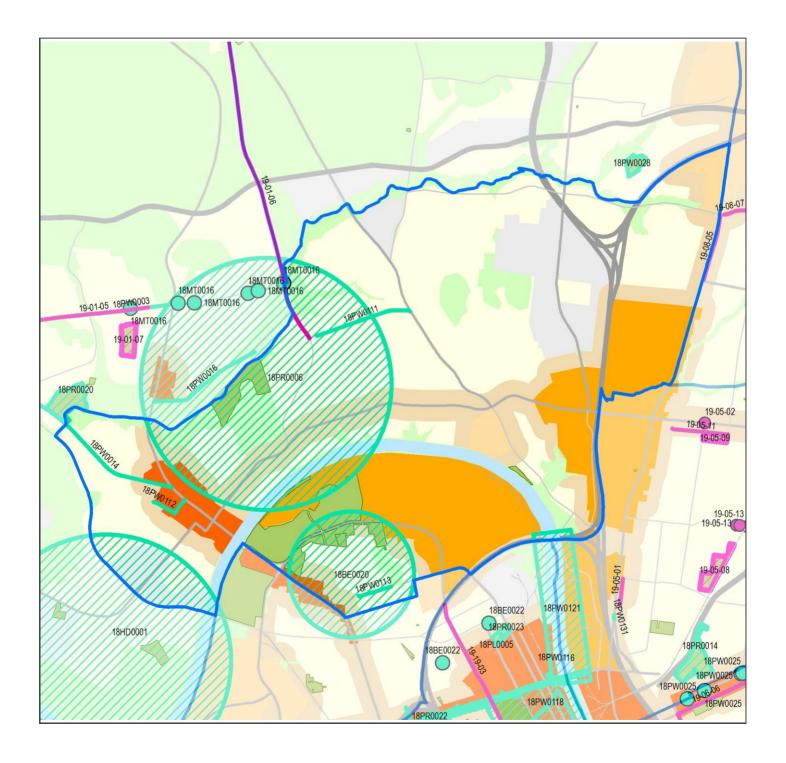
FY19 requests

# **Map of Council requests**

O Council district

O Request in FY18 CIB

O FY19 request



#### 14BE0009

Title I.T. CRESWELL MIDDLE - RENOVATION

Description I.T. Creswell Middle - Renovation

#### NashvilleNext Guiding Principles



Efficient government factors

Condition, Planning context, Project need

Concept Map: Centers



Funding esti	<b>mates</b> 3 estimate where	available.					
Department	FY18 request	FY19	FY20	FY21	FY22	FY23	Beyond
MNPS							\$29,260,000
							Build

#### 15PW0001

Title MOORMANS ARM ROAD AND WHITES CREEK PIKE TURN LANE

**IMPROVEMENTS** 

Description Turn Lane Improvements Engineering , and Construction NashvilleNext Guiding Principles









Efficient government factors

**Condition, Planning context, Project need** Road or intersection effectiveness **Medium** 

Concept Map: Existing conditions



	Funding estimates Including FY18 estimate where available.									
Department	FY18 request	FY19	FY20	FY21	FY22	FY23	Beyond			
Public Works	\$300,000									
	Build									

#### 18PW0110

Title

Sidewalks on Ashton Avenue from Clarksville Pike to John Mallette

NashvilleNext Guiding Principles









Efficient government factors

Planning context, Project need

Sidewalk effectiveness

Medium

Concept Map: Centers



# **Department comments and estimates**

Public Works Sidewalk

Department comment Design and construct sidewalk on one side.

#### **Funding estimates**

Including FY18 estimate where available.

Department FY18 request FY19 FY20 FY21 FY22 FY23 Beyond

Public Works \$650,000 \$750,000

#### 18PW0111

Title Sidewalks on one side of Moormans Arm Road from Buena Vista to

Whites Creek.

Walk n Bike sidewalk score 44

NashvilleNext Guiding Principles









Low

Efficient government factors

**Condition, Project need** 

Sidewalk effectiveness

Concept Map: Existing conditions



# **Department comments and estimates**

Public Works Sidewalk

Department comment Design and construct sidewalk on one side.

#### **Funding estimates**

Including FY18 estimate where available.

Department FY18 request FY19 FY20 FY21 FY22 FY23 Beyond

Public Works \$5,300,000 \$5,100,000

#### 18PW0112

Title Sidewalks on John Mallette Drive from Clarksville Pike to YMCA drive

aisle

Description To serve Creswell school and YMCA.

Walk n Bike sidewalk score 75

NashvilleNext Guiding Principles











Efficient government factors

#### **Condition, Project need**

Sidewalk effectiveness **High** 

Concept Map: Centers



# **Department comments and estimates**

Public Works Sidewalk

Department comment Design and construct sidewalk on one side.

**Planning Commission** 

(Support)

Department comment Sidewalk project underway on John Mallette Drive from Elizabeth Road to YMCA Entrance (Construction

Scheduled, 12/17/2017)

**Funding estimates** 

Including FY18 estimate where available.

Department FY18 request FY19 FY20 FY21 FY22 FY23 Beyond

Public Works \$2,740,000 \$365,000

#### 18PW0113

Title Sidewalks on north side of Cass Street, from 15th Avenue to 10th

Avenue North

Description To serve John Early Middle School. Some stretches have sidewalks

currently.

Walk n Bike sidewalk score 66

NashvilleNext Guiding Principles









Efficient government factors

**Condition, Project need** 

Sidewalk effectiveness Medium

Concept Map: Centers



# **Department comments and estimates**

Public Works Sidewalk

Department comment Design and construct sidewalk on one side.

#### **Funding estimates**

Including FY18 estimate where available.

Department FY18 request FY19 FY20 FY21 FY22 FY23 Beyond

Public Works \$1,500,000 \$1,700,000

#### 18PW0136

Title SIDEWALKS ON 9TH AVENUE FROM JOHN EARLY MIDDLE SCHOOL TO

**KELLOW STREET** 

Description Sidewalks on 9th Ave - From John Early Middle School to Kellow St.

> Walk n Bike sidewalk score 100

NashvilleNext Guiding Principles









Efficient government factors

**Condition, Project need** 

Concept Map: Centers



	Funding estimates Including FY18 estimate where available.									
Department	FY18 request	FY19	FY20	FY21	FY22	FY23	Beyond			
Public Works	\$500,000									

# District 3 Haywood

FY18 requests **10** 

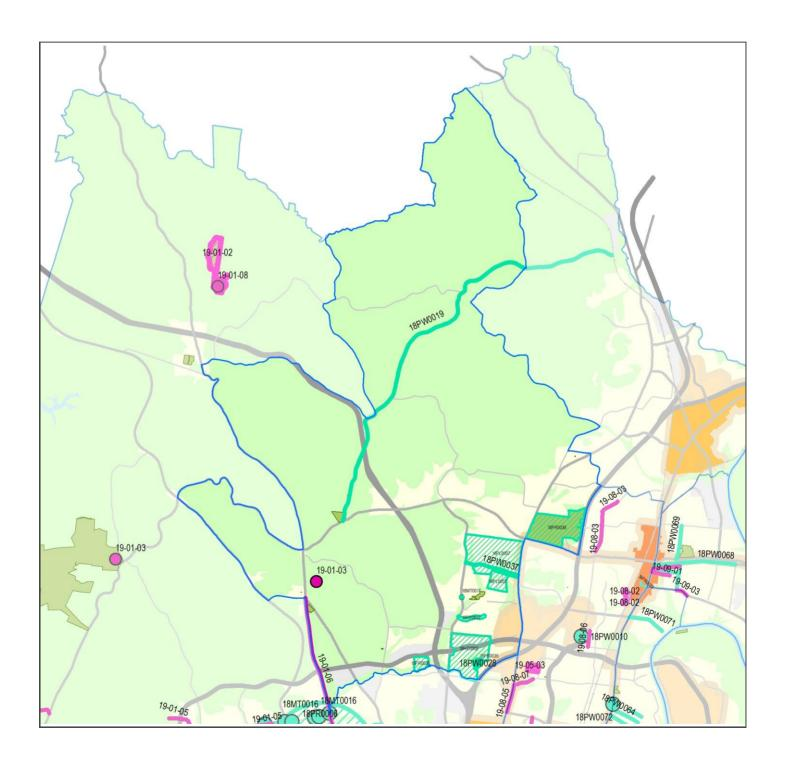
FY19 requests

# **Map of Council requests**

O Council district

Request in FY18 CIB

O FY19 request



#### 18MT0017

Title BUS SHELTER ON BRICK CHURCH PIKE AT WESTCHESTER

Description Bus Shelter on Brick Church Pike at Westchester

#### NashvilleNext Guiding Principles





Efficient government factors

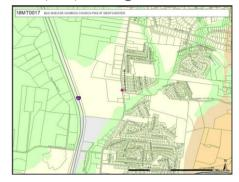




pportunity Accessibility Prosperity Neighb

#### **Project need**

#### Concept Map: Existing conditions



#### **Department comments and estimates**

# Metro Transit Authority (Lead)

Department comment

The requested stop location (Brick Church Pike and Westchester) is not currently on a transit route and does not appear to have the residential or business density to suggest an extension would be well utilized at this time. The closest stop on the closest route, the 23, is approximately a half mile away, and while that is a typically acceptable walking distance for transit stops, it is on a two lane road with no shoulder.

In order to add a stop at the requested location, MTA would have to extend service to the area and would require an increase in its annual operational budget by an estimated \$250,000 or more.

MTA suggests further discussion.

_	Funding estimates Including FY18 estimate where available.									
Department	FY18 request	FY19	FY20	FY21	FY22	FY23	Beyond			
Metro Transit Authority	\$20,000									

#### 18PL0007

Title NEW LIBRARY - SMALL SCALE LIBRARY OR COMPUTER LAB IN

**BELLSHIRE** 

Description New, Small Scale Library or Computer Lab in Bellshire

Need Young children and older adults in the area need a place to

congregate. Children need after school and summer opportunities.

Planning note Further discussion to identify an appropriate solution.

#### NashvilleNext Guiding Principles









Efficient government factors

#### **Project need**

Concept Map: Location TBD



#### **Department comments and estimates**

#### Library

Department comment Library is unclear where the cost estimate came from. Bellshire is close to the Goodlettesville branch; however,

the Bellshire branch does not have MTA service. The Library Master Plan identifies a future library near the

intersection of Dickerson and Trinity beyond the current CIB timeframe.

# Funding estimates Including FY18 estimate where available. Department FY18 request FY19 FY20 FY21 FY22 FY23 Beyond Library \$5,000,000

#### 18PR0035

Title PARKWOOD COMMUNITY CENTER - EXPANSION AND UPGRADES

Description Parkwood Community Center - Expansion and Upgrades

#### NashvilleNext Guiding Principles









Efficient government factors

# **Condition, Project need**

#### Concept Map: Existing conditions



#### **Department comments and estimates**

#### **Parks**

Department comment

Additional information is needed. Plan to Play recommends that the center remain classified as a neighborhood community center, thus no significant increase in square footage for the purpose of providing regional center-level services is recommended. That said, the center and the park would benefit from general updates, repairs and enhancements.

	Funding estimates Including FY18 estimate where available.									
Department	FY18 request	FY19	FY20	FY21	FY22	FY23	Beyond			
Parks	\$6,500,000									

#### 18PR0036

Title PARK LAND / POCKET PARK WITH PLAYGROUND AND BASKETBALL

COURT FOR THE GOLDEN VALLEY COMMUNITY

Description Park Land / Pocket Park with Playground and Basketball Court for the

Golden Valley Community

NashvilleNext Guiding Principles







Efficient government factors

**Project need** 

Concept Map: Location TBD



	Funding estimates Including FY18 estimate where available.										
Department	FY18 request	FY19	FY20	FY21	FY22	FY23	Beyond				
Parks	\$100,000										

#### 18PR0037

Title VILLAGE TRAIL POCKET PARK WITH PLAYGROUND AND BASKETBALL

**COURT** 

Description Village Trail Pocket Park with Playground and Basketball Court NashvilleNext Guiding Principles









Efficient government factors

#### **Project need**

Concept Map: Location TBD



	Funding estimates Including FY18 estimate where available.									
Department	FY18 request	FY19	FY20	FY21	FY22	FY23	Beyond			
Parks	\$100,000									

#### 18PR0038

Title NATURE CENTER IN CEDAR HILL PARK

Nature Center in Cedar Hill Park Description

#### NashvilleNext Guiding Principles









Efficient government factors

#### **Condition, Project need**

Concept Map: Existing conditions



#### **Department comments and estimates**

#### **Parks**

Department comment Further information is needed to develop scope of work.

	Funding estimates Including FY18 estimate where available.									
Department	FY18 request	FY19	FY20	FY21	FY22	FY23	Beyond			
Parks	\$2,500,000									

#### 18PW0019

Title Sidewalks on Lickton Pike

Walk n Bike sidewalk score 95

NashvilleNext Guiding Principles









Efficient government factors

**Condition, Project need** 

Sidewalk effectiveness Medium

Concept Map: Green network



# **Department comments and estimates**

Public Works Sidewalk

Department comment Limits unknown. Sidewalks along Whites Creek HS property assumed as first phase.

#### **Funding estimates**

Including FY18 estimate where available.

Department FY18 request FY19 FY20 FY21 FY22 FY23 Beyond

Public Works \$950,000

#### 18PW0028

Title Upgrade Park Wood Park and sidewalks to park

Walk n Bike sidewalk score 60

NashvilleNext Guiding Principles









Efficient government factors

Planning context, Project need

Sidewalk effectiveness Medium

Concept Map: Existing conditions



# **Department comments and estimates**

Public Works Sidewalk

Department comment Design and construct sidewalk on one side. Richmond Hill to Robwood assumed.

#### **Funding estimates**

Including FY18 estimate where available.

Department FY18 request FY19 FY20 FY21 FY22 FY23 Beyond

Public Works \$2,400,000

#### 18PW0037

Title Sidewalks on Bellshire Dr

Walk n Bike sidewalk score 65

NashvilleNext Guiding Principles











Efficient government factors

**Condition, Project need** 

Sidewalk effectiveness Low

Concept Map: Centers



# **Department comments and estimates**

Public Works Sidewalk

Department comment Design and construct sidewalk on one side.

Planning Commission

(Support)

Department comment Included in the Walk n Bike Priority Sidewalk Network.

F	un	din	g	est	in	na	ite	es	
				- 14	$\sim$				

Including FY18 estimate where available.

Department FY18 request FY19 FY20 FY21 FY22 FY23 Beyond

Public Works \$6,440,000

#### Included in FY18 CIB District 3 | Haywood

#### 96PW005

Title BRICK CHURCH PIKE

Briley Parkway SR155 To Old Hickory Boulevard-SR 45 Widen and Description

Improve

NashvilleNext Guiding Principles









Efficient government factors

**Condition, Planning context, Project need** 

Road or intersection effectiveness Low

Concept Map: Existing conditions



	Funding estimates Including FY18 estimate where available.										
Department	FY18 request	FY19	FY20	FY21	FY22	FY23	Beyond				
Public Works	\$750,000		\$2,250,000	\$3,000,000	\$3,000,000						
	Build		Build	Build	Build						

# District 4 Swope

FY18 requests 9

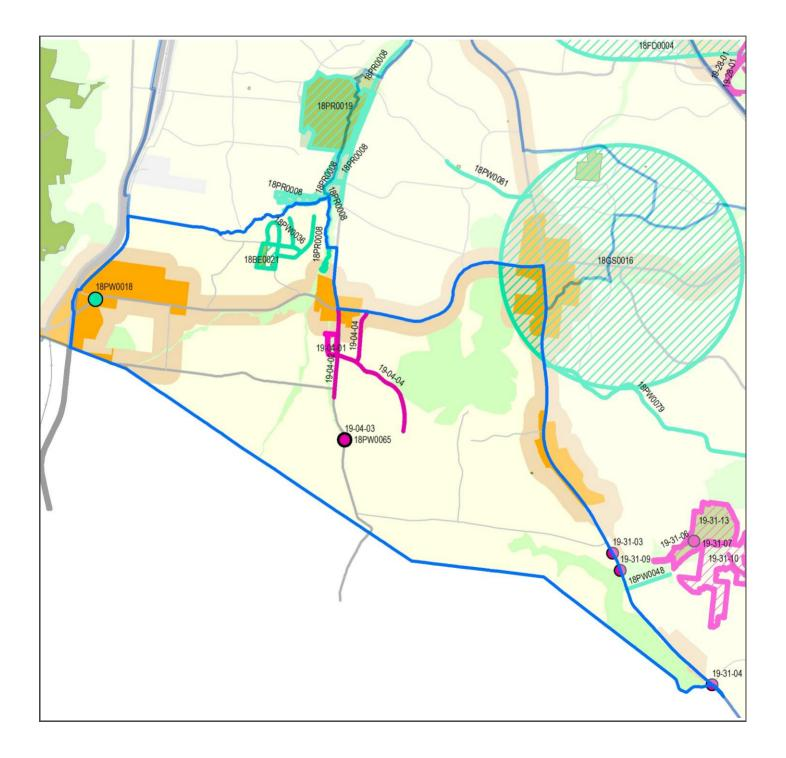
FY19 requests 4

# **Map of Council requests**

O Council district

O Request in FY18 CIB

O FY19 request



#### District 4 | Swope Included in FY18 CIB

#### 12PW0030

Title NOLENSVILLE ROAD (SR-11)

Widen from 2 to 5 lanes, OHB (SR254) to Williamson County Line Description

> Walk n Bike sidewalk score 53

NashvilleNext Guiding Principles









Efficient government factors

**Condition, Planning context, Project** need, Resource leveraging

Road or intersection effectiveness Low

Concept Map: Centers



	Funding estimates Including FY18 estimate where available.									
Department	FY18 request	FY19	FY20	FY21	FY22	FY23	Beyond			
Public Works	\$34,200,000									
	Build									

District 4 | Swope Included in FY18 CIB

#### 14BE0028

Title OVERTON CLUSTER ELEMENTARY - NEW 800 STUDENT ELEMENTARY

Overton Cluster Elementary - New 800 Student Elementary Description

NashvilleNext Guiding Principles





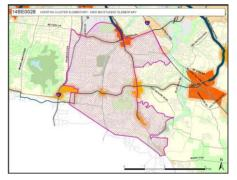




Efficient government factors

Planning context, Project need

Concept Map: Location TBD



	Funding estimates Including FY18 estimate where available.										
Department	FY18 request	FY19	FY20	FY21	FY22	FY23	Beyond				
MNPS		\$25,890,000									
		Build									

#### 14BE0031

Title OVERTON CLUSTER MIDDLE - NEW 1,000 STUDENT MIDDLE SCHOOL

Description Overton Cluster Middle - New 1,000 Student Middle School

NashvilleNext Guiding Principles









Efficient government factors

Planning context, Project need

Concept Map: Location TBD



Funding esti	<b>mates</b> 3 estimate where a	available.					
Department	FY18 request	FY19	FY20	FY21	FY22	FY23	Beyond
MNPS			\$30,450,000	1			
			Build				

#### 18BE0021

Title

Granbery Elementary expansion

#### NashvilleNext Guiding Principles











Efficient government factors

#### Condition, Planning context, Project need

#### Concept Map: Existing conditions



#### **Department comments and estimates**

#### **MNPS**

Department comment

An addition was constructed at Granbery Elementary School in 2015 which increased the size of the school to roughly an 800 student capacity. 800 students is the largest elementary school size desired by MNPS. The

school is presently 96% utilized.

A renovation is proposed for years 7 - 10.

	Funding estimates Including FY18 estimate where available.											
Department	FY18 request	FY19	FY20	FY21	FY22	FY23	Beyond					
MNPS				\$15,580,000	1							
				Build/purchas	se							

#### 18CL0001

Title COUNTY CLERK SOUTH BRANCH RENOVATION AND EXPANSION AT

SOUTH POLICE PRECINCT

Description Renovate/Expand to allow for full-service motor vehicle operations at

South Police Precinct.

NashvilleNext Guiding Principles









Efficient government factors

**Condition, Planning context, Project** leveraging, Project need

Concept Map: Existing conditions



_	Funding estimates Including FY18 estimate where available.									
Department	FY18 request	FY19	FY20	FY21	FY22	FY23	Beyond			
County Clerk	\$10,000									
	Build									

#### 18PR0019

Title

Northern trail connection to Ellington Ag greenspace

#### NashvilleNext Guiding Principles









Efficient government factors

#### **Project need**

Concept Map: Green network



#### **Department comments and estimates**

#### **Parks**

Department comment

More information needed. Direct connection from Sevenmile Creek Greenway to existing Ag Campus trails via pedestrian bridge? Planning study needed to verify feasibility of widening existing roadway bridge to

accommodate bike/ped access.

# Funding estimates Including FY18 estimate where available. Department FY18 request FY19 FY20 FY21 FY22 FY23 Beyond Parks \$20,000 Plan/Study

#### 18PW0036

Title

Buffered bike lanes between Granbery ES and Hill Road Cir, San Marcos Dr, and Wakefield Dr

#### NashvilleNext Guiding Principles









Efficient government factors

#### **Project need**

Bike facility effectiveness **Medium** 

Concept Map: Existing conditions



# **Department comments and estimates**

Public Works (Lead) Bike facility

Department comment Minor improvements.

Planning Commission

(Support)

Department comment Fairly minor project, we could likely achieve this through a traffic calming program or through the bikeway program

as a year 3/4/5 project

#### **Funding estimates**

Including FY18 estimate where available.

Department FY18 request FY19 FY20 FY21 FY22 FY23 Beyond

Public Works \$110,000 \$125,000

#### 96PW012

Title EDMONDSON PIKE - COMBINED IMPROVEMENTS

Description Edmondson Pike - Old Hickory Boulevard (State Route 254) To

Williamson County Line Engineering, Right-Of-Way, Construct

NashvilleNext Guiding Principles







Efficient government factors

Condition, Planning context, Project need

Road or intersection effectiveness

\_\_\_\_

Concept Map: Centers



	Funding estimates Including FY18 estimate where available.									
Department	FY18 request	FY19	FY20	FY21	FY22	FY23	Beyond			
Public Works	\$7,500,000	\$3,000,000								
	Build	Build								

#### 97PW060

Title CLOVERLAND DRIVE - EDMONDSON PIKE TO BRENTWOOD CITY LIMITS

Description A NEW PROJECT INITIATED BY A COUNCIL MEMBERCloverland Drive -

Edmondson Pike To Brentwood City Limits Engineering, Row, Reconstruct, Widen 3 Lane Section

NashvilleNext Guiding Principles





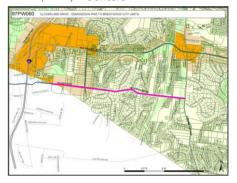


Efficient government factors

Condition, Planning context, Project need

Road or intersection effectiveness

Concept Map: Centers



	Funding estimates Including FY18 estimate where available.										
Department	FY18 request	FY19	FY20	FY21	FY22	FY23	Beyond				
Public Works	\$1,000,000	\$1,000,000		\$4,000,000		\$18,000,000	)				
	Build	Build		Build		Build					

# District 4 | Swope

#### 18PW0065

Title Intersection improvement at Edmondson Pike, Mt. Pisgah Rd, and

**Banbury Station** 

Description A traffic circle to be built on donated land.

Need The intersection of Mt. Pisgah Road and Edmondson Pike has become

very dangerous and needs to be addressed. I am proposing a traffic circle at that intersection. | Is project in department master plan?

Public Works and others are aware of this request. But it is not on any [

master plan to my knowledge.

Details A traffic circle at this intersection will 1) reduce congestion during peak

times, 2) eliminate one very dangerous curve on Edmondson Pike, 3)

permit traffic to flow much better across all roads.

NashvilleNext Guiding Principles









Efficient government factors

Condition, Project need

Road or intersection effectiveness Low

Concept Map: Existing conditions



#### **Department comments and estimates**

Public Works Road or intersection

Department comment Study to determine intersection needs, traffic patterns, area development, ROW impacts, etc.

	Funding estimates Including FY18 estimate where available.									
Department	FY18 request	FY19	FY20	FY21	FY22	FY23	Beyond			
Public Works	\$960,000	\$25,000	\$990,000							
	Build/purchase	Plan/Study	Build/purchase							

# District 4 | Swope

#### 18PW0094

Title Widen Edmondson Pike from Cloverland Dr to Old Hickory Blvd

Edmondson Pike from Cloverland to Old Hickory Blvd is a congested Need

> mess. Widening Edmondson to 4 or 5 lanes will have a dramatic affect Efficient government factors on traffic reduction, and reduce people cutting through neighborhoods Project need

around Frontier and Highlands.

Details The city would need to purchase ROW's along Edmondson. But, the

> Church owns 90% of the land required to expand Edmondson, and has agreed to work with the city to make this project a reality. The

distance is about 1 mile.

NashvilleNext Guiding Principles











Concept Map: Centers



#### Similar projects included in FY18 CIB

ProjectID Title **Amount** 

96PW012 **EDMONDSON PIKE - COMBINED IMPROVEMENTS** \$10,500,000

Relationship Similar New request is included in older project.

#### **Department comments and estimates**

**Public Works** Road or intersection

Department comment Design and construction of improved roadway.

#### **Funding estimates**

Including FY18 estimate where available.

Department FY20 FY21 FY22 FY23 FY18 request FY19 Beyond

Public Works \$10,500,000 \$4,900,000 Build/purchase Build/purchase

# District 4 | Swope

#### 19-04-01

Title Public park along Sevenmile Creek Description Public park built on donated land.

District 4 has no public park space at this time. I would like to remedy  $\frac{\text{Efficient government factors}}{\text{Efficient government factors}}$ Need

that with an 8 acre park centered in the district.

Details This park would be built on approximately 8 acres on land being

> donated to the city by the owners of a new senior living center built on the west side of 7 mile creek. They have agreed to give the land, so that a public park can be built for community use. The legislation for the center will be on second reading in November, and I see little or no negative community response. All are in favor of this project.

NashvilleNext Guiding Principles











#### Planning context, Project need

Park effectiveness High

Concept Map: Green network



#### **Department comments and estimates**

Parks (Lead) Park

Department comment Cost estimate below is for park master plan.

Water & Sewer (Aware) Stormwater

Department comment Appears to be a Metro Parks initiative.

Metro Water Services / Stormwater is aware.

# **Funding estimates**

Including FY18 estimate where available.

Department FY18 request FY20 FY21 FY22 FY23 FY19 Beyond

\$50,000 Parks

Plan/Study

# District 4 | Swope

#### 19-04-04

Title Traffic calming or bike lanes on Frontier Ln and Highlands Way

Traffic calming measures are needed in this area badly. Need

We are requesting either 1) bike lanes or 2) striping the road with Details

narrower lanes to assist in slowing vehicles down. Along entire length

of Frontier and Highlands.

NashvilleNext Guiding Principles









Efficient government factors

#### **Project need**

Road or intersection effectiveness

High

Concept Map: Centers



#### **Department comments and estimates**

**Public Works (Lead)** Road or intersection Department comment Cost for striping only.

#### **Planning Commission** (Support)

Department comment

Focus should be on analyzing for traffic calming needs. Bike lanes could be used as proposed, but this is not a

priority location for bike lanes in and of themselves.

#### **Funding estimates**

Including FY18 estimate where available.

Department FY18 request FY19 FY20 FY21 FY22 FY23 Beyond

Public Works \$75,000

# District 5 Davis, S.

FY18 requests **1** 

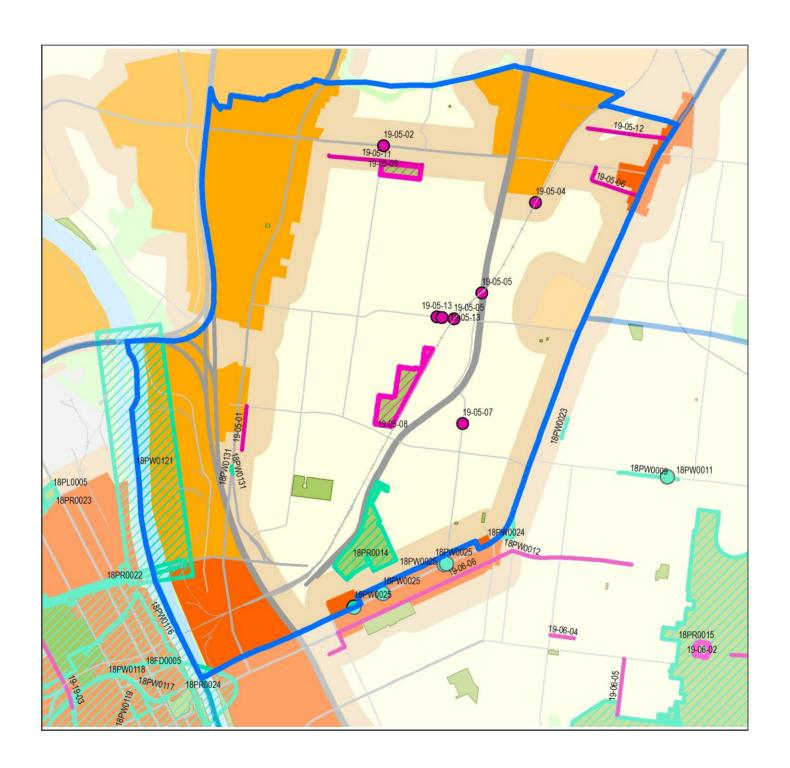
FY19 requests 12

# **Map of Council requests**

O Council district

O Request in FY18 CIB

O FY19 request



#### Included in FY18 CIB District 5 | Davis, S.

#### 18PW0131

Title

Turn lane on Dickerson Pike at US-41/US-31W split

#### NashvilleNext Guiding Principles









Efficient government factors

#### **Condition, Project need**

Road or intersection effectiveness High

Concept Map: Centers



#### **Department comments and estimates**

**Public Works** Road or intersection

Department comment Engineering study required before budget can be developed.

#### **Funding estimates**

Including FY18 estimate where available.

Department FY18 request FY20 FY21 FY22 FY23 Beyond FY19

Public Works \$15,000

Plan/Study

# District 5 | Davis, S.

#### 19-05-01

Title Storm water run off improvements at alley behind Dickerson Road

between Cleveland Street and Hancock Street

Need Alley is narrow and filled with pot holes. Lots of water settles in the

deeps.

Details 350,000 paving and storm water run off improvments. Renovation | Is

project in department master plan? not sure

NashvilleNext Guiding Principles









Efficient government factors

**Condition, Project need** 

Concept Map: Centers



#### **Department comments and estimates**

Public Works (Lead) Road or intersection

Department comment Design and struction of alleyway improvements.

Water & Sewer (Aware) Stormwater

Department comment Metro Water Services / Stormwater - There are currently no open Stormwater service requests in this vicinity and

no improvements are currently planned as it relates to Stormwater.

Appears to be a Public Works initiative.

#### **Funding estimates**

Including FY18 estimate where available.

Department FY18 request FY19 FY20 FY21 FY22 FY23 Beyond

Public Works

\$425,000 Build/purchase

# District 5 | Davis, S.

#### 19-05-02

Title Add traffic light at Trinity Lane and Lischey Ave.

Need increase traffic several new affordable and work force housing projects

coming on line. Traffic light at the corner of lischey and trinity lane. (

Help improve traffic flow and safety.

Details Traffic light | Is project in department master plan? Not sure.

Developers could help off set cost.

NashvilleNext Guiding Principles









Efficient government factors

Project need

Road or intersection effectiveness High

Concept Map: Centers



#### **Department comments and estimates**

Public Works Road or intersection

Department comment Study to determine intersection needs, traffic patterns, area development, ROW impacts, etc.

# **Funding estimates**

Including FY18 estimate where available.

Department FY18 request FY19 FY20 FY21 FY22 FY23 Beyond

Public Works \$15,000

Plan/Study

# District 5 | Davis, S.

#### 19-05-03

Title Renovate track at Maplewood High School

Need Maple wood High school has a champion ship track team. However,

there track is in disrepair.

Details Estimate cost 625,000. Renovation | Is project in department master

plan? I think school board may have requested it last yerar

NashvilleNext Guiding Principles





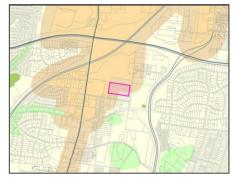




Efficient government factors

Condition, Planning context, Project need

Concept Map: Centers



#### Similar projects included in FY18 CIB

ProjectID Title Amount

13BE0018 MAPLEWOOD HIGH - RENOVATION \$54,500,000

Relationship Related HS renovation

#### **Department comments and estimates**

MNPS Renovation

Department comment A project "Maplewood High School Track & Stadium Emergency Repair" will be included in year one of the CIB

presented to the board of education. The initial repair has already begun (by scraping off the rubberized surface which was in disrepair and could have caused some ankle injuries or worse). The remainder is resurfacing the track, but because it's an old 440 YD, 6 lane track we are going to make it, like all of our other track construction

projects, a newer 8 lane 400meter track.

#### **Funding estimates**

Including FY18 estimate where available.

Department FY18 request FY19 FY20 FY21 FY22 FY23 Beyond

MNPS \$1,830,000

# District 5 | Davis, S.

#### 19-05-04

Two Quiet Zones at Delmos Ave. and Cherokee Ave. Title

Quality of life control Need

I need quite zone crossing estimate cost 300,000. Possible developer Details

assistance with this one. | Is project in department master plan? It

should be.

NashvilleNext Guiding Principles









Efficient government factors

**Project need** 

Concept Map: Centers



#### **Department comments and estimates**

**Public Works** Road or intersection

Department comment Install double gates for quiet zone.

#### **Funding estimates**

Including FY18 estimate where available.

Department FY18 request FY20 FY21 FY19 FY22 FY23 Beyond

Public Works \$325,000

# District 5 | Davis, S.

#### 19-05-05

Title Quiet zone at Douglas Ave close to Ellington Pkwy

Need Quality of life

Details 300,000 estimate cost for quiet zone Douglas rail road crossing. | Is

project in department master plan? Project requested in 2014

NashvilleNext Guiding Principles









Efficient government factors

#### Project need

Concept Map: Existing conditions



#### **Department comments and estimates**

Public Works Road or intersection

Department comment Install double gates for quiet zone.

# **Funding estimates**

Including FY18 estimate where available.

Department FY18 request FY19 FY20 FY21 FY22 FY23 Beyond

Public Works \$350,000

# District 5 | Davis, S.

#### 19-05-06

Sidewalks on Dozier Pl Title

No side walks on dozier avenue Need

500,000 for just one side of dozier avenue. New side walk | Is project Details

in department master plan? No plan so far

Walk n Bike sidewalk score 67 NashvilleNext Guiding Principles











Efficient government factors

Planning context, Project need

Sidewalk effectiveness Medium

Concept Map: Centers



#### **Department comments and estimates**

**Public Works** Sidewalk

Department comment Design and construct sidewalk on one side.

Funding estimates

Including FY18 estimate where available.

FY20 Department FY18 request FY21 FY22 FY23 FY19 Beyond

Public Works \$1,780,000

# District 5 | Davis, S.

#### 19-05-07

Intersection improvement (crosswalk) at McFerrin Ave. and Seymour Title

Need side walk need

already approved. Side walk was approved and funded last cycle | Is Details

project in department master plan? It should be

NashvilleNext Guiding Principles











Efficient government factors

#### **Project need**

Concept Map: Existing conditions



#### **Department comments and estimates**

**Public Works** Road or intersection

Department comment Minor striping improvements.

# **Funding estimates**

Including FY18 estimate where available.

Department FY18 request FY19 FY20 FY21 FY22 FY23 Beyond

Public Works \$5,000

# District 5 | Davis, S.

#### 19-05-08

Title Improvements at Cleveland Park

Description Add dog park with water fountain

Need Dog Park / Dog run with water fountain needed

Details Plenty of space violable. Expansion | Is project in department master

plan? No they are not

NashvilleNext Guiding Principles









ods Education Environmen

Efficient government factors

**Project need** 

Park effectiveness Medium

Concept Map: Existing conditions



_	Funding estimates Including FY18 estimate where available.										
Department	FY18 request	FY19	FY20	FY21	FY22	FY23	Beyond				
Parks		\$750,000									
		Build/purchase									

# District 5 | Davis, S.

#### 19-05-09

Title Improvements at Tom Joy Park

Description To include picnic area and water fountain

Need Water fountain picnic tables at Joy Park.

Details Water Fountain/ picnic benches. Renovation | Is project in department

master plan? Parks/Water

NashvilleNext Guiding Principles









Efficient government factors

Project need

Park effectiveness High

Concept Map: Centers



	Funding estimates Including FY18 estimate where available.										
Department	FY18 request	FY19	FY20	FY21	FY22	FY23	Beyond				
Parks		\$15,000									
		Build/purchase	е								

# District 5 | Davis, S.

#### 19-05-11

Title Sidewalk on Edwin St From Meridian St to Jones Ave

Description From Meridian St to Jones Ave

No side walks at all. Lots of children and parents walking to Tom Joy Need

head start.

possible developer currently building potential cost sharing 1.3 million. Details

sidewalk project | Is project in department master plan? Not at this

time

Walk n Bike sidewalk score 70 NashvilleNext Guiding Principles











Low

Efficient government factors

**Planning context, Project need** 

Sidewalk effectiveness

Concept Map: Centers



#### **Department comments and estimates**

**Public Works** Sidewalk

Department comment Design and construct sidewalk on one side.

**Funding estimates** 

Including FY18 estimate where available.

Department FY18 request FY19 FY20 FY21 FY22 FY23 Beyond

Public Works \$3,960,000

# District 5 | Davis, S.

#### 19-05-12

Title Sidewalk on Elvira Ave

Description Between Galatin Pike and Keeling Ave

Need lots of new houses. Need side walk on at least one side of the street.

Great walk able neighborhood potential

Details 1.2million Dollars. Plenty of new residents paying property taxes. New

Side Walk | Is project in department master plan? No it is not

Walk n Bike sidewalk score 100

NashvilleNext Guiding Principles











Efficient government factors

**Planning context, Project need** 

Sidewalk effectiveness Medium

Concept Map: Centers



#### **Department comments and estimates**

Public Works Sidewalk

Department comment Design and construct sidewalk on one side.

**Planning Commission** 

(Support)

Department comment Included in the Walk n Bike Priority Sidewalk Network.

**Funding estimates** 

Including FY18 estimate where available.

Department FY18 request FY19 FY20 FY21 FY22 FY23 Beyond

Public Works \$2,100,000

# District 5 | Davis, S.

#### 19-05-13

Title Add traffic light at Douglas Ave. and Montgomery Ave.

Need traffic calming needed. Intersection getting extremely busy. Traffic light

may be needed

Details Traffic light | Is project in department master plan? Not at this time

NashvilleNext Guiding Principles









Efficient government factors

# Project need

Road or intersection effectiveness **Medium** 

Concept Map: Existing conditions



# **Department comments and estimates**

Public Works Road or intersection

Department comment Study to determine intersection needs, traffic patterns, area development, ROW impacts, etc. (Offset intersection)

# Funding estimates

Including FY18 estimate where available.

Department FY18 request FY19 FY20 FY21 FY22 FY23 Beyond

Public Works \$20,000

Plan/Study

# District 6 Withers

FY18 requests 14

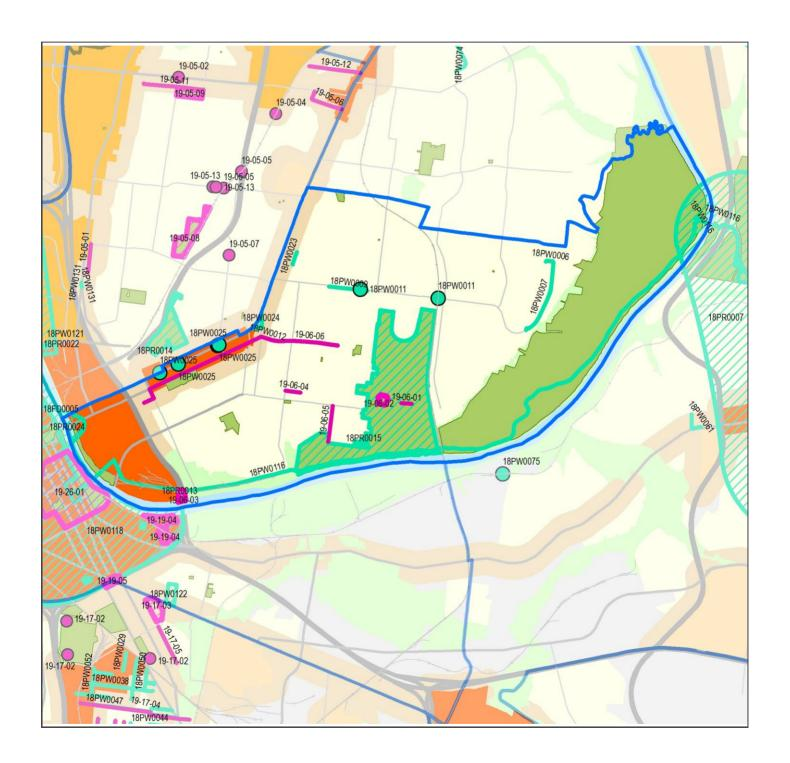
FY19 requests 6

# **Map of Council requests**

O Council district

Request in FY18 CIB

O FY19 request



#### 18PR0014

Title Add soccer field to Douglas Park

NashvilleNext Guiding Principles









Accessibility Prosperity Neighborhoods Education Environm

Efficient government factors

Project need

Park effectiveness

Medium

Concept Map: Centers



#### **Department comments and estimates**

Parks Park

# Funding estimates Including FY18 estimate where available. Department FY18 request FY19 FY20 FY21 FY22 FY23 Beyond Parks \$50,000 \$750,000 Plan/Study Build/purchase

#### 18PR0015

Title Road paving in Shelby Park

NashvilleNext Guiding Principles









Efficient government factors

**Condition, Project need** 

Concept Map: Green network



	Funding estimates Including FY18 estimate where available.									
Department	FY18 request	FY19	FY20	FY21	FY22	FY23	Beyond			
Parks	\$1,300,000	\$1,400,000								
		Build/purchase								

#### 18PW0006

Title Completion of sidewalks on Rosebank Ave (south side) from Meadow

Rose to Eastland

Walk n Bike sidewalk score 40

NashvilleNext Guiding Principles









Efficient government factors

**Condition, Project need** 

Sidewalk effectiveness **High** 

Concept Map: Existing conditions



#### **Department comments and estimates**

Public Works Sidewalk

Department comment Design and construct sidewalk on one side.

#### **Funding estimates**

Including FY18 estimate where available.

Department FY18 request FY19 FY20 FY21 FY22 FY23 Beyond

Public Works \$380,000 \$315,000

#### 18PW0007

Completion of Eastland Ave sidewalks in Rosebank to connect to new Title

trailhead at East Greenway Park

Walk n Bike sidewalk score 40 NashvilleNext Guiding Principles









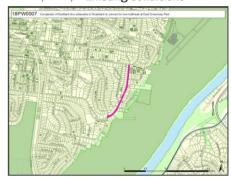
Efficient government factors

Condition, Planning context, Project need

Sidewalk effectiveness

Low

Concept Map: Existing conditions



# **Department comments and estimates**

**Public Works** Sidewalk

Department comment Design and construct sidewalk on one side.

**Funding estimates** 

Including FY18 estimate where available.

Department FY18 request FY20 FY21 FY22 FY23 Beyond FY19

Public Works \$3,600,000 \$3,600,000

#### 18PW0009

Title Sidewalks on Eastland from 16th-Chapel (south side)

NashvilleNext Guiding Principles









Efficient government factors

**Condition, Project need** 

Sidewalk effectiveness Medium

Concept Map: Existing conditions



#### **Department comments and estimates**

Public Works Sidewalk

Department comment Design and construct sidewalk on one side.

Planning Commission

(Support)

Department comment Sidewalk project underway on Eastland Avenue from North 16th Street to Setliff Place. (In Design)

Funding estimates Including FY18 estimate where available.							
Department	FY18 request	FY19	FY20	FY21	FY22	FY23	Beyond
Public Works	\$2,300,000	\$2,210,000					
		Build/purchase					

#### 18PW0011

Title

Maintain/ improve two bridges on Eastland at Walden (east and west)

NashvilleNext Guiding Principles









Efficient government factors

#### **Condition, Project need**

Road or intersection effectiveness **Medium** 

Concept Map: Existing conditions



#### **Department comments and estimates**

Public Works Road or intersection

Department comment Bridge rehab.

# **Funding estimates**

Including FY18 estimate where available.

Department FY18 request FY19 FY20 FY21 FY22 FY23 Beyond

Public Works \$750,000 \$750,000

#### 18PW0012

Title

Decorative lighting on Woodland from 11th to 12th

#### NashvilleNext Guiding Principles









Efficient government factors

# Project need



	Funding estimates Including FY18 estimate where available.									
Department	FY18 request	FY19	FY20	FY21	FY22	FY23	Beyond			
Public Works	\$140,000	\$150,000								
	Build/purchase									

#### 18PW0023

Sidewalks on N 12th St. from Seymour to terminus Title

> 77 Walk n Bike sidewalk score

NashvilleNext Guiding Principles









Efficient government factors

**Condition, Project need** 

Sidewalk effectiveness High

Concept Map: Centers



# **Department comments and estimates**

**Public Works** Sidewalk

Department comment Design and construct sidewalk on one side.

**Funding estimates** 

Including FY18 estimate where available.

Department FY18 request FY19 FY20 FY21 FY22 FY23 Beyond

Public Works \$620,000 \$510,000

#### 18PW0024

Title Realign Civic Oval at 11th/ Main/ Gallatin

#### NashvilleNext Guiding Principles











Concept Map: Centers



# **Department comments and estimates**

Public Works Road or intersection

Department comment Study to determine intersection needs, traffic patterns, area development, ROW impacts, etc. However, study is

premature in light of LRT advancement and is recommended to be removed from CIB.

# Funding estimates Including FY18 estimate where available. Department FY18 request FY19 FY20 FY21 FY22 FY23 Beyond Public Works \$2,500,000

#### 18PW0025

Title

Traffic signal/crosswalk replacement/improvements at 7th/Main, McFerrin/Main, and 6th/Main intersections

NashvilleNext Guiding Principles









Efficient government factors

Planning context, Project need

Road or intersection effectiveness High

Concept Map: Centers



## **Department comments and estimates**

**Public Works** Road or intersection

Department comment Engineering stuy of needs at 6th St. Signal improvements at 7th St and at McFerrin were completed Fall 2017.

#### **Funding estimates** Including FY18 estimate where available. Department FY18 request FY19 FY20 FY21 FY22 FY23 Beyond Public Works \$990,000 \$15,000 Plan/Study

18PW0137

Title SIDEWALKS ON SEYMOUR AVE (SOUTH SIDE) - FROM N. 12TH ST TO N.

14TH ST

Sidewalks on Seymour Avenue (South Side) - From N. 12th Street to N. Efficient government factors Description

14th Street

Walk n Bike sidewalk score 85 NashvilleNext Guiding Principles









**Condition, Project need** 



	Funding estimates Including FY18 estimate where available.								
Department Public Works	FY18 request \$461,400	FY19	FY20	FY21	FY22	FY23	Beyond		

#### 18PW0138

Title SIDEWALKS ON ORDWAY PLACE - FROM N. 16TH ST TO LAKEHURST

**AVE** 

Description Sidewalks on Ordway Place - From N. 16th Street to Lakehurst Avenue

> Walk n Bike sidewalk score 69

NashvilleNext Guiding Principles









Efficient government factors

**Condition, Project need** 

Concept Map: Existing conditions



	Funding estimates Including FY18 estimate where available.								
Department Public Works	FY18 request \$1,426,300	FY19	FY20	FY21	FY22	FY23	Beyond		

#### 18PW0139

Title SIDEWALKS ON GARTLAND AVE - FROM N. 16TH ST TO N. 17TH ST

Sidewalks on Gartland Ave - From N. 16th Street to N. 17th Street Description

> Walk n Bike sidewalk score 70

NashvilleNext Guiding Principles









Efficient government factors

**Condition, Project need** 

Concept Map: Existing conditions



	Funding estimates Including FY18 estimate where available.									
Department	FY18 request	FY19	FY20	FY21	FY22	FY23	Beyond			
Public Works	\$548,200									

#### 18PW0141

Title SIDEWALKS ON S. 19TH ST - FROM SHELBY AVE TO ITS TERMINUS

Sidewalks on S. 19th Street - From Shelby Ave to its Terminus Description

#### NashvilleNext Guiding Principles







Efficient government factors

Planning context, Project need

Concept Map: Existing conditions



	Funding estimates Including FY18 estimate where available.									
Department	FY18 request	FY19	FY20	FY21	FY22	FY23	Beyond			
Public Works	\$946,300									

# **District 6 | Withers**

#### 18PR0013

Title Cayce Landing boat ramp to replace Shelby Park boat ramp

Description Cayce Landing on Davidson Street under I-24 Silliman Evans Bridge

Cayce Landing boat ramp to replace Shelby Park boat ramp. New Need

facility | Is project in department master plan? Yes. 2011 Riverfront

Park Schematic Design Plans

Details This item was previously submitted. The deterioration of the Shelby

> Park boat ramp has limited usability for boat access to the river from that point in the park. That area of Shelby Park is also highly congested. These factors elevate the priority of constructing Cayce Landing for motorized boat access to leave Shelby Park Boat Ramp

available for non-motorized boat access.

NashvilleNext Guiding Principles









High

Efficient government factors

#### **Project need**

Park effectiveness

Concept Map: Green network



## **Department comments and estimates**

**Parks** Park

Scope of project outdated; needs to be re-evaluated and priced. Estimate below is for planning.

#### **Funding estimates** Including FY18 estimate where available. Department FY18 request FY19 FY20 FY21 FY22 FY23 Beyond \$200,000 Parks \$50,000 Build/purchase Plan/Study

# **District 6 | Withers**

#### 19-06-01

Title Construct boardwalk at northern end of Lake Sevier

Description Project to separate pedestrian traffic around Lake Sevier in Shelby

Park from narrow roadways that cars and bikes share.

Need Boardwalk at northern end of Lake Sevier in Shelby Park. New facility |

Is project in department master plan? Yes. Shelby Park Master Plan.

Details Boardwalk to separate pedestrian traffic around Lake Sevier from

narrow roadways that cars and bikes share. This particular area is congested and conflicts between cars and pedestrians are highly

probable.

NashvilleNext Guiding Principles









Efficient government factors

#### **Project need**

Park effectiveness

High

Concept Map: Green network



## **Department comments and estimates**

Parks Park

Department comment Note that vehicular bridge in this location is structurally deficient and needs to be replaced. Add \$350,000 to

include these repairs.

# Funding estimates Including FY18 estimate where available. Department FY18 request FY19 FY20 FY21 FY22 FY23 Beyond Parks \$50,000 \$350,000 Plan/Study Build/purchase

# **District 6 | Withers**

#### 19-06-02

Title Renovate Shelby Dog Park

Description Total rebuild of Shelby Dog Park to separate small and large dog parks.

Need The current dog park configuration does not meet the needs of large

and small dogs to share the space. | Is project in department master

plan? Yes. Shelby Park Master Plan.

Details The Shelby Dog Park receives a high level of usage from neighbors

throughout East Nashville. The current dog park configuration does not meet the needs of large and small dogs to share the space.

NashvilleNext Guiding Principles









High

Efficient government factors

Project need

Park effectiveness

Concept Map: Green network



_	Funding estimates Including FY18 estimate where available.								
Department	FY18 request	FY19	FY20	FY21	FY22	FY23	Beyond		
Parks		\$750,000							
		Build/purchase							

# **District 6 | Withers**

#### 19-06-04

Title Separate combined sewer systems along 1400 block of Boscobel

Recurring flooding due to combined storm water and sewer system in Need East Nashville. Presently homeowners in the 1400 block of Boscobel

are applying for flood mitigation buyout grants. Deconflicting the sewer systems would solve the EPA issue as well as limit need to purchase and demolish homes and maintain them as a barely-usable

park space in the middle of Lockeland Springs.

Details Deconflict combined sewer systems. New facility | Is project in

department master plan? Yes - Metro Water Services

NashvilleNext Guiding Principles









Efficient government factors

Planning context, Project need

Concept Map: Existing conditions



#### **Department comments and estimates**

Water & Sewer Sewer, Stormwater

Department comment

Separation of the combined system is only warranted where indicate below. Other combined sewer lines appear to be adequate and therefore do not warrant replacement at this time. The Stormwater improvement project is to reduce the potential of flooding of the property located at 318 South15th Street by collecting Stormwater runoff prior to flowing down Alley #736 and separate a portion of the combined system. The alley will also be improved to more efficiently capture the Stormwater. Additionally, this project minimizes the Boscobel Street runoff from entering the front yards of 1517 and 1519 Boscobel Street by increasing the capacity of the channel behind the houses and minimize flooding of the crawlspaces. This project also includes the purchasing the property at 1415 Boscobel St (approved by Metro Council on 11/07/17) where the combined system surcharges in high rain events and floods the property. Total project cost is \$2,050,400.

Funding estimates Including FY18 estimate where available.										
Department	FY18 request	FY19	719 FY20 FY21 FY22 FY23 Beyond							
Water & Sewer		\$2,050,400								
	Build/purchase									

# **District 6 | Withers**

#### 19-06-05

Title Sidewalk on S 17th Street

Description From 17th/Shelby 4-way stop sign and bus stop to Vinnylinks Golf

Course and Shelby Park picnic shelters.

Need Pedestrian safety and access to Shelby Park Vinny Links. New facility

Is project in department master plan? No

Details Request sidewalk connection along S 17th Street to connect from

17th/Shelby 4-way stop sign and bus stop to Vinnylinks Golf Course

and Shelby Park picnic shelters.

Walk n Bike sidewalk score 40

NashvilleNext Guiding Principles







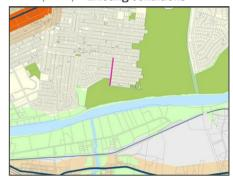


Efficient government factors

Planning context, Project need

Sidewalk effectiveness Medium

Concept Map: Existing conditions



#### Similar projects included in FY18 CIB

ProjectID Title \_\_\_\_\_ Amount

18PW0140 SIDEWALKS ON S. 17TH ST - FROM SHELBY AVE TO THE VINNY LINKS GOLF COURSE \$1,271,300

Relationship Similar

#### **Department comments and estimates**

Public Works Sidewalk

Department comment Design and construct sidewalk on one side.

**Funding estimates** 

Including FY18 estimate where available.

Department FY18 request FY19 FY20 FY21 FY22 FY23 Beyond

Public Works \$950,000

# **District 6 | Withers**

#### 19-06-06

Title Neighborhood greenway on Woodland Street Description From S 4th Street vicinity to S 17th Street.

Need Request Neighborhood Greenway installation to promote bicycle and

> pedestrian safety while sharing the road along Woodland Street from S 4th Street area to Lockeland Design Center elementary school. New

facility | Is project in department master plan? Yes - WalkNBike

The current proposal for a protected bike lane between Downtown and Details

> East Nashville runs along Woodland Street up to about 4th Street, at which point a connector is proposed to link the protected bike lane over land that is currently TDOT ROW to the existing S 4th Street bike lanes. This proposal would extend the bike facility in the form of a Neighborhood Greenway from this connection all the way through Five Points to S 17th Street in order to reach Lockeland Design Center

elementary school.

NashvilleNext Guiding Principles











High

Efficient government factors

Planning context, Project need

Bike facility effectiveness

Concept Map: Centers



Department comments and estimates
-----------------------------------

**Public Works (Lead)** Bike facility

Department comment Engineering study required before budget can be developed.

**Planning Commission** (Support)

Department comment Currently slated as a bike project for year 2-although as minor protect bike lanes, not a neighborway

(neighborhood greenway). We have begun conversations with CM, so assuming y2 bikeway funding, this could be

completed 2018-19.

**Funding estimates** 

Including FY18 estimate where available.

FY18 request FY19 FY20 FY21 FY22 FY23 Beyond Department

Public Works \$30,000

Plan/Study

# District 7 Davis, A.

FY18 requests 5

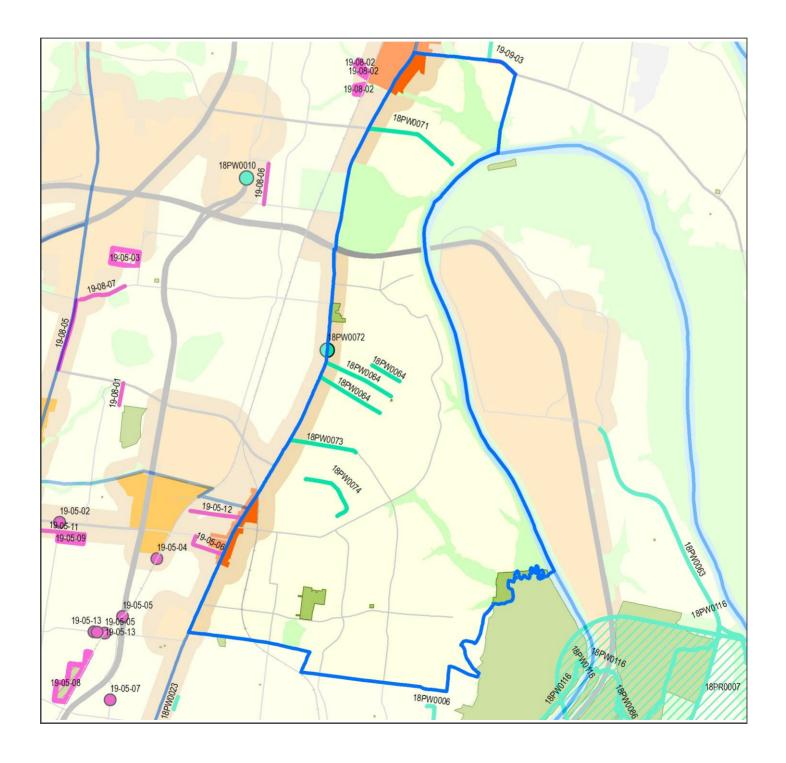
FY19 requests

# **Map of Council requests**

O Council district

O Request in FY18 CIB

O FY19 request



# Included in FY18 CIB District 7 | Davis, A.

#### 18PW0064

Title Sidewalks around Dan Mills Elementary School: Riverwood, Greenland,

McAlpine; from Gallatin to Kennedy

Walk n Bike sidewalk score 99

NashvilleNext Guiding Principles









Efficient government factors

**Condition, Project need** 

Sidewalk effectiveness

Low

Concept Map: Centers



## **Department comments and estimates**

Public Works Sidewalk

Department comment Design and construct sidewalk on one side.

#### **Funding estimates**

Including FY18 estimate where available.

Department FY18 request FY19 FY20 FY21 FY22 FY23 Beyond

Public Works \$7,900,000 \$9,350,000

#### Included in FY18 CIB District 7 | Davis, A.

#### 18PW0071

Title

Sidewalks on East Due West, from Gallatin to Fernbank Ave

NashvilleNext Guiding Principles











Efficient government factors

#### Planning context, Project need

Sidewalk effectiveness

Low

Concept Map: Centers



## **Department comments and estimates**

**Public Works** 

Sidewalk

Department comment

Design and construct sidewalk on one side.

**Planning Commission** 

(Support)

Department comment Included in the Walk n Bike Priority Sidewalk Network.

Fundin	g esti	mates
CHI CHILL	E COL	IIIatos

Including FY18 estimate where available.

FY18 request FY20 FY21 FY22 FY23 Beyond Department

Public Works \$3,400,000 \$4,600,000

# Included in FY18 CIB District 7 | Davis, A.

#### 18PW0072

Title Improve Intersection at Gallatin and Riverwood

NashvilleNext Guiding Principles









Efficient government factors

Condition, Planning context, Project need

Road or intersection effectiveness High

Concept Map: Centers



## **Department comments and estimates**

Public Works Road or intersection

Department comment Study to determine intersection needs, traffic patterns, area development, ROW impacts, etc. (May be premature

in light of LRT advancement)

# Funding estimates Including FY18 estimate where available. Department FY18 request FY19 FY20 FY21 FY22 FY23 Beyond Public Works \$270,000 \$15,000 Plan/Study

#### Included in FY18 CIB District 7 | Davis, A.

#### 18PW0073

Sidewalk on Stratford Ave between Kennedy and Gallatin Title

> 59 Walk n Bike sidewalk score

NashvilleNext Guiding Principles









Efficient government factors

**Condition, Project need** 

Sidewalk effectiveness Medium

Concept Map: Centers



## **Department comments and estimates**

**Public Works** Sidewalk

Department comment Design and construct sidewalk on one side.

**Planning Commission** 

(Support)

Department comment Sidewalk project underway on Stratford Avenue from Oxford Stree to Kennedy Avenue. (In Design)

Including FY18 estimate where available.

FY18 request FY20 FY21 FY22 FY23 Beyond Department

Public Works \$3,200,000 \$2,800,000

#### Included in FY18 CIB District 7 | Davis, A.

#### 18PW0074

Sidewalks from 2324 Riverside to Greenfield Avenue at Katherine St Title

> Walk n Bike sidewalk score 57

NashvilleNext Guiding Principles







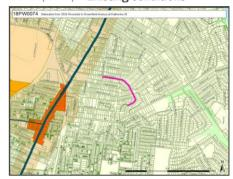


Efficient government factors

**Condition, Project need** 

Sidewalk effectiveness Medium

Concept Map: Existing conditions



## **Department comments and estimates**

**Public Works** Sidewalk

Department comment Design and construct sidewalk on one side.

#### **Funding estimates**

Including FY18 estimate where available.

Department FY18 request FY20 FY21 FY22 FY23 FY19 Beyond

Public Works \$1,500,000 \$2,860,000

# District 8 VanReece

FY18 requests 4

FY19 requests 6

# **Map of Council requests**

O Council district

Request in FY18 CIB

O FY19 request



#### Included in FY18 CIB **District 8 | VanReece**

#### 06PW0010

Description

NashvilleNext Guiding Principles

DUE WEST AVENUE AT GALLATIN ROAD INTERSECTION IMPROVEMENTS (2) Title Intersection Work -Add Approach Lanes and widen on both sides along

Due West

Efficient government factors

## Planning context, Project need

Road or intersection effectiveness **Medium** 



Funding estimates Including FY18 estimate where available.									
Department	FY18 request	FY19	FY20	FY21	FY22	FY23	Beyond		
Public Works				\$1,500,000	)				
				Build					

# Included in FY18 CIB District 8 | VanReece

#### 11PW0016

Title SIDEWALKS - DICKERSON ROAD: DOUGLAS TO I-65

Description Sidewalks - Dickerson Road: Douglas to I-65. Engineering and

Construction

NashvilleNext Guiding Principles









Efficient government factors

Planning context, Project need

Sidewalk effectiveness

Low



	Funding estimates Including FY18 estimate where available.									
Department	FY18 request	FY19	FY20	FY21	FY22	FY23	Beyond			
Public Works	\$1,200,000	\$1,000,000	\$3,200,000	\$3,200,000	\$3,300,000					
	Build	Build	Build	Build	Build					

#### Included in FY18 CIB **District 8 | VanReece**

#### 18PR0039

Title NEW PARK ON STATION CAMP BLVD - PLANNING, DESIGN AND

CONSTRUCTION

Description New Park on Station Camp Blvd - Planning, Design and Construction NashvilleNext Guiding Principles









Efficient government factors

#### **Project need**



Funding estimates Including FY18 estimate where available.							
Department	FY18 request	FY19	FY20	FY21	FY22	FY23	Beyond
Parks	\$2,500,000	\$375,000	\$2,500,000				
		Plan/Study	Build/purchase				

# Included in FY18 CIB District 8 | VanReece

#### 18PW0010

Title Traffic signal, calming, and restriping at Cheron, Briarville, and

Ellington.

Description Include traffic calming for cars exiting the Parkway to warn them

approaching red lights.

Need Housing and employment growth added at this busy intersection,

including cars exiting Elligton Parkway. CM would like to include traffic

calming for cars exiting the Parkway to warn them approaching red

lights.

NashvilleNext Guiding Principles









Efficient government factors

#### **Condition, Project need**

Road or intersection effectiveness **Medium** 

Concept Map: Centers



## **Department comments and estimates**

Public Works Road or intersection

Department comment Study to determine treatments for speed transition from Ellignton Pkwy

# **Funding estimates**

Including FY18 estimate where available.

Department FY18 request FY19 FY20 FY21 FY22 FY23 Beyond

Public Works \$900,000 \$30,000

Plan/Study

# District 8 | VanReece

#### 19-08-01

Title Oakwood Ave Road extension

Description Road extension at Oakland Ave from dead end to Hart Ln at Jere

Baxter Middle School

Need There is need of connectivity from E Trinity Ln to Hart Ln via Oakwood

Avenue. This area is in the southern portion of the Trail-Oriented Develop Plan. As this time, if you were to go to Oakwood Park ( currently under redevelopment) or if you were needing to access the neighborhoods along Ellington Parkway, you would have to drive to Trinity Lane and then drive back North down Oakwood Ave. to access.

When having neighborhood meetings about Oakwood Park it came to our attention that middle school students were cutting through the property and climbing down the hill to avoid walking all the way around

to get to Hart.

Details Based on the topography, it is need to do the study plan first.

Plan/Study

NashvilleNext Guiding Principles











Low

Efficient government factors

**Project need** 

Road or intersection effectiveness

Concept Map: Existing conditions



#### **Department comments and estimates**

**Public Works** Road or intersection

Department comment Study to determine purpose and need for connection. May be bike/ped connection only.

#### **Funding estimates** Including FY18 estimate where available. FY18 request FY21 Department FY19 FY20 FY22 FY23 Beyond Public Works \$25,000

# **District 8 | VanReece**

#### 19-08-02

Establish a pocket park at Gibson Dr. and Chadwell Dr. Title

Description Land is available from FEMA buyouts at Gibson and Chadwell.

Need Pocket Park in Neighborhood

Large area of Gibson and Chadwell cleared by Metro Water from FEMA Details

buyouts. The pocket park can provide a flood land.

Planning note Buyout properties are separated by roads. Recommend consideration

for community gardening.

NashvilleNext Guiding Principles





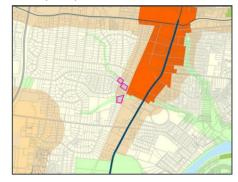




Efficient government factors

#### **Project need**

Concept Map: Green network



#### **Department comments and estimates**

**Parks** Park

Department comment Plan to Play recommends against pocket parks (<3 acres) in the T3 Transect.

# District 8 | VanReece

#### 19-08-03

Title Sidewalks on North Graycroft from Old Hickory Blvd to Hamblen Rd

Description Evaluate need to improve stormwater ditches on North Graycroft and

East Campbell to construct sidewalks

Need Because of current stormwater ditches, neighbors are not able to walk.

It is a need to evaluate the stormwater infrastructure in order to

replace the existing ditch drainage.

Details The neighborhood is not walkable because of stormwater ditches

Walk n Bike sidewalk score 11

NashvilleNext Guiding Principles











Efficient government factors

Planning context

Sidewalk effectiveness Low

Concept Map: Centers



## **Department comments and estimates**

Public Works (Lead) Sidewalk

Department comment Design and construct sidewalk on one side.

Water & Sewer (Aware) Stormwater

Department comment This is a Public Works initiative.

Metro Water Services / Stormwater - There are currently no open Stormwater service requests in this vicinity and no improvements are currently planned as it relates to Stormwater. However, drainage improvements would be

necessary as part of this sidewalk project and included in Public Works estimate and construction.

Metro Water Services / Stormwater is aware.

#### **Funding estimates**

Including FY18 estimate where available.

Department FY18 request FY19 FY20 FY21 FY22 FY23 Beyond

Public Works \$7,150,000

# **District 8 | VanReece**

#### 19-08-05

Title Sidewalks on Dickerson Pike

Description From Broadmoor Dr to Hart Ln

Need Walking access to the School at Broadmoor Dr.

Walk n Bike sidewalk score 100

NashvilleNext Guiding Principles











Efficient government factors

**Planning context, Project need** 

Sidewalk effectiveness Low

Concept Map: Centers



#### Similar projects included in FY18 CIB

ProjectID Title Amount

11PW0016 SIDEWALKS - DICKERSON ROAD: DOUGLAS TO I-65 \$11,900,000

Relationship Similar New request is part of existing project.

#### **Department comments and estimates**

Public Works Sidewalk

Department comment Design and construct sidewalk on one side.

**Planning Commission** 

(Support)

Department comment Included in the Walk n Bike Priority Sidewalk Network.

#### **Funding estimates**

Including FY18 estimate where available.

Department FY18 request FY19 FY20 FY21 FY22 FY23 Beyond

Public Works \$6,000,000

# **District 8 | VanReece**

#### 19-08-06

Title Road improvement on Lewis Rd from Oakland Dr. to Walton Ln.

Description Build Lewis Rd to an urban standard

Need This road needs to be plated/Paved and maintained.

Planning note This is a private road. Per Public Works, it does not meet the

conditions for Metro to accept ownership.

NashvilleNext Guiding Principles







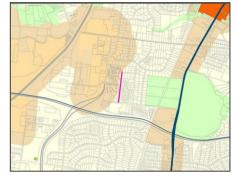




Efficient government factors

**Condition, Project need** 

Concept Map: Centers



#### **Department comments and estimates**

Public Works Road or intersection

Department comment Per ordinance this road would not presently qualify for consideration of acceptance by metro.

In order for a road to qualify it must be a minimum of 22 feet paved width and be in good condition. This road is currently mostly gravel and 8-12 in width. It is incumbent upon the owners to bring the road up to standards

# **District 8 | VanReece**

19-08-07

Title Sidewalks on Broadmoor Ave from Dickerson Pike to Ellington Parkway

Description Fill the sidewalks gap at Broadmoor Ave from Dickerson Pike to

Ellington Parkway

Need Some of the area has a sidewalk, some does not. This goes to

Maplewood High and several new homes coming to the area.

Walk n Bike sidewalk score 93

NashvilleNext Guiding Principles











Low

Efficient government factors

Planning context, Project need

Sidewalk effectiveness

Concept Map: Centers



## **Department comments and estimates**

Public Works Sidewalk

Department comment Design and construct sidewalk on one side.

**Funding estimates** 

Including FY18 estimate where available.

Department FY18 request FY19 FY20 FY21 FY22 FY23 Beyond

Public Works \$3,300,000

# District 9 Pridemore

FY18 requests 3

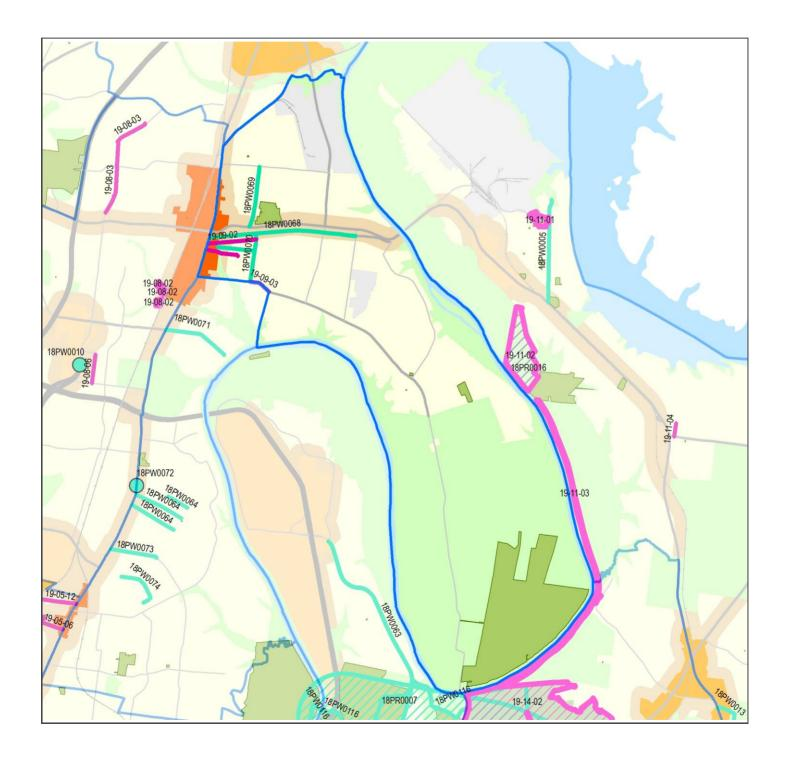
FY19 requests 3

# **Map of Council requests**

O Council district

O Request in FY18 CIB

O FY19 request



# Included in FY18 CIB

# **District 9 | Pridemore**

#### 18PW0068

Title Sidewalks on East Old Hickory Boulevard to Larkin Springs Rd

Walk n Bike sidewalk score 49

NashvilleNext Guiding Principles









Efficient government factors

**Condition, Project need** 

Sidewalk effectiveness Low

Concept Map: Centers



## **Department comments and estimates**

Public Works Sidewalk

Department comment Design and construct sidewalk on one side.

**Funding estimates** 

Including FY18 estimate where available.

Department FY18 request FY19 FY20 FY21 FY22 FY23 Beyond

Public Works \$8,200,000 \$10,700,000

# Included in FY18 CIB

# **District 9 | Pridemore**

#### 18PW0069

Title Delaware Ave sidewalks and street lights from SR45 to Anderson

Walk n Bike sidewalk score 54

NashvilleNext Guiding Principles







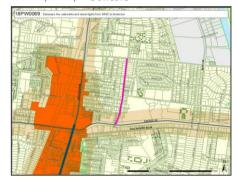


Efficient government factors

**Condition, Project need** 

Sidewalk effectiveness **Medium** 

Concept Map: Centers



## **Department comments and estimates**

Public Works Sidewalk

Department comment Design and construct sidewalk on one side.

**Funding estimates** 

Including FY18 estimate where available.

Department FY18 request FY19 FY20 FY21 FY22 FY23 Beyond

Public Works \$1,600,000 \$3,840,000

# Included in FY18 CIB

# **District 9 | Pridemore**

#### 18PW0070

Title Forest Park Rd. improvement: sidewalks/pavement/ street light

Walk n Bike sidewalk score 45

NashvilleNext Guiding Principles











Efficient government factors

**Condition, Project need** 

Sidewalk effectiveness **Medium** 

Concept Map: Centers



# **Department comments and estimates**

Public Works Road or intersection, Sidewalk

Department comment Design and construction of improved roadway.

Planning Commission

(Support)

Department comment Sidewalk project underway on Forest Park Road from Neelsy Bend Road to Lexington Garden Apartments. (In

Design)

# **Funding estimates**

Including FY18 estimate where available.

Department FY18 request FY19 FY20 FY21 FY22 FY23 Beyond

Public Works \$2,900,000 \$3,600,000

# **District 9 | Pridemore**

#### 19-09-01

Title Sidewalk and paving on the Hickory St

Description Between Idlewild and Gallatin Rd

Need This project is needed for several reasons. Safety of pedestrians,

vehicles on the roadway and residents living in the area. It is also part

of the new redistricted USD.

NashvilleNext Guiding Principles











Efficient government factors

Condition, Planning context, Project need

Sidewalk effectiveness

Medium

Concept Map: Centers



## **Department comments and estimates**

Public Works Road or intersection, Sidewalk

Department comment Design and construction of improved roadway.

Planning Commission

(Support)

**Funding estimates** 

Including FY18 estimate where available.

Department FY18 request FY19 FY20 FY21 FY22 FY23 Beyond

Public Works \$1,850,000

## District 9 | Pridemore

#### 19-09-02

Title Sidewalk and paving on Maple St

Description From Forest Park Rd to Gallatin Rd

Need This project is needed for several reasons. Safety of pedestrians,

vehicles on the roadway and residents living in the area. It is also part

of the new redistricted USD.

Walk n Bike sidewalk score 66

NashvilleNext Guiding Principles











Medium

Efficient government factors

Condition, Planning context, Project need

Sidewalk effectiveness

Concept Map: Centers



#### Similar projects included in FY18 CIB

ProjectID Title Amount

18PW0057 Sidewalks and streetlights on Maple and Elm to Gallatin \$4,600,000

Relationship Similar Older project is sidewalks and streetlights

#### **Department comments and estimates**

Public Works Road or intersection, Sidewalk

Department comment Design and construction of improved roadway.

#### **Funding estimates**

Including FY18 estimate where available.

Department FY18 request FY19 FY20 FY21 FY22 FY23 Beyond

Public Works \$2,900,000

## **District 9 | Pridemore**

#### 19-09-03

Title Sidewalk on Neelys Bend Rd

Description From Forest Park east to Idlewild Dr

Need This project is needed for several reasons. Safety of pedestrians,

vehicles on the roadway and residents living in the area. It is also part

of the new redistricted USD.

Walk n Bike sidewalk score 57 NashvilleNext Guiding Principles









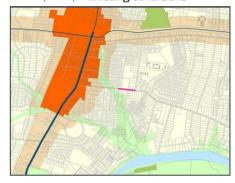


Efficient government factors

**Planning context, Project need** 

Sidewalk effectiveness Medium

Concept Map: Existing conditions



## **Department comments and estimates**

**Public Works** Sidewalk

Department comment Design and construct sidewalk on one side.

**Funding estimates** 

Including FY18 estimate where available.

Department FY18 request FY21 FY19 FY20 FY22 FY23 Beyond

Public Works \$1,100,000

# District 10 Pardue

FY18 requests **1** 

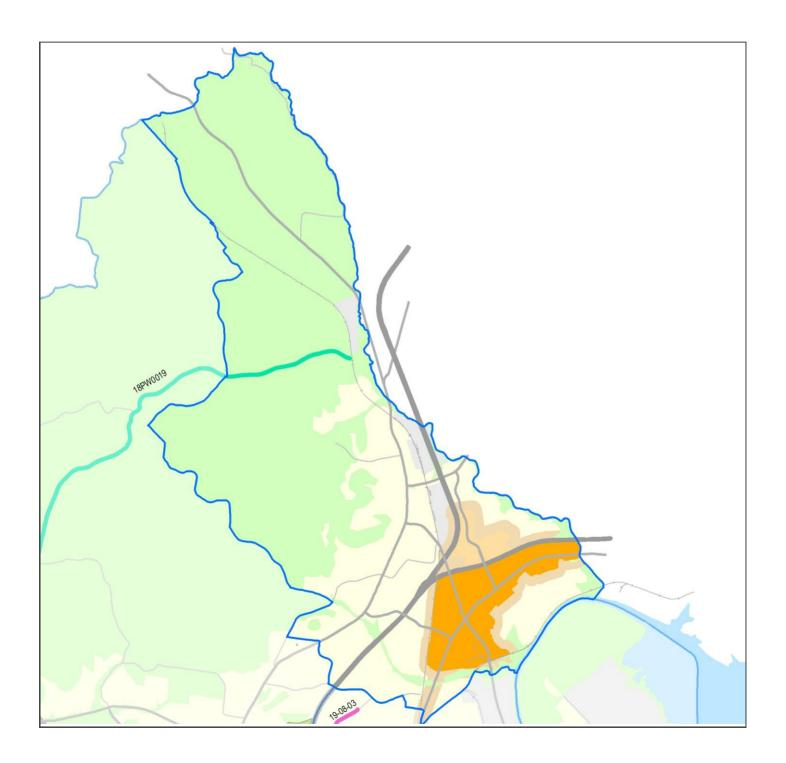
FY19 requests

# **Map of Council requests**

O Council district

Request in FY18 CIB

O FY19 request



## Included in FY18 CIB District 10 | Pardue

#### 16PW0006

Title GALLATIN PIKE STREETSCAPE IN RIVERGATE AREA

Description From Alta Loma Road to Liberty Lane - sidewalks, signals, pedestrian

signals and crosswalks.

NashvilleNext Guiding Principles









Efficient government factors

Planning context, Project need, Resource leveraging

Sidewalk effectiveness

Low



Funding esti	<b>mates</b> 3 estimate where a	available.					
Department	FY18 request	FY19	FY20	FY21	FY22	FY23	Beyond
Public Works	\$5,383,300						
	Build						

# District 11 Hagar

FY18 requests 2

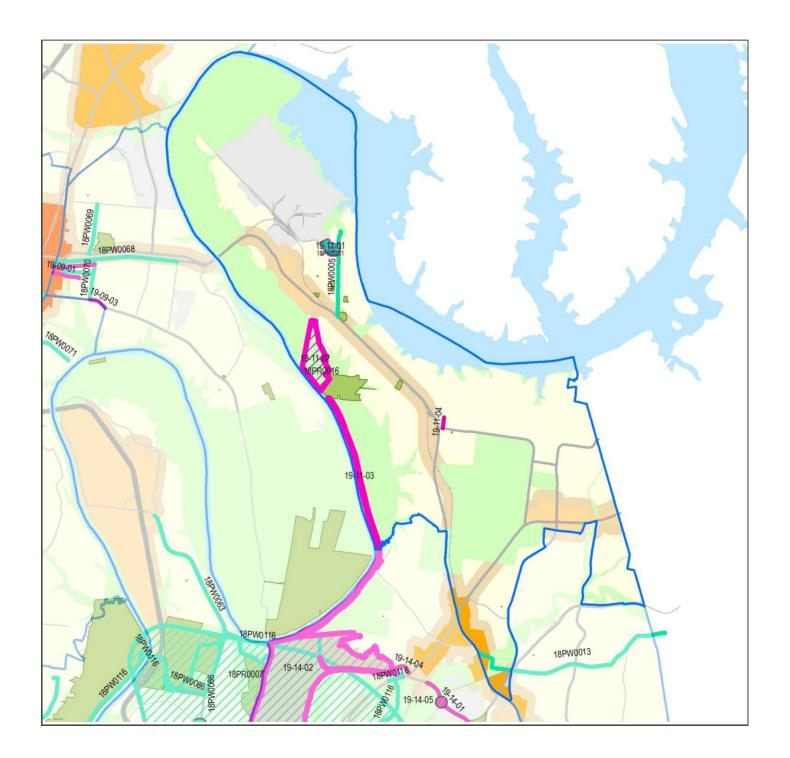
FY19 requests 4

## **Map of Council requests**

O Council district

O Request in FY18 CIB

O FY19 request



Included in FY18 CIB District 11 | Hagar

#### 17PW0007

Title BANNER POLES ON HADLEY AVE FOR THE CENTENNIAL CELEBRATION

OF OLD HICKORY VILLAGE.

Description BANNER POLES ON HADLEY AVE FOR THE CENTENNIAL CELEBRATION

OF OLD HICKORY VILLAGE.

NashvilleNext Guiding Principles







Efficient government factors

**Project need** 



	Funding estimates Including FY18 estimate where available.									
Department	FY18 request	FY19	FY20	FY21	FY22	FY23	Beyond			
Public Works	\$20,000									
	Build									

District 11 | Hagar Included in FY18 CIB

#### 18PW0005

Title

Banner poles on Hadley Ave for centennial celebration

NashvilleNext Guiding Principles









Efficient government factors

#### **Project need**

Concept Map: Existing conditions



	Funding estimates Including FY18 estimate where available.									
Department	FY18 request	FY19	FY20	FY21	FY22	FY23	Beyond			
Public Works	\$140,000	\$150,000								
		Build/purchase								

## District 11 | Hagar

#### 18PR0016

Title Add primitive pathways to Nacorata property

Need Additional funding for 18PR0016 - Needs additional \$515,000 to

complete funding to the Nacorata property.

Details 110 acre property; approx. 1/2 mile in length

NashvilleNext Guiding Principles







Efficient government factors

Project need

Park effectiveness Medium

Concept Map: Green network



## **Department comments and estimates**

Parks Park

Department comment Estimated project development costs include ped bridge, primitive trails with wayfinding signage and a small walk

up neighborhood access at Riverway Dr.

#### **Funding estimates** Including FY18 estimate where available. Department FY18 request FY19 FY20 FY21 FY22 FY23 Beyond Parks \$1,000,000 \$50,000 \$650,000 Build/purchase Plan/Study Build/purchase

## District 11 | Hagar

#### 18PR0017

Title Greenway completion between Crooked Branch Park with Stones River

Greenway

Greenway completion between Crooked Branch Park with Stones River Efficient government factors Description

Greenway

Will connect Crooked Branch Park with Stones River Greenway. Need

Details Need additional funding and move up in CIB to FY19. NashvilleNext Guiding Principles











High

Planning context, Project need

Greenway effectiveness

Concept Map: Green network



## **Department comments and estimates**

**Parks** Greenway

Department comment This project represents part of the long range vision for the Cumberland River Greenway. A detailed route analysis

that identifies opportunities and constraints including necessary property acquisitions and costs is required.

**Funding estimates** 

Including FY18 estimate where available.

Department FY18 request FY19 FY20 FY21 FY22 FY23 Beyond

Parks \$25,000 Plan/Study

## District 11 | Hagar

#### 18PR0031

Title Old Hickory Community Center Renovation

Need Renovations due to fact that the building does not currently comply

with ADA standards and building needs serious renovations or

complete new structure.

of \$7 million

NashvilleNext Guiding Principles







Efficient government factors

Planning context, Project leveraging, Project need

Concept Map: Green network



## **Department comments and estimates**

Parks Community center

Department comment Preliminary design funding allocated in FY18. This will result in a cost estimate for final design and construction

available in spring 2018.

Funding estinated including FY18	<b>mates</b> 3 estimate where a	available.					
Department	FY18 request	FY19	FY20	FY21	FY22	FY23	Beyond
Parks	\$5,000,000						
	Build/purchase						

## District 11 | Hagar

#### 19-11-04

Title Widen and repave Old Old Hickory Blvd

Description Between Montchanin Road and Shute Lane east of Brandywine Village

Court. May require ROW acquisition for widening of street

Need Paving the eastern portion of Old Old Hickory Blvd. between

Montchanin Road and Shute Lane will alleviate traffic on the residential Brandywine Drive as the Brandywine Village Court

continues to develop with offices.

Details Approximately 730 linear feet of ROW. Is project in department master

plan? No

NashvilleNext Guiding Principles









Efficient government factors

**Project need** 

Concept Map: Existing conditions



## **Department comments and estimates**

Public Works Road or intersection

Department comment Engineering study required before budget can be developed.

## **Funding estimates**

Including FY18 estimate where available.

Department FY18 request FY19 FY20 FY21 FY22 FY23 Beyond

Public Works \$20,000

Plan/Study

# District 12 Glover

FY18 requests 2

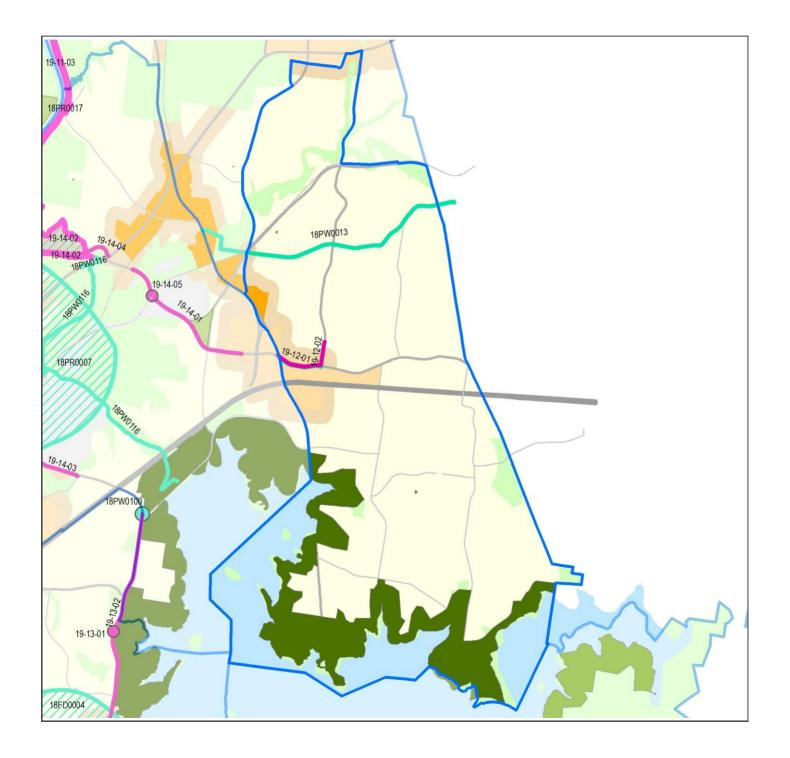
FY19 requests 2

## **Map of Council requests**

O Council district

O Request in FY18 CIB

O FY19 request



#### Included in FY18 CIB District 12 | Glover

#### 18PW0013

Sidewalks on Old Lebanon Dirt Rd Title

> Walk n Bike sidewalk score 44

NashvilleNext Guiding Principles









Efficient government factors

**Condition, Project need** 

Sidewalk effectiveness Low

Concept Map: Centers



## **Department comments and estimates**

**Public Works** Sidewalk

Department comment Design and construct sidewalk on one side.

#### **Funding estimates**

Including FY18 estimate where available.

Department FY18 request FY19 FY20 FY21 FY22 FY23 Beyond

Public Works \$12,600,000

Included in FY18 CIB District 12 | Glover

#### 72PW210B2

Title CENTRAL PIKE - COMBINED IMPROVEMENTS

Description Stoner Creek to Old Hickory Blvd-SR45. Engineering, Right-Of-Way,

Reconstruct and Widen. Phases Include New Bridge Over Stoner

Creek, and Intersection Improvements

NashvilleNext Guiding Principles







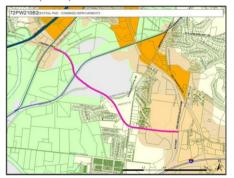


Low

Efficient government factors

Condition, Planning context, Project leveraging, Project need, Regional collaboration

Road or intersection effectiveness



Funding estimates Including FY18 estimate where available.										
Department	FY18 request	FY19	FY20	FY21	FY22	FY23	Beyond			
Public Works	\$2,000,000									
	Build									

## District 12 | Glover

#### 19-12-01

Title Construct sidewalks on Central Pike

Description From Old Hickory Blvd to Tulip Grove

Need Lack of safety for walkers

Details Sidewalks. New facility | Is project in department master plan? Not

certain

NashvilleNext Guiding Principles









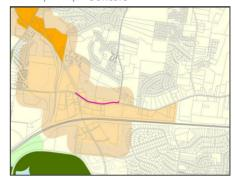


Efficient government factors

Planning context, Project need

Sidewalk effectiveness Medium

Concept Map: Centers



#### Similar projects included in FY18 CIB

ProjectIDTitleAmount18PW0022Sidewalks on Central Pike from Old Hickory Boulevard to Tulip Grove Road\$2,900,000

Relationship Similar

**Department comments and estimates** 

Public Works Sidewalk

Department comment Design and construct sidewalk on one side.

**Planning Commission** 

(Support)

Department comment Included in the Walk n Bike Priority Sidewalk Network.

**Funding estimates** 

Including FY18 estimate where available.

Department FY18 request FY19 FY20 FY21 FY22 FY23 Beyond

Public Works \$2,800,000

## District 12 | Glover

19-12-02

Title Construct sidewalks on Tulip Grove

Description From Margaret Robertson Apartments to Central Pike

Need Lack of safety for walkers

Walk n Bike sidewalk score 45

NashvilleNext Guiding Principles









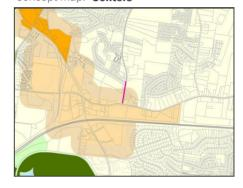


Efficient government factors

Planning context, Project need

Sidewalk effectiveness High

Concept Map: Centers



## **Department comments and estimates**

Public Works Sidewalk

Department comment Design and construct sidewalk on one side.

**Funding estimates** 

Including FY18 estimate where available.

Department FY18 request FY19 FY20 FY21 FY22 FY23 Beyond

Public Works \$880,000

# District 13 Huezo

FY18 requests 6

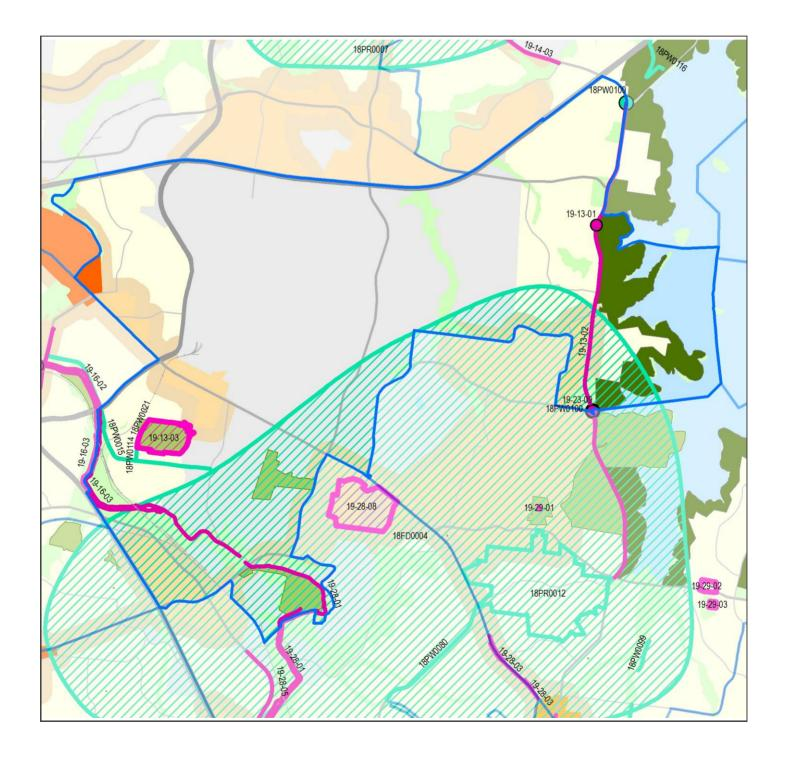
FY19 requests 3

## **Map of Council requests**

O Council district

O Request in FY18 CIB

O FY19 request



#### 12PW0028

Title BELL ROAD

Description Widen existing 2-lane roadway to provide a center turn lane. From

Anderson Road to I40E.

NashvilleNext Guiding Principles





Efficient government factors

Condition, Planning context, Project need

Road or intersection effectiveness



	Funding estimates Including FY18 estimate where available.										
Department	FY18 request	FY19	FY20	FY21	FY22	FY23	Beyond				
Public Works			\$8,000,000								
			Build								

#### 18CL0001

Title COUNTY CLERK SOUTH BRANCH RENOVATION AND EXPANSION AT

SOUTH POLICE PRECINCT

Description Renovate/Expand to allow for full-service motor vehicle operations at

South Police Precinct.

NashvilleNext Guiding Principles









Efficient government factors

Condition, Planning context, Project leveraging, Project need

Concept Map: Existing conditions



_	Funding estimates Including FY18 estimate where available.									
Department	FY18 request	FY19	FY20	FY21	FY22	FY23	Beyond			
County Clerk	\$10,000									
	Build									

#### 18FD0004

Title Add Fire hall in Bell Rd. area

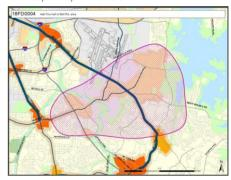
#### NashvilleNext Guiding Principles



Efficient government factors

#### Planning context, Project need

Concept Map: Location TBD



#### **Department comments and estimates**

#### **Fire Department**

Department comment We submitted a request for a new station in the area area for FY 20. We have not identified land for this project.

We also included a new station in the Southeast part of the county for FY20, as well as a new station in Bellshire

for FY22, and a new station in the southwest portion of the county in FY23.

# Funding estimates Including FY18 estimate where available. Department FY18 request FY19 FY20 FY21 FY22 FY23 Beyond Fire Department \$5,000,000 \$5,000,000 Build/purchase

#### 18PW0015

Title Sidewalks on Currey Rd from Finley Dr to McGavock Pk

Walk n Bike sidewalk score 71

NashvilleNext Guiding Principles







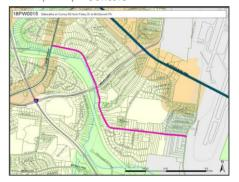


Efficient government factors

**Condition, Project need** 

Sidewalk effectiveness Medium

Concept Map: Centers



## **Department comments and estimates**

Public Works Sidewalk

Department comment Design and construct sidewalk on one side.

**Funding estimates** 

Including FY18 estimate where available.

Department FY18 request FY19 FY20 FY21 FY22 FY23 Beyond

Public Works \$2,400,000

#### 18PW0021

Title Sidewalks on McGavock Pike by Seven Oaks Park

Walk n Bike sidewalk score 65

NashvilleNext Guiding Principles









Efficient government factors

**Condition, Project need** 

Sidewalk effectiveness **High** 

Concept Map:



## **Department comments and estimates**

Public Works Sidewalk

Department comment Design and construct sidewalk on one side.

#### **Funding estimates**

Including FY18 estimate where available.

Department FY18 request FY19 FY20 FY21 FY22 FY23 Beyond

Public Works \$2,400,000 \$825,000

#### 18PW0114

Sidewalks on McGavock Pk from Currey Rd to Seven Oaks Park Title

> 64 Walk n Bike sidewalk score

NashvilleNext Guiding Principles





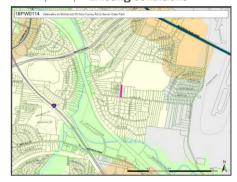


Efficient government factors

**Condition, Project need** 

Sidewalk effectiveness Medium

Concept Map: Existing conditions



## **Department comments and estimates**

**Public Works** Sidewalk

Department comment Design and construct sidewalk on one side.

**Funding estimates** 

Including FY18 estimate where available.

Department FY18 request FY19 FY20 FY21 FY22 FY23 Beyond

Public Works \$640,000 \$825,000

## District 13 | Huezo

#### 19-13-01

Title Add left turn lane off Bell Rd. onto Reelfoot Dr.

Description Add left turn lane at Bell Rd. and Reelfoot Dr. intersection.

Bell Rd is a 2 lane highway that has experienced a tremendous Need

> increase in traffic. We desperately need a left turn lane off Bell Rd for the safety of the residents. When people stopped to turn left off Bell Rd onto Reelfoot Dr people go around them on the shoulder which not Concept Map: Existing conditions only causing an extensive traffic jam but is very dangerous. Sometimes other motorist don't even slow down or stop, they just go around on the

shoulder. The is a major safety issue and there is also a bus stop

located right there.

Left hand turn Lane off Bell Rd onto Reelfoot Dr. The left turn lane Details

needs to be on Bell Rd. to the Reelfoot Dr.

NashvilleNext Guiding Principles











Efficient government factors

**Project need** 

Road or intersection effectiveness **Medium** 



_	Funding estimates Including FY18 estimate where available.										
Department	FY18 request	FY19	FY20	FY21	FY22	FY23	Beyond				
Public Works		\$500,000									
		Build/purchase									

## District 13 | Huezo

#### 19-13-02

Title Widen Bell Rd. from Blackwood Dr to Smith Springs Rd

Description Widen Bell Road from Stewarts Ferry Pike at Blackwood Dr to Smith

Springs Rd

Need Widening of Bell Rd from 2-lane to a 4-lane roadway from Stewarts

Ferry Pike at Blackwood Dr to Smith Springs Rd

Details Widen from 2 lanes to 4 lanes.

NashvilleNext Guiding Principles









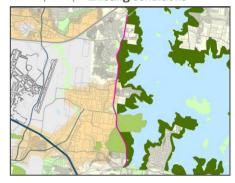
Efficient government factors

Project need

Road or intersection effectiveness

ss **Low** 

Concept Map: Existing conditions



#### Similar projects included in FY18 CIB

ProjectID Title Amount

01PW005 BELL ROAD - I-40E INTERCHANGE TO SMITH SPRINGS RD \$9,600,000

Relationship Similar Bell Road - I-40E To Smith Springs Rd - Engineering, Right-of-Way, and

Reconstruction

#### **Department comments and estimates**

Public Works Road or intersection

Department comment Widen to 4 lanes with additional left turn lanes at appropriate locations. Includes one multi-use sidepath.

#### **Funding estimates**

Including FY18 estimate where available.

Department FY18 request FY19 FY20 FY21 FY22 FY23 Beyond

Public Works \$30,000,000

Build/purchase

Page 129

## District 13 | Huezo

#### 19-13-03

Title Seven Oaks Park and tennis court renovation

Description Seven Oaks Park renovation, adding parking, lighting for more safety,

and tennis court renovation.

We need additional parking beside the playground so that people in Need

wheelchairs, with strollers or small kids can access the playground in a Park effectiveness safe and secure way. We also need additional lighting for safety. The tennis Courts are in desperate need of some renovating so that they

can be used safely.

NashvilleNext Guiding Principles









Efficient government factors

**Project need** 

High



_	Funding estimates Including FY18 estimate where available.										
Department	FY18 request	FY19	FY20	FY21	FY22	FY23	Beyond				
Parks		\$250,000									
		Build/purchase									

# District 14 Rhoten

FY18 requests 3

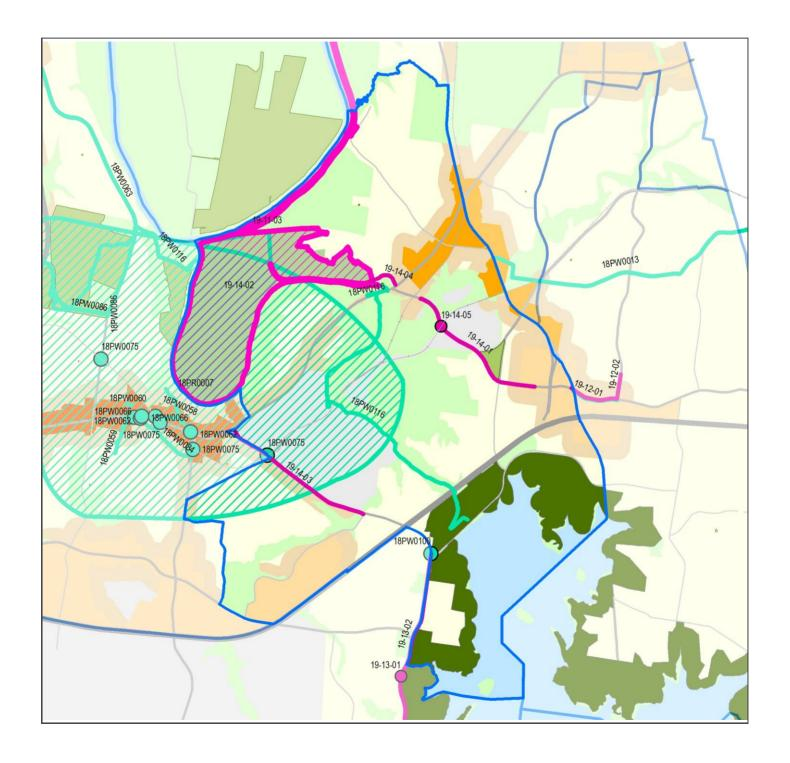
FY19 requests 5

## **Map of Council requests**

O Council district

O Request in FY18 CIB

O FY19 request



# Included in FY18 CIB District 14 | Rhoten

11PW0012

Title STEWARTS FERRY PIKE - WIDENING- MCCORY CREEK RD TO BLUE

BRICK DR

Description Stewarts Ferry Pike - Widening

Walk n Bike sidewalk score 77

NashvilleNext Guiding Principles









Efficient government factors

Condition, Planning context, Project need

Road or intersection effectiveness Low



	Funding estimates Including FY18 estimate where available.										
Department	FY18 request	FY19	FY20	FY21	FY22	FY23	Beyond				
Public Works	\$1,960,000	\$2,520,000	\$2,520,000								
	Build	Build	Build								

# Included in FY18 CIB District 14 | Rhoten

#### 12PW0028

Title BELL ROAD

Description Widen existing 2-lane roadway to provide a center turn lane. From

Anderson Road to I40E.

NashvilleNext Guiding Principles



Efficient government factors

Condition, Planning context, Project need

Road or intersection effectiveness Lo



	Funding estimates Including FY18 estimate where available.										
Department	FY18 request	FY19	FY20	FY21	FY22	FY23	Beyond				
Public Works			\$8,000,000								
			Build								

## Included in FY18 CIB District 14 | Rhoten

#### 72PW210B2

Title CENTRAL PIKE - COMBINED IMPROVEMENTS

Description Stoner Creek to Old Hickory Blvd-SR45. Engineering, Right-Of-Way,

Reconstruct and Widen. Phases Include New Bridge Over Stoner

Creek, and Intersection Improvements

NashvilleNext Guiding Principles







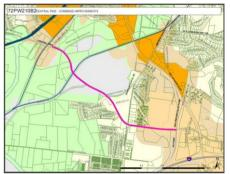


Efficient government factors

Condition, Planning context, Project leveraging, Project need, Regional collaboration

Road or intersection effectiveness

Low



	Funding estimates Including FY18 estimate where available.									
Department	FY18 request	FY19	FY20	FY21	FY22	FY23	Beyond			
Public Works	\$2,000,000									
	Build									

## District 14 | Rhoten

#### 19-14-01

Title Central Pike expansion

Description Road expansion at Central Pike from the train crossing overpass near

Lebanon Pk to the Summit Hospital entrance.

Need The state portion of Central Pike has been funded for widening all the

way to the county line. Both the widening and a new intersection at I-40 have been funded. Central Pike has been on the Metro CIB for years. It is time to widen the small Metro portion of the road so it is all Concept Map: Centers done at the same time. The land on the side of the road is currently available with very little excavation work needed. This will also help improve traffic flow and development in the area. The Music City Star

also runs across this road and the widening and sidewalk

improvements are needed for commercial development and a future

train stop.

Details The project is in department Master Plan. The current cost estimate on

the CIB is \$7 million.

Walk n Bike sidewalk score 58 NashvilleNext Guiding Principles









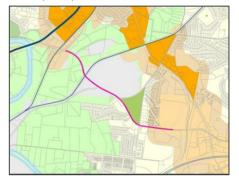


Efficient government factors

Planning context, Project leveraging, Regional collaboration

Road or intersection effectiveness

Low



Similar projects included in FY18 CIB					
ProjectID	Title		Amount		
72PW210B	CENTRAL F	PIKE - COMBINED IMPROVEMENTS	\$2,000,000		
Relationship	Similar	Starts at Stoners Creek			

Funding estimates Including FY18 estimate where available.								
Department	FY18 request	FY19	FY20	FY21	FY22	FY23	Beyond	
Public Works		\$14,000,000						
		Build/purchas	se					

## District 14 | Rhoten

19-14-02

Title Stones River Bend Park Renovation

Description Renovation of former Ravenwood Country Club and Lytle Farm in

Stones River Bend Park.

Need Funding for the development of the Stones River Bend Regional Park

to renovate the closed club. The development of Lytle Farm is in the

master plan.

Details Funding for development of the current development plan.

NashvilleNext Guiding Principles









Efficient government factors

Project need

Park effectiveness Low

Concept Map: Green network



## **Department comments and estimates**

Parks Park

Department comment Cost estimate below is for Phase One design and construction.

#### **Funding estimates**

Including FY18 estimate where available.

Department FY18 request FY19 FY20 FY21 FY22 FY23 Beyond

Parks \$23,000,000

## District 14 | Rhoten

#### 19-14-03

Title Stewart's Ferry Pike widening and sidewalk

Description Between McCrory Creek Rd and the Tennessee School for the Blind.

Stewart's Ferry is major connector road from I-40 to Lebanon Pike. It is  $\underline{\sf Efficient\ government\ factors}$ Need

currently 5 lanes from I-40 up until the Clover Bottom property then is reduced to two lanes with no sidewalks up until the Tennessee School for the Blind. This is nearly a mile of roadway. Clover Bottom is closed and the state has informed numerous people they plan to move the majority of the employees from the few remaining departments to a Cockrill Bend site within the next few years. The Clover Bottom property is a nearly 400 acres site within a 1/4 mile of I-40, 1 1/2 miles from the airport, and less than 10 miles from downtown. The Music City Star runs next to the property, the Stones River Greenway is in the back of the property, and the site is less than a mile from Percy Priest Lake. This would make a tremendous location for a corporate

headquarters in the future.

Total cost estimates in the CIB are two different numbers. Total is 14 Details

million on the CIB for both of the projects, but they appear to be the

same project.

NashvilleNext Guiding Principles







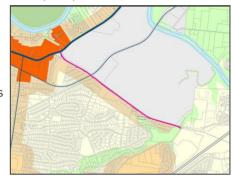




Planning context, Project need

Road or intersection effectiveness Low

Concept Map: Centers



Similar projects included in FY18 CIB					
ProjectID	Title	Amount			
13PW0005	STEWARTS FERRY FROM LEBANON PIKE TO MCCRORY CREEK ROAD IMPROVEMENTS	\$3,600,000			
Relationship	Similar New request overlaps location.				
11PW0012	STEWARTS FERRY PIKE - WIDENING- MCCORY CREEK RD TO BLUE BRICK DR	\$7,000,000			
Relationship	Similar New request is part of older request.				

#### **Department comments and estimates**

#### **Planning Commission** (Support)

Department comment Included in the Walk n Bike Priority Sidewalk Network.

Sidewalk project underway on Stewarts Ferry Pike from Tennessee School for the Blind to Stones River Greenway.

(Construction Scheduled, no date set)

#### **Funding estimates** Including FY18 estimate where available. Department FY18 request FY19 FY20 FY21 FY22 Beyond Public Works \$18,250,000 Build/purchase

## District 14 | Rhoten

#### 19-14-04

Title Sidewalk on Central Pike

Description From Lebanon Pk to the entrance of Stones River Bend Regional Park.

Need There is no sidewalk on Central Pike from the bus stop on Lebanon Pk

to the front gate of the new Stones River Regional Park. The road from Lebanon Pk to the new park is a turning road with large trees on both sides. It is dangerous for walkers or bike riders due to limited visibility. With this road becoming the new entrance for a major

regional park, a sidewalk is definitely needed for people to walk from

Lebanon Pk into the park.

Details Unknown, but would estimate \$250,000 for sidewalk. Metro owns the

land on both sides of the road.

Walk n Bike sidewalk score 20

NashvilleNext Guiding Principles











Efficient government factors

Planning context, Project need

Sidewalk effectiveness Medium

Concept Map: Centers



## **Department comments and estimates**

Public Works Sidewalk

Department comment Design and construct sidewalk on one side.

**Funding estimates** 

Including FY18 estimate where available.

Department FY18 request FY19 FY20 FY21 FY22 FY23 Beyond

Public Works \$600,000

## District 14 | Rhoten

#### 19-14-05

Title Add train stop at Central Pike and Brandau Rd.

Need The Music City Star runs through the entirety of District 14 and there

atomo stopo for the tion. We need to proper to

stops along the line.

Expansion | Is project in department master plan? We have have

multiple discussions about this issue.

Details The Music City Star runs through our District daily. We hear the whistle

and see the train but it does not stop. 1500 new homes have been approved in the last year and a half within District 14. We need to

prepare for a train stop for the district.

NashvilleNext Guiding Principles



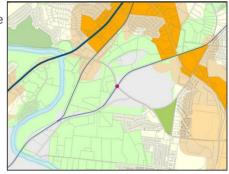




are no stops for the train. We need to prepare for the future and more Efficient government factors

#### Project need

#### Concept Map: Existing conditions



#### **Department comments and estimates**

#### **Metro Transit Authority**

Department comment

This project would need approximately \$250,000 to support the feasibility study and conceptual planning phases of a new Music City Star station and associated TOD partnerships for mixed use development. The study will require close coordination from Metro planning, MDHA, MTA, and RTA. Next steps depending on the conclusions in the study could include detailed engineering, development designs and partnerships, and construction within the next 5 to 10 years.

Funding estimates Including FY18 estimate where available.							
Department	FY18 request	FY19	FY20	FY21	FY22	FY23	Beyond
Metro Transit		\$250,000					
Authority		Plan/Study					

# District 15 Syracuse

FY18 requests **16** 

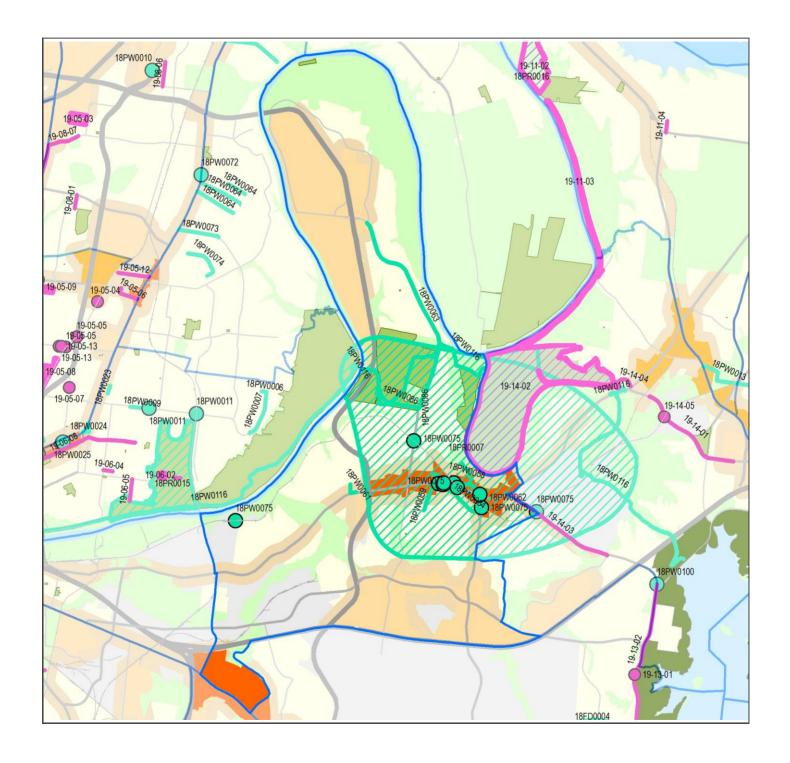
FY19 requests

**Map of Council requests** 

O Council district

Request in FY18 CIB

O FY19 request



## District 15 | Syracuse

## 09WS0003

Title K.R. HARRINGTON WATER TREATMENT PLANT

Description REPLACE HIGH SERVICE UNITS, REFURBISH PUMPS, FILTER

BACKWASH & WASTE IMPROVEMENTS, REPLACE VALVES.

## NashvilleNext Guiding Principles









Efficient government factors

Condition, Planning context, Project need

Concept Map: Existing conditions



Funding estimates Including FY18 estimate where available.									
Department	FY18 request	FY19	FY20	FY21	FY22	FY23	Beyond		
Water & Sewer	\$1,225,000	\$775,000	\$1,925,000	\$9,975,000	\$575,000	\$475,000			
	Build	Build	Build	Build	Build	Build			

## District 15 | Syracuse

## 10PW0013

Title SIDEWALKS - ELM HILL PIKE FROM ATRIUM WAY TO MCGAVOCK PIKE

Construct Sidewalks - Elm Hill Pike from Atrium Way to McGavock Pike Description

> Walk n Bike sidewalk score 97

NashvilleNext Guiding Principles









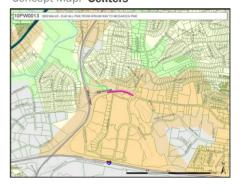


High

Efficient government factors

Planning context, Project need

Sidewalk effectiveness



	Funding estimates Including FY18 estimate where available.								
Department	FY18 request	FY19	FY20	FY21	FY22	FY23	Beyond		
Public Works	\$850,000								
	Build								

## District 15 | Syracuse

## 10PW0014

Title

SIDEWALKS - FAIRWAY DRIVE FROM LEBANON RD TO SELMA AVE

NashvilleNext Guiding Principles











Efficient government factors

Planning context, Project need

Sidewalk effectiveness

High



	Funding estimates Including FY18 estimate where available.									
Department	FY18 request	FY19	FY20	FY21	FY22	FY23	Beyond			
Public Works	\$450,000									
	Build									

## District 15 | Syracuse

## 16PW0005

Title MURFREESBORO PIKE SR1 STREETSCAPE

Description From Spence Lane / plus park to Foothills Drive sidewalks, signals,

pedestrian signals, and streetscape improvements.

NashvilleNext Guiding Principles











Efficient government factors

Planning context, Project need, Resource **leveraging** 

Sidewalk effectiveness

Low



Funding estimates Including FY18 estimate where available.									
Department	FY18 request	FY19	FY20	FY21	FY22	FY23	Beyond		
Public Works	\$3,903,200								
	Build								

## District 15 | Syracuse

#### 18PR0007

Title

Greenway connection from Donelson Station to existing greenways at Two Rivers or Stones River

NashvilleNext Guiding Principles



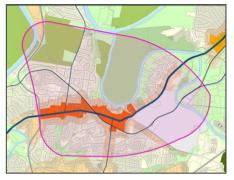




Efficient government factors

#### **Project need**

Concept Map: Centers



## **Department comments and estimates**

Parks Greenway

Department comment A detailed route analysis that identifies opportunities and constraints including necessary property acquisitions

and costs is required.

# Funding estimates Including FY18 estimate where available. Department FY18 request FY19 FY20 FY21 FY22 FY23 Beyond Parks \$25,000 Plan/Study

## District 15 | Syracuse

#### 18PW0058

Title Old Lebanon Pike – sidewalk and streetscape

NashvilleNext Guiding Principles









Efficient government factors

Planning context, Project need

Sidewalk effectiveness

Low

Concept Map: Centers



## **Department comments and estimates**

Public Works Sidewalk

Department comment Design and construct sidewalk on one side.

Planning Commission (Support)

Department comment Included in the Walk n Bike Priority Sidewalk Network.Sidewalk project underway on Old Lebanon Pike from JB

Estille Drive to Lebanon Pike. (In Design)

**Funding estimates** 

Including FY18 estimate where available.

Department FY18 request FY19 FY20 FY21 FY22 FY23 Beyond

Public Works \$6,000,000 \$6,180,000

## District 15 | Syracuse

#### 18PW0059

Graylynn Dr sidewalk from Blanchard Place to Lebanon Rd Title

Description Bridging gaps between existing sidewalks.

> Walk n Bike sidewalk score 82

NashvilleNext Guiding Principles











Efficient government factors

**Condition, Project need** 

Sidewalk effectiveness Medium

Concept Map: Centers



## **Department comments and estimates**

**Public Works** Sidewalk

Department comment Design and construct sidewalk on one side.

**Funding estimates** 

Including FY18 estimate where available.

Department FY18 request FY19 FY20 FY21 FY22 FY23 Beyond

Public Works \$1,800,000 \$2,300,000

# District 15 | Syracuse

## 18PW0060

Title

Crump Dr - Shady Grove Rd connection

NashvilleNext Guiding Principles









Efficient government factors

## **Project need**

Road or intersection effectiveness High



Funding estimates Including FY18 estimate where available.									
Department	FY18 request	FY19	FY20	FY21	FY22	FY23	Beyond		
Public Works	\$450,000	\$525,000							
		Build/purchase							

## District 15 | Syracuse

#### 18PW0061

Title Sidewalk on Cottage Ln from Cottage Place to bus stop on Lebanon

Pike

Walk n Bike sidewalk score 49

NashvilleNext Guiding Principles









Efficient government factors

**Condition, Project need** 

Sidewalk effectiveness Medium

Concept Map: Centers



## **Department comments and estimates**

Public Works Sidewalk

Department comment Design and construct sidewalk on one side.

## **Funding estimates**

Including FY18 estimate where available.

Department FY18 request FY19 FY20 FY21 FY22 FY23 Beyond

Public Works \$570,000 \$750,000

## District 15 | Syracuse

## 18PW0062

Title

Lebanon Pike / Old Lebanon Pike intersection improvement

NashvilleNext Guiding Principles











Efficient government factors

#### **Condition, Project need**

Road or intersection effectiveness High



_	Funding estimates Including FY18 estimate where available.									
Department	FY18 request	FY19	FY20	FY21	FY22	FY23	Beyond			
Public Works	\$480,000	\$500,000								
		Build/purchase								

## District 15 | Syracuse

## 18PW0063

Title McGavock Pike - Two Rivers Middle to Two Rivers Pkwy sidewalk -

extend to Pennington Bend Rd

Walk n Bike sidewalk score 67

NashvilleNext Guiding Principles









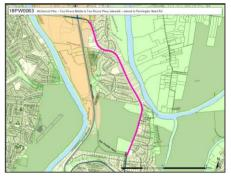
Efficient government factors

**Condition, Project need** 

Sidewalk effectiveness

Low

Concept Map: Centers



## **Department comments and estimates**

Public Works Sidewalk

Department comment Design and construct sidewalk on one side.

**Funding estimates** 

Including FY18 estimate where available.

Department FY18 request FY19 FY20 FY21 FY22 FY23 Beyond

Public Works \$4,600,000 \$13,200,000

## District 15 | Syracuse

## 18PW0066

Title

Study the Y intersection of Old Lebanon Rd and Lebanon Rd in Donelson

NashvilleNext Guiding Principles









Efficient government factors

**Condition, Project need** 

Road or intersection effectiveness High



	Funding estimates Including FY18 estimate where available.									
Department	FY18 request	FY19	FY20	FY21	FY22	FY23	Beyond			
Public Works	\$30,000	\$50,000								
		Plan/Study								

# District 15 | Syracuse

## 18PW0067

Title

Realign Cliffdale at Old Lebanon Road

## NashvilleNext Guiding Principles











Efficient government factors

## **Project need**



	Funding estimates Including FY18 estimate where available.									
Department	FY18 request	FY19	FY20	FY21	FY22	FY23	Beyond			
Public Works	\$500,000	\$800,000								
		Build/purchase								

## District 15 | Syracuse

## 18PW0075

Title

Quiet zones on Music City Star rail crossings in District 15

## NashvilleNext Guiding Principles







portunity Accessibility Prosperity

Efficient government factors

#### **Project need**

Concept Map: Centers



## **Department comments and estimates**

#### **Public Works**

Department comment Total of 5 at-grade crossings in District 15

## **Funding estimates**

Including FY18 estimate where available.

Department FY18 request FY19 FY20 FY21 FY22 FY23 Beyond

Public Works \$700,000 \$1,750,000

## District 15 | Syracuse

## 18PW0084

Title

Bluefield Ave sidewalk from Lebanon Pk to Donelson Pk

NashvilleNext Guiding Principles











Efficient government factors

Planning context, Project need

Sidewalk effectiveness

Low

Concept Map: Centers



## **Department comments and estimates**

**Public Works** 

Sidewalk

Department comment

Design and construct sidewalk on one side.

**Planning Commission** 

(Support)

Department comment Included in the Walk n Bike Priority Sidewalk Network.

Fundin	g esti	mates
CHI CHILL	E COL	IIIatos

Including FY18 estimate where available.

Department FY18 request FY19 FY20 FY21 FY22 FY23 Beyond

Public Works \$2,800,000 \$3,300,000

## District 15 | Syracuse

#### 18PW0086

Title Two Rivers Parkway – from McGavock Pike to Two Rivers Park

entrance - sidewalks and bike lanes

Walk n Bike sidewalk score 62

NashvilleNext Guiding Principles









Low

Efficient government factors

**Condition, Project need** 

Bike facility effectiveness

Concept Map: Existing conditions



## **Department comments and estimates**

Public Works Sidewalk, Bike facility

Department comment Design and construct multi-use path

**Planning Commission** 

(Support)

Department comment Larger scale project, and not specifically called out in WalknBike. No plans as of now to complete this.

<b>Funding estimates</b>	
--------------------------	--

Including FY18 estimate where available.

Department FY18 request FY19 FY20 FY21 FY22 FY23 Beyond

Public Works \$5,000,000 \$1,740,000

# District 16 Freeman

FY18 requests 6

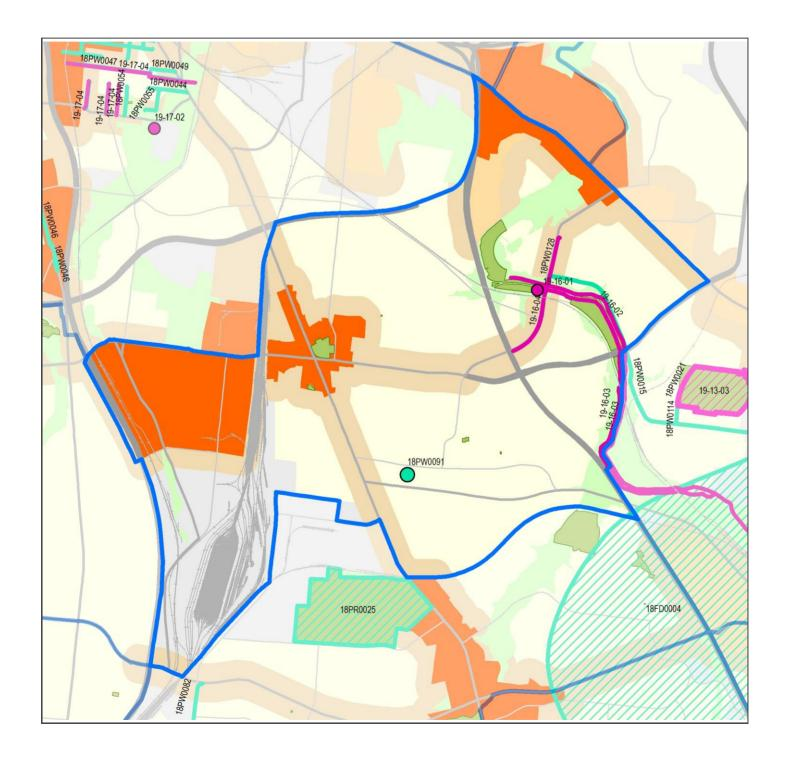
FY19 requests 3

## **Map of Council requests**

O Council district

O Request in FY18 CIB

O FY19 request



## Included in FY18 CIB District 16 | Freeman

## 14BE0028

Title OVERTON CLUSTER ELEMENTARY - NEW 800 STUDENT ELEMENTARY

Description Overton Cluster Elementary - New 800 Student Elementary

NashvilleNext Guiding Principles





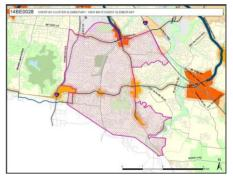




Efficient government factors

Planning context, Project need

Concept Map: Location TBD



Funding estimates Including FY18 estimate where available.									
Department	FY18 request	FY19	FY20	FY21	FY22	FY23	Beyond		
MNPS		\$25,890,000							
		Build							

#### District 16 | Freeman Included in FY18 CIB

## 14BE0031

Title OVERTON CLUSTER MIDDLE - NEW 1,000 STUDENT MIDDLE SCHOOL

Overton Cluster Middle - New 1,000 Student Middle School Description

## NashvilleNext Guiding Principles





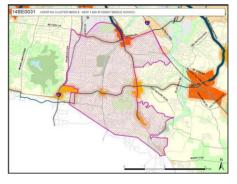




Efficient government factors

Planning context, Project need

Concept Map: Location TBD



Funding estimates Including FY18 estimate where available.									
Department	FY18 request	FY19	FY20	FY21	FY22	FY23	Beyond		
MNPS			\$30,450,000						
			Build						

## Included in FY18 CIB District 16 | Freeman

## 15PW0004

Title SIDEWALKS - FOSTER AVENUE FROM THOMPSON LN / SR155 TO I-440

 ${\tt Description} \qquad {\tt Sidewalks-Foster\ Avenue\ on\ South\ Side\ from\ Thompson\ Ln\ /\ SR155}$ 

to I-440. Engineering, Right-of-Way and Construction

NashvilleNext Guiding Principles











Efficient government factors

Planning context, Project need

Sidewalk effectiveness

Medium



Funding estimates Including FY18 estimate where available.								
Department	FY18 request	FY19	FY20	FY21	FY22	FY23	Beyond	
Public Works	\$710,000	\$945,000	\$945,000					
	Build	Build	Build					

#### Included in FY18 CIB District 16 | Freeman

## 16PW0005

Title MURFREESBORO PIKE SR1 STREETSCAPE

Description From Spence Lane / plus park to Foothills Drive sidewalks, signals,

pedestrian signals, and streetscape improvements.

NashvilleNext Guiding Principles











Efficient government factors

Planning context, Project need, Resource **leveraging** 

Sidewalk effectiveness

Low



Funding estimates Including FY18 estimate where available.									
Department	FY18 request	FY19	FY20	FY21	FY22	FY23	Beyond		
Public Works	\$3,903,200								
	Build								

## Included in FY18 CIB District 16 | Freeman

# 17AR0009

Title Master Planning for Transportation-oriented Projects and

Implementation

Description Arts Integration Master Planning - Pilot transportation projects.

Includes Nolensville Pike Corridor

lashvilleNext Guiding	Princi	ples
-----------------------	--------	------



Efficient government factors

Planning context, Project leveraging

Concept Map: Program alignment

Funding estimates Including FY18 estimate where available.									
Department	FY18 request	FY19	FY20	FY21	FY22	FY23	Beyond		
Arts Commission	\$70,000	\$105,000	\$105,000						
	Build	Build	Build						

## Included in FY18 CIB District 16 | Freeman

## 18CL0001

Title COUNTY CLERK SOUTH BRANCH RENOVATION AND EXPANSION AT

SOUTH POLICE PRECINCT

Description Renovate/Expand to allow for full-service motor vehicle operations at

South Police Precinct.

NashvilleNext Guiding Principles



Efficient government factors

Condition, Planning context, Project leveraging, Project need

Concept Map: Existing conditions



Funding estimates Including FY18 estimate where available.									
Department	FY18 request	FY19	FY20	FY21	FY22	FY23	Beyond		
County Clerk	\$10,000								
	Build								

## Requested for FY19 CIB

## District 16 | Freeman

## 19-16-01

Title Install a sunshade at the Whitsett Park

Install a 40' x 40' sunshade over the playground at Whitsett Park. Description

Need Lack of shade at the play gound.

Details Similar to the one at Coleman Community Center. NashvilleNext Guiding Principles









High

Efficient government factors

**Project need** 

Park effectiveness

Concept Map: Green network



Funding estimates Including FY18 estimate where available.								
Department	FY18 request	FY19	FY20	FY21	FY22	FY23	Beyond	
Parks		\$50,000						
		Build/purchase						

## Requested for FY19 CIB

## District 16 | Freeman

## 19-16-02

Greenway expansion on the east side of E Thompson Ln at Mill Creek. Title

Metro owns property on the east side of E Thompson Ln at Mill Creek. Need This land is slated for expansion of the Mill Creek Greenway, but is

currently idle.

NashvilleNext Guiding Principles







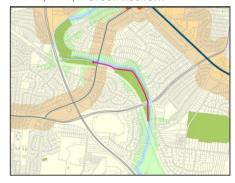


Efficient government factors

#### **Project need**

Greenway effectiveness Medium

Concept Map: Green network



## **Department comments and estimates**

**Parks** Greenway

1.25 mile trail loop beginning at the intersection of E. Thomposon Lane and Mill Creek, extending East by South Department comment

East through heavily forested area to Briley Parkway and looping back to E. Thompson Lane. Estimate is for

design only.

#### **Funding estimates** Including FY18 estimate where available. Department FY18 request FY20 FY21 FY22 FY23 Beyond Parks \$100,000 Plan/Study

## Requested for FY19 CIB

## District 16 | Freeman

## 19-16-04

Title Sidewalk on E. Thompson Ln from Thompson Ln to Lawndale Dr

Need W/the BZA's decision to allow a church to build tiny homes for Vanderbilt & St. Thomas on church property we are going to have a

vast number of homeless, and formerly homeless individuals walking

along E Thompson to the Kroger.

Walk n Bike sidewalk score 100

NashvilleNext Guiding Principles









Low

Efficient government factors

Planning context, Project need

Sidewalk effectiveness

Concept Map: Centers



## Similar projects included in FY18 CIB

ProjectIDTitleAmount18PW0128Sidewalks on Thompson Lane From Lawndale to the I-24 overpass\$6,580,000

Relationship Similar Starts at I-24 instead of Thompson Ln

**Department comments and estimates** 

Public Works Sidewalk

Department comment Design and construct sidewalk on one side.

**Planning Commission** 

(Support)

Department comment Included in the Walk n Bike Priority Sidewalk Network.

**Funding estimates** 

Including FY18 estimate where available.

Department FY18 request FY19 FY20 FY21 FY22 FY23 Beyond

Public Works \$7,900,000

# District 17 Sledge

FY18 requests 18

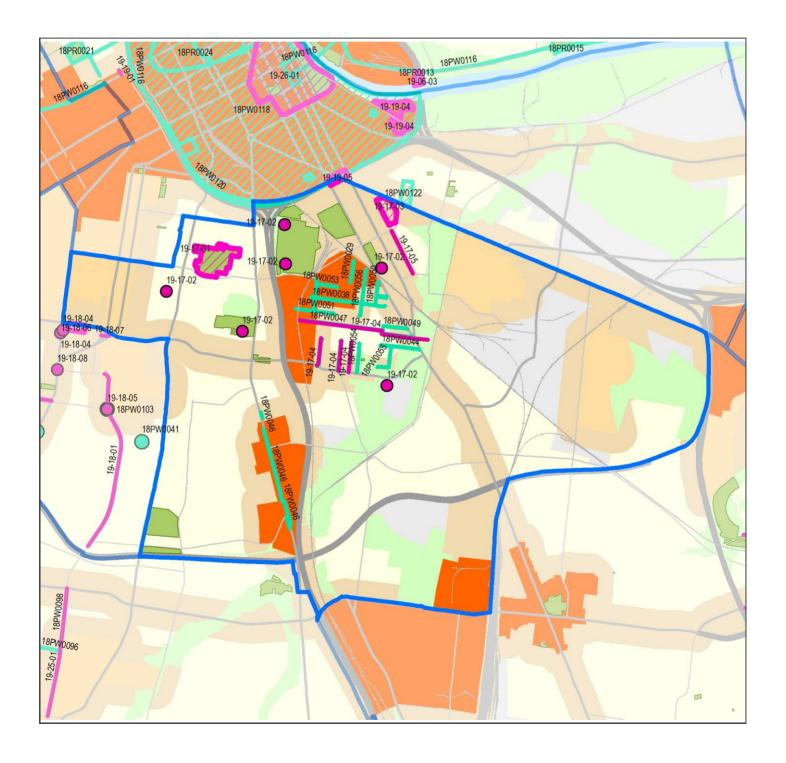
FY19 requests 5

## **Map of Council requests**

O Council district

O Request in FY18 CIB

O FY19 request



## 17AR0009

Title Master Planning for Transportation-oriented Projects and

Implementation

Description Arts Integration Master Planning - Pilot transportation projects.

Includes Nolensville Pike Corridor

lashvil	IeNext.	Guiding	Princip	oles



Efficient government factors

Planning context, Project leveraging

Concept Map: Program alignment

Funding estimates Including FY18 estimate where available.									
Department	FY18 request	FY19	FY20	FY21	FY22	FY23	Beyond		
Arts Commission	\$70,000	\$105,000	\$105,000						
	Build	Build	Build						

#### District 17 | Sledge Included in FY18 CIB

## 17PW0011

Title SIDEWALKS - 12TH AVENUE FROM CEDAR LANE TO CLAYTON AVE

SIDEWALKS - 12TH AVENUE FROM CEDAR LANE TO CLAYTON AVE Description

> Walk n Bike sidewalk score 56

NashvilleNext Guiding Principles









Efficient government factors

Planning context, Project need

Sidewalk effectiveness High

Concept Map: Existing conditions



Funding estimates Including FY18 estimate where available.								
Department	FY18 request	FY19	FY20	FY21	FY22	FY23	Beyond	
Public Works		\$500,000						
		Build						

## 18PW0027

Title Sidewalks on Allison Pl

> 90 Walk n Bike sidewalk score

NashvilleNext Guiding Principles







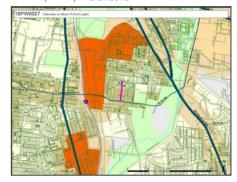


Efficient government factors

**Condition, Project need** 

Sidewalk effectiveness High

Concept Map: Centers



## **Department comments and estimates**

**Public Works** Sidewalk

Department comment Design and construct sidewalk on one side.

## **Funding estimates**

Including FY18 estimate where available.

Department FY18 request FY19 FY20 FY21 FY22 FY23 Beyond

Public Works \$890,000 \$990,000

## 18PW0029

Title Sidewalks on Brown St

Walk n Bike sidewalk score 55

NashvilleNext Guiding Principles







Efficient government factors

**Condition, Project need** 

Sidewalk effectiveness High

Concept Map: Centers



## **Department comments and estimates**

Public Works Sidewalk

Department comment Design and construct sidewalk on one side.

## **Funding estimates**

Including FY18 estimate where available.

Department FY18 request FY19 FY20 FY21 FY22 FY23 Beyond

Public Works \$300,000 \$325,000

## 18PW0038

Title Sidewalks on Merritt Ave

Walk n Bike sidewalk score 61

NashvilleNext Guiding Principles









Efficient government factors

**Condition, Project need** 

Sidewalk effectiveness Medium

Concept Map: Centers



## **Department comments and estimates**

Public Works Sidewalk

Department comment Design and construct sidewalk on one side.

**Funding estimates** 

Including FY18 estimate where available.

Department FY18 request FY19 FY20 FY21 FY22 FY23 Beyond

Public Works \$2,200,000 \$2,400,000

## 18PW0043

Title Sidewalks on Zimmerlee St

Walk n Bike sidewalk score 45

NashvilleNext Guiding Principles









Efficient government factors

**Condition, Project need** 

Sidewalk effectiveness High

Concept Map: Centers



## **Department comments and estimates**

Public Works Sidewalk

Department comment Design and construct sidewalk on one side.

## **Funding estimates**

Including FY18 estimate where available.

Department FY18 request FY19 FY20 FY21 FY22 FY23 Beyond

Public Works \$320,000 \$350,000

## 18PW0044

Title Sidewalks on Wingrove Ave

Walk n Bike sidewalk score 84

NashvilleNext Guiding Principles









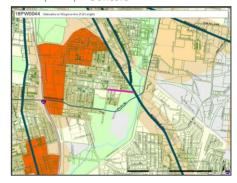


Efficient government factors

**Condition, Project need** 

Sidewalk effectiveness Medium

Concept Map: Centers



## **Department comments and estimates**

Public Works Sidewalk

Department comment Design and construct sidewalk on one side.

## **Funding estimates**

Including FY18 estimate where available.

Department FY18 request FY19 FY20 FY21 FY22 FY23 Beyond

Public Works \$1,200,000 \$1,300,000

## 18PW0045

Title Sidewalks on Stewart Pl

> 60 Walk n Bike sidewalk score

NashvilleNext Guiding Principles









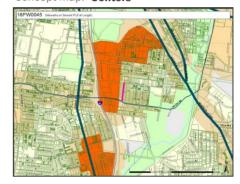
High

Efficient government factors

**Condition, Project need** 

Sidewalk effectiveness

Concept Map: Centers



## **Department comments and estimates**

**Public Works** Sidewalk

Department comment Design and construct sidewalk on one side.

## **Funding estimates**

Including FY18 estimate where available.

Department FY18 request FY19 FY20 FY21 FY22 FY23 Beyond

Public Works \$820,000 \$895,000

## 18PW0046

Title 8th Avenue sidewalk gaps

Description 8th Avenue sidewalk gaps: 2216 - 2218 8th Ave S

NashvilleNext Guiding Principles









Efficient government factors

**Condition, Project need** 

Sidewalk effectiveness High

Concept Map: Centers



## **Department comments and estimates**

Public Works Sidewalk

Department comment Design and construct sidewalk on one side.

**Funding estimates** 

Including FY18 estimate where available.

Department FY18 request FY19 FY20 FY21 FY22 FY23 Beyond

Public Works \$480,000 \$330,000

#### 18PW0047

Title Sidewalks on Moore Ave

Walk n Bike sidewalk score 79

NashvilleNext Guiding Principles











Efficient government factors

**Condition, Project need** 

Sidewalk effectiveness Medium

Concept Map: Centers



## **Department comments and estimates**

Public Works Sidewalk

Department comment Design and construct sidewalk on one side.

## **Funding estimates**

Including FY18 estimate where available.

Department FY18 request FY19 FY20 FY21 FY22 FY23 Beyond

Public Works \$3,400,000 \$3,500,000

#### 18PW0049

Title Sidewalks on Mallory St

Walk n Bike sidewalk score 76

NashvilleNext Guiding Principles







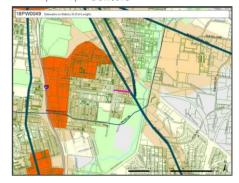


Efficient government factors

**Condition, Project need** 

Sidewalk effectiveness **High** 

Concept Map: Centers



# **Department comments and estimates**

Public Works Sidewalk

Department comment Design and construct sidewalk on one side.

**Funding estimates** 

Including FY18 estimate where available.

Department FY18 request FY19 FY20 FY21 FY22 FY23 Beyond

Public Works \$730,000 \$795,000

#### 18PW0050

Title Sidewalks on Little Hamilton Ave

Walk n Bike sidewalk score 63

NashvilleNext Guiding Principles







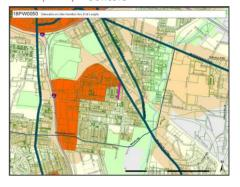


Efficient government factors

**Condition, Project need** 

Sidewalk effectiveness **High** 

Concept Map: Centers



## **Department comments and estimates**

Public Works Sidewalk

Department comment Design and construct sidewalk on one side.

## **Funding estimates**

Including FY18 estimate where available.

Department FY18 request FY19 FY20 FY21 FY22 FY23 Beyond

Public Works \$780,000 \$795,000

#### 18PW0051

Sidewalks on Hamilton Ave (600 block) Title

NashvilleNext Guiding Principles









Efficient government factors

Planning context, Project need

Sidewalk effectiveness

Low

Concept Map: Centers



## **Department comments and estimates**

**Public Works** Sidewalk

Department comment Design and construct sidewalk on one side.

## **Funding estimates**

Including FY18 estimate where available.

Department FY18 request FY19 FY20 FY21 FY22 FY23 Beyond

Public Works \$1,100,000 \$4,060,000

#### 18PW0052

Title Sidewalks on Hagan St

Walk n Bike sidewalk score 55

NashvilleNext Guiding Principles









Efficient government factors

**Condition, Project need** 

Sidewalk effectiveness **High** 

Concept Map: Centers



## **Department comments and estimates**

Public Works Sidewalk

Department comment Design and construct sidewalk on one side.

## **Funding estimates**

Including FY18 estimate where available.

Department FY18 request FY19 FY20 FY21 FY22 FY23 Beyond

Public Works \$1,000,000 \$1,040,000

#### 18PW0053

Title Sidewalks on Gray St

Walk n Bike sidewalk score 50

NashvilleNext Guiding Principles









Efficient government factors

**Condition, Project need** 

Sidewalk effectiveness High

Concept Map: Centers



## **Department comments and estimates**

Public Works Sidewalk

Department comment Design and construct sidewalk on one side.

## **Funding estimates**

Including FY18 estimate where available.

Department FY18 request FY19 FY20 FY21 FY22 FY23 Beyond

Public Works \$620,000 \$645,000

#### 18PW0054

Title Sidewalks on Carvell St

Walk n Bike sidewalk score 92

NashvilleNext Guiding Principles







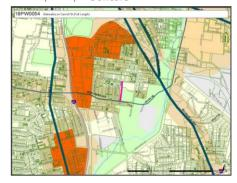


Efficient government factors

**Condition, Project need** 

Sidewalk effectiveness Medium

Concept Map: Centers



# **Department comments and estimates**

Public Works Sidewalk

Department comment Design and construct sidewalk on one side.

## **Funding estimates**

Including FY18 estimate where available.

Department FY18 request FY19 FY20 FY21 FY22 FY23 Beyond

Public Works \$890,000 \$990,000

#### 18PW0055

Sidewalks on Byrum Ave Title

> 83 Walk n Bike sidewalk score

NashvilleNext Guiding Principles









Efficient government factors

**Condition, Project need** 

Sidewalk effectiveness Medium

Concept Map: Centers



## **Department comments and estimates**

**Public Works** Sidewalk

Department comment Design and construct sidewalk on one side.

**Funding estimates** 

Including FY18 estimate where available.

Department FY18 request FY19 FY20 FY21 FY22 FY23 Beyond

Public Works \$970,000 \$990,000

#### 18PW0056

Title Sidewalks on Pillow St

Walk n Bike sidewalk score 81

NashvilleNext Guiding Principles







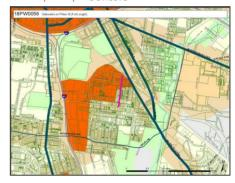


Efficient government factors

**Condition, Project need** 

Sidewalk effectiveness Medium

Concept Map: Centers



## **Department comments and estimates**

Public Works Sidewalk

Department comment Design and construct sidewalk on one side.

## **Funding estimates**

Including FY18 estimate where available.

Department FY18 request FY19 FY20 FY21 FY22 FY23 Beyond

Public Works \$1,500,000 \$1,580,000

# District 17 | Sledge

#### 13BE0004

Title Cameron College Prep. Renovation

Description Cameron College Prep (former Cameron High School) renovations

Need Cameron College Prep (former Cameron High School) renovations

Details Cameron College Prep receives no renovation dollars because it is

operated as a charter school, but it is a zoned charter – meaning students attend it as their zoned school. It has the highest facility needs of any non-high school in the system after Two Rivers Middle,

which is receiving funding in MNPS' capital budget this year.

NashvilleNext Guiding Principles









Efficient government factors

**Condition, Planning context, Project need** 

Concept Map: Centers



#### **Department comments and estimates**

MNPS Renovation

Department comment Renovation of Cameron will be included in year 7-10 of the CIB presented to the board of education.

Funding esti	<b>mates</b> 3 estimate where a	available.					
Department	FY18 request	FY19	FY20	FY21	FY22	FY23	Beyond
MNPS							\$22,000,000
							Build/purchase

# District 17 | Sledge

#### 19-17-01

Easley Community Center expansion Title

Description Expanded facilities to reflect typical uses of a regional community

center

Expansion of Easley Community Center will serve growing community Need

on corridors.

NashvilleNext Guiding Principles









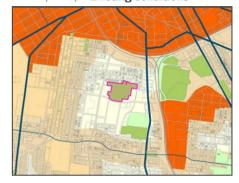
High

Efficient government factors

Planning context, Project need

Community center effectiveness

Concept Map: Existing conditions



## **Department comments and estimates**

**Parks** Community center

Consistent with Plan to Play. Estimate provided is for preliminary planning Department comment

Funding esting Including FY18	<b>mates</b> Bestimate where a	available.					
Department	FY18 request	FY19	FY20	FY21	FY22	FY23	Beyond
Parks			\$175,000				
			Plan/Study				

# District 17 | Sledge

#### 19-17-02

Title Bikeway and bike station south of downtown

Description Bikeway and station south of downtown at Fort Negley/Adventure

Science Center, Edgehill Village, Reservoir Park, Fairgrounds, and

Dudley Park.

Need to build out B-Cycle southern network in order to connect

downtown to the Fort Negley/Adventure Science Center, Edgehill Village, Reservoir Park, Fairgrounds, and Dudley Park. There are only

two stations on 12th Ave. S.

Details B-Cycle network is heavily underdeveloped south of downtown and

features just two stations, both on 12th Ave S.

NashvilleNext Guiding Principles











Efficient government factors

Planning context, Project need

Bike facility effectiveness **Medium** 

Concept Map: Existing conditions



## **Department comments and estimates**

Public Works Bike facility

Department comment Engineering study required before budget can be developed.

Planning Commission (Support)

Department comment We anticipate exploring BCycle expansion in year 3 of implementing Walk n Bike. Would need to consult with the

Downtown Partnership (who currently oversees the BCycle program) or other partner.

# **Funding estimates**

ncluding FY18 estimate where available

Including FY18	3 estimate where a	available.					
Department	FY18 request	FY19	FY20	FY21	FY22	FY23	Beyond
Public Works			\$30,000				
			Plan/Study				

## District 17 | Sledge

#### 19-17-04

Title Water pipe maintenance in Wedgewood-Houston

Description Water pipe maintenance or improvement at Allison Pl, Neal Terrace,

Stewart PI, Moore Ave

Need Main replacement on several streets in Wedgewood-Houston, which

has 2" mains in much of the neighborhood. This neighborhood has

seen rapid growth and redevelopment and has a lot of new

construction attaching to the lines. The old infrastructure is failing and  $% \left( 1\right) =\left( 1\right) \left( 1\right) +\left( 1\right) \left( 1\right) \left( 1\right) +\left( 1\right) \left( 1$ 

is inhibiting future growth.

NashvilleNext Guiding Principles











Efficient government factors

Planning context, Project need

Concept Map: Centers



#### **Department comments and estimates**

Water

Water & Sewer

Department comment

Metro Water Services recognizes old water infrastructure in its distribution system and this area is one of those areas with mains on Allison, Carvell, Moore (from Martin westward), 4th / Nolensville, Pillow, etc... to be replaced in the next 4-6 years. Currently this area does have a priority for being considered, although priorities could shift with respect to the MWS CIB, particularly in the next 3 years. Development community may be also asked to participate in cost.

The Study's estimated cost including design and CE&I

Build/ purchase cost is: \$1.5

In year: FY19-FY23

# Funding estimates Including FY18 estimate where available. Department FY18 request FY19 FY20 FY21 FY22 FY23 Beyond Water & Sewer \$200,000 \$1,500,000 Plan/Study Build/purchase

# District 17 | Sledge

19-17-05

Title Sidewalk improvement on 1st Ave. S

Description Sidewalk needs to be redone from Chestnut to Hart to become ADA

compliant. ROW may need to be acquired.

Need Current sidewalk is not ADA compliant and has several poles in ROW.

> Walk n Bike sidewalk score 50

NashvilleNext Guiding Principles











Efficient government factors

**Planning context, Project need** 

Sidewalk effectiveness High

Concept Map: Centers



## **Department comments and estimates**

**Public Works** Sidewalk

Department comment Design and construct sidewalk on one side.

**Funding estimates** 

Including FY18 estimate where available.

Department FY18 request FY19 FY20 FY22 FY23 Beyond

Public Works \$1,600,000

# District 18 Allen

FY18 requests **15** 

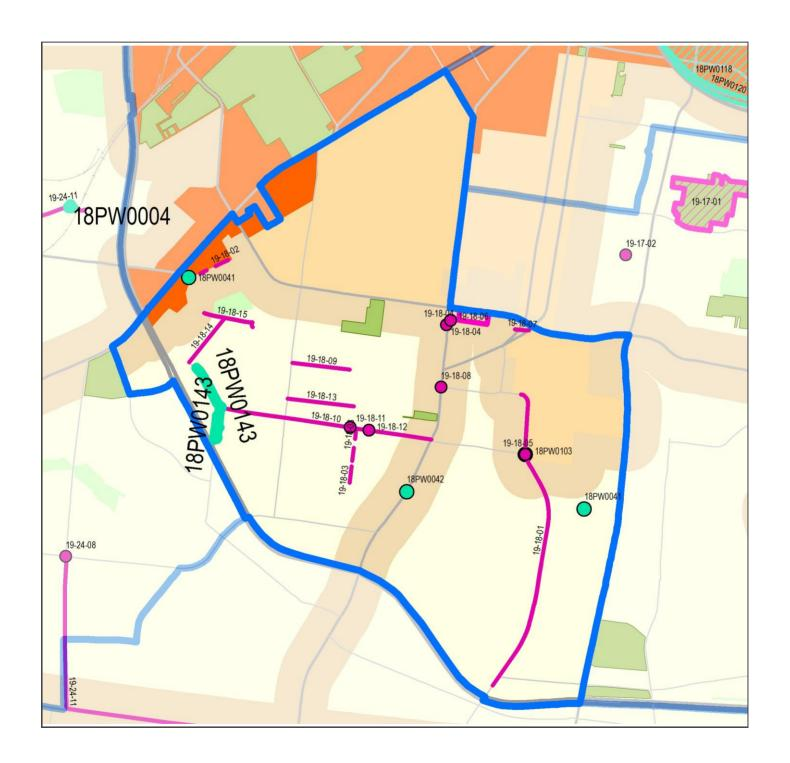
FY19 requests **15** 

# **Map of Council requests**

O Council district

O Request in FY18 CIB

O FY19 request



14PW0009

Title SIDEWALKS - SWEETBRIAR AVENUE - HAWTHORNE PLACE TO

HAZELWOOD DR

Sidewalks - Sweetbriar Avenue - Includes Engineering, Design, Right-of- Efficient government factors Description

Way, Utility Adjustments and Construction on One Side.

Walk n Bike sidewalk score 69 NashvilleNext Guiding Principles









Planning context, Project need



Funding esti	mates 3 estimate where a	available.					
Department	FY18 request	FY19	FY20	FY21	FY22	FY23	Beyond
Public Works	\$400,000						
	Build						

#### 16BE0028

Title MARTIN DEVELOPMENT CENTER - PARKING (TURF)

Description Martin Development Center - Parking (Turf)

NashvilleNext Guiding Principles









Efficient government factors

Condition, Planning context, Project need



Funding esti	<b>mates</b> 3 estimate where a	available.					
Department	FY18 request	FY19	FY20	FY21	FY22	FY23	Beyond
MNPS	\$400,000						
	Build						

17PW0008

Title SIDEWALKS - PRIMROSE AVE FROM BRIGHTWOOD DRIVE TO

CEDARWOOD DRIVE

Description SIDEWALKS - PRIMROSE AVE FROM BRIGHTWOOD DRIVE TO

CEDARWOOD DRIVE

Walk n Bike sidewalk score 51

NashvilleNext Guiding Principles









Efficient government factors

Planning context, Project need

Sidewalk effectiveness Medium



	Funding estimates Including FY18 estimate where available.									
Department	FY18 request	FY19	FY20	FY21	FY22	FY23	Beyond			
Public Works			\$2,000,000							
			Build							

17PW0009

Title SIDEWALKS - LINDEN AVENUE FROM OAKLAND AVE TO 21ST AVE

Description SIDEWALKS - LINDEN AVENUE FROM OAKLAND AVE TO 21ST AVE

Walk n Bike sidewalk score 58

NashvilleNext Guiding Principles









High

Efficient government factors

Planning context, Project need

Sidewalk effectiveness



	Funding estimates Including FY18 estimate where available.									
Department	FY18 request	FY19	FY20	FY21	FY22	FY23	Beyond			
Public Works			\$2,500,000							
			Build							

17PW0010

Title SIDEWALKS - BRIGHTWOOD AVE FROM PRIMROSE AVE TO GALE LANE

Description SIDEWALKS - BRIGHTWOOD AVE FROM PRIMROSE AVE TO GALE LANE

Walk n Bike sidewalk score 65

NashvilleNext Guiding Principles









Efficient government factors

Planning context, Project need

Sidewalk effectiveness High



	Funding estimates Including FY18 estimate where available.									
Department	FY18 request	FY19	FY20	FY21	FY22	FY23	Beyond			
Public Works			\$500,000							
			Build							

17PW0011

Title SIDEWALKS - 12TH AVENUE FROM CEDAR LANE TO CLAYTON AVE

Description SIDEWALKS - 12TH AVENUE FROM CEDAR LANE TO CLAYTON AVE

Walk n Bike sidewalk score 56

NashvilleNext Guiding Principles









Efficient government factors

Planning context, Project need

Sidewalk effectiveness High



Funding esti	<b>mates</b> 3 estimate where a	available.					
Department	FY18 request	FY19	FY20	FY21	FY22	FY23	Beyond
Public Works		\$500,000					
		Build					

17PW0012

Title SIDEWALKS - FERGUSON AVENUE FROM GRANNY WHITE PIKE TO

**BELMONT** 

Description SIDEWALKS - FERGUSON AVENUE FROM GRANNY WHITE PIKE TO

**BELMONT** 

Walk n Bike sidewalk score 74 NashvilleNext Guiding Principles









Efficient government factors

Planning context, Project need

Sidewalk effectiveness High



Funding esti	<b>mates</b> 3 estimate where a	available.					
Department	FY18 request	FY19	FY20	FY21	FY22	FY23	Beyond
Public Works			\$600,000				
			Build				

17PW0013

Title SIDEWALKS - ROSEWOOD AVENUE FROM BELMONT TO HAZELWOOD

Description SIDEWALKS - ROSEWOOD AVENUE FROM BELMONT TO HAZELWOOD

Walk n Bike sidewalk score 59

NashvilleNext Guiding Principles









Efficient government factors

Planning context, Project need

Sidewalk effectiveness

High



Funding estimates Including FY18 estimate where available.									
Department	FY18 request	FY19	FY20	FY21	FY22	FY23	Beyond		
Public Works			\$1,200,000						
			Build						

17PW0014

Title SIDEWALKS - 20TH AVENUE FROM ASHWOOD AVE TO LINDEN AVE

SIDEWALKS - 20TH AVENUE FROM ASHWOOD AVE TO LINDEN AVE Description

> Walk n Bike sidewalk score 67

NashvilleNext Guiding Principles









High

Efficient government factors

Planning context, Project need

Sidewalk effectiveness



	Funding estimates Including FY18 estimate where available.									
Department	FY18 request	FY19	FY20	FY21	FY22	FY23	Beyond			
Public Works	\$300,000									
	Build									

17PW0015

Title SIDEWALKS - KIRKWOOD AVENUE FROM BELMONT TO 12TH AVE

SIDEWALKS - KIRKWOOD AVENUE FROM BELMONT TO 12TH AVE Description

> Walk n Bike sidewalk score 80

NashvilleNext Guiding Principles









Efficient government factors

Planning context, Project need

Sidewalk effectiveness High



_	Funding estimates Including FY18 estimate where available.								
Department	FY18 request	FY19	FY20	FY21	FY22	FY23	Beyond		
Public Works		\$600,000							
		Build							

17PW0016

Title SIDEWALKS - ASHWOOD AVENUE FROM 18TH AVE TO 20TH AVE

Description SIDEWALKS - ASHWOOD AVENUE FROM 18TH AVE TO 20TH AVE

Walk n Bike sidewalk score 70

NashvilleNext Guiding Principles









Efficient government factors

Planning context, Project need

Sidewalk effectiveness

High



Funding estimates Including FY18 estimate where available.								
Department	FY18 request	FY19	FY20	FY21	FY22	FY23	Beyond	
Public Works			\$600,000					
			Build					

## 18PW0041

Title

Small traffic calming circles at Elmwood and 15th and Orleans and Acklen

NashvilleNext Guiding Principles









Efficient government factors

#### **Project need**

Road or intersection effectiveness High



_	Funding estimates Including FY18 estimate where available.								
Department	FY18 request	FY19	FY20	FY21	FY22	FY23	Beyond		
Public Works	\$100,000	\$150,000							
		Build/purchase							

## 18PW0042

Title

Left turn at 21st Avenue South at West Linden

NashvilleNext Guiding Principles









Efficient government factors

#### **Project need**

Road or intersection effectiveness **Medium** 



	Funding estimates Including FY18 estimate where available.								
Department	FY18 request	FY19	FY20	FY21	FY22	FY23	Beyond		
Public Works	\$850,000	\$850,000							
		Build/purchase							

#### 18PW0103

Title Stoplight at Belmont and Blair

#### NashvilleNext Guiding Principles









Efficient government factors

#### **Project need**

Road or intersection effectiveness **Medium** 

Concept Map: Centers



## **Department comments and estimates**

Public Works Road or intersection

Department comment Roadwork and traffic signal

## **Funding estimates**

Including FY18 estimate where available.

Department FY18 request FY19 FY20 FY21 FY22 FY23 Beyond

Public Works \$360,000 \$360,000

18PW0143

Title SIDEWALKS - FILL IN GAPS IN SIDEWALKS ON CHESTERFIELD AVE

Description Sidewalks - Fill in Gaps in Sidewalks on Chesterfield Avenue

Walk n Bike sidewalk score 40

NashvilleNext Guiding Principles









Efficient government factors

**Condition, Project need** 



Funding estimates Including FY18 estimate where available.									
Department	FY18 request	FY19	FY20	FY21	FY22	FY23	Beyond		
Public Works	\$300,000								

## District 18 | Allen

#### 19-18-01

Title Intersection improvement for bicyclists on Belmont Blvd between

Portland Avenue and Gale Lane

Add virtual bulb-outs (street markings and bollards) to mark off bike Description

lanes at intersections. There are approximately 18 intersections, about Planning context, Project need

half of which are offsets.

Belmont Blvd virtual bulb-outs - street markings and bollards to mark Need

> off bike lanes at intersections to prevent drivers from using the bike lane to drive around cars waiting to turn left. Jason Radinger is the

contact at Public Works.

Details There are approximately 18 intersections, about half of which are

offsets.

NashvilleNext Guiding Principles









Efficient government factors

Bike facility effectiveness

High

Concept Map: Centers



## **Department comments and estimates**

**Public Works** Bike facility

Department comment Minor improvements, multiple locations,

**Planning Commission** (Support)

Department comment Currently slated as a bike project for year 1. Funded, and in design now. Final design is intended to address this

need, but may take a different form. To be built in 2018.

**Funding estimates** 

Including FY18 estimate where available.

Department FY18 request FY20 FY21 FY22 FY23 Beyond FY19

Public Works \$250,000

## District 18 | Allen

#### 19-18-02

Title Sidewalks on Orleans Avenue from Acklen to 32nd Avenue

Description Filling in gaps in existing sidewalk on Orleans Avenue from Acklen to

32nd Avenue

Need This will require some creativity and variation on the standard sidewalk

design in order to work around trees and utility poles. This ties into a sidewalk to a bus stop, and is a very narrow street that is not safe to

step into when the sidewalk disappears.

Walk n Bike sidewalk score 100

NashvilleNext Guiding Principles











High

Efficient government factors

Planning context, Project need

Sidewalk effectiveness

Concept Map: Centers



#### Similar projects included in FY18 CIB

ProjectIDTitleAmount18PW0142SIDEWALKS - FILL IN GAPS IN SIDEWALKS ON ORLEANS AVE BETWEEN 33RD AVE S. AND ACKLEN AVE\$300,000

Relationship Similar Different end points (new request contains old request)

#### **Department comments and estimates**

Public Works Sidewalk

Department comment Design and construct sidewalk on one side.

**Planning Commission** 

(Support)

Department comment Included in the Walk n Bike Priority Sidewalk Network.

#### **Funding estimates**

Including FY18 estimate where available.

Department FY18 request FY19 FY20 FY21 FY22 FY23 Beyond

Public Works \$1,450,000

# District 18 | Allen

19-18-03

Title Sidewalk on 25th Ave S

Description Sidewalk on west side 25th Ave S. from Blair Blvd to West Linden

25th Ave sidewalk is currently in engineering design. This sidewalk Need

provides better access to Eakin School.

Walk n Bike sidewalk score 68 NashvilleNext Guiding Principles











Efficient government factors

Planning context, Project need

Sidewalk effectiveness High

Concept Map: Existing conditions



# **Department comments and estimates**

**Public Works** Sidewalk

Department comment Design and construct sidewalk on one side.

**Funding estimates** 

Including FY18 estimate where available.

Department FY18 request FY19 FY20 FY21 FY22 FY23 Beyond

Public Works \$1,450,000

# District 18 | Allen

#### 19-18-04

Title Crosswalk at Belcourt Ave. and 21st. Ave S.

Description Hillsboro Village crosswalk at Belcourt and 21st Avenue with

pedestrian activated flashing lights.

Need Cross walk would extend from the northwest corner of Belcourt and

> 21st to the driveway of Jackson's Restaurant. Overhead signal would be activated by pedestrians and would flash only when activated. This

has been pre-designed by Public Works. Cost would be: \$125,000

NashvilleNext Guiding Principles









Efficient government factors

**Project need** 

Concept Map: Centers



#### **Department comments and estimates**

**Public Works** Road or intersection

Department comment Minor improvements.

#### **Funding estimates**

Including FY18 estimate where available.

Department FY18 request FY19 FY20 FY21 FY22 FY23 Beyond

Public Works \$140,000

# District 18 | Allen

#### 19-18-05

Title Intersection and turn lane improvement at Belmount Blvd and Blair

Blvd

Need It is recognized as a need in the Belmont University Institutional

Overlay.

This is a T intersection with significant traffic from all 3 legs. Left turns Details

> are very difficult and dangerous at peak traffic hours. Neighbors have also asked if a traffic circle would work at this location. Traffic counts have been performed to show that the intersection at Belmont Blvd

and Blair Blvd warrants a traffic signal

NashvilleNext Guiding Principles











Efficient government factors

#### **Project need**

Road or intersection effectiveness **Medium** 

Concept Map: Centers



## **Department comments and estimates**

**Public Works** Road or intersection

Department comment Study traffic signal, roundabout, or other options

# **Funding estimates**

Including FY18 estimate where available.

Department FY18 request FY19 FY20 FY21 FY22 FY23 Beyond

Public Works \$25,000

Plan/Study

# District 18 | Allen

#### 19-18-06

Title Construct permeable parking along the Wedgewood Ave alley in

Hillsboro Village

Add parking within existing right-of-way along Wedgewood Ave between Efficient government factors Description

Alley 922 and 19th Ave

Need This commercial district is short on parking particularly during the

> construction of 3 projects in the Hillsboro Village area that have eliminated two surface parking lots and brought numerous

construction vehicles into the area.

Details Hillsboro Village parking along Wedgewood alley - installing concrete

> grid that grass can grow through between alley 922 and 19th Avenue so that cars can park between driveway and sidewalk, preserving

healthy trees at west end of ROW.

NashvilleNext Guiding Principles







High

**Project need** 

Road or intersection effectiveness



_	Funding estimates Including FY18 estimate where available.								
Department	FY18 request	FY19	FY20	FY21	FY22	FY23	Beyond		
Public Works		\$175,000							
		Build/purchase							

# District 18 | Allen

#### 19-18-07

Extend Belcourt Ave to Magnolia Blvd Title

Description Road extension from east end of Belcourt Ave to Magnolia Blvd.

Need This connection was suggested in the 21st Avenue Traffic Study to re-

establish the street grid that was broken up by the construction of Magnolia Blvd. With 120 new apartments and a hotel being built on

Belcourt Avenue, which is currently a dead end.

NashvilleNext Guiding Principles









Efficient government factors

**Project need** 

Concept Map: Centers



	Funding estimates Including FY18 estimate where available.									
Department	FY18 request	FY19	FY20	FY21	FY22	FY23	Beyond			
Public Works		\$325,000								
		Build/purchase								

## District 18 | Allen

#### 19-18-08

Title Add traffic signal at Portland Ave. and 21st Ave. S.

Description Portland and 21st traffic signal as recommended in 21st Avenue

traffic study.

Need This intersection does not have a safe way to turn left off or on to

Portland Avenue. Because the adjacent intersection at Fairfax and Magnolia does not provide an entrance into the Hillsboro West End

Neighborhood, that traffic is shunted over to Portland.

Details Portland and 21st traffic signal as recommended in 21st Avenue

traffic study and sketched up by Littlejohn Engineering.

NashvilleNext Guiding Principles









Efficient government factors

**Project need** 

Road or intersection effectiveness

Low

Concept Map: Centers



#### **Department comments and estimates**

Public Works Road or intersection

Department comment Roadwork and traffic signal

#### **Funding estimates**

Including FY18 estimate where available.

Department FY18 request FY19 FY20 FY21 FY22 FY23 Beyond

Public Works \$800,000

## District 18 | Allen

#### 19-18-09

Title Upgrade stormwater system drainage at Alley 804

Description Between 25th Avenue and Natchez Trace. Includes paving the alley

Alley 804 stormwater drainage leads to undersized structure behind Need

> 2509 Fairfax that is causing flooding in the yard at 2509 as well as standing water. Ricky Swift has walked this with me, but we have not

come up with a solution. Neighbors continue to ask for help.

upgrade stormwater system draining alley and then regrade alley or Details

pave as appropriate

NashvilleNext Guiding Principles









Efficient government factors

Planning context, Project need

Stormwater effectiveness High

Concept Map:



#### **Department comments and estimates**

Water & Sewer Stormwater

Department comment Metro Water Services / Stormwater - This project is currently planned as a capital improvement project (CIP) and

is currently scheduled for FY22. This is within the Kerrigan combined sewer system so this will require

coordination with Clean Water Nashville.

#### **Funding estimates** Including FY18 estimate where available. Department FY18 request FY19 **FY20** FY21 FY23 Beyond Water & Sewer \$325,000 Build/purchase

## District 18 | Allen

#### 19-18-10

Title Repave Blair from 21st to Chesterfield

Description Repaving for better stormwater run-off with improvements to

crosswalks across Blair at 24th and 25th

Need improve unsafe pooling that occurs in patches/low spots. Renovation |

Is project in department master plan? on-going paving and storm water Road or intersection effectiveness Medium

improvements

Details Repaving for better stormwater run-off with improvements to

crosswalks across Blair at 24th and 25th - submitted separately, but

should be coordinated.

NashvilleNext Guiding Principles











Efficient government factors

**Project need** 

Concept Map: Centers



#### **Department comments and estimates**

**Public Works (Lead)** Road or intersection

Department comment Paving & drainage improvements

Water & Sewer (Aware) Stormwater

Department comment This is a Public Works initiative. Public Works would cover all costs/expenses associated with Stormwater as it

> relates to these projects described above. Metro Water Services / Stormwater is aware.

**Funding estimates** 

Including FY18 estimate where available.

Department FY18 request FY21 FY22 FY23 Beyond FY20

Public Works \$525,000

# District 18 | Allen

#### 19-18-11

Title Refresh crosswalk at Blair and 25th Avenue

Description Include new striping and new crossing bollard.

Need Refresh existing crosswalk at Blair and 25th with new striping and new

crossing bollard, both of which are badly faded and bollard not legible

Details school route needs crosswalk upgraded. Renovation | Is project in

department master plan? WalkNBike

NashvilleNext Guiding Principles









High

cessibility Prosperity Neighborhoods Education Environment

Efficient government factors

Project need

Sidewalk effectiveness

Concept Map: Existing conditions



#### **Department comments and estimates**

Public Works Sidewalk

Department comment Minor improvements.

#### **Funding estimates**

Including FY18 estimate where available.

Department FY18 request FY19 FY20 FY21 FY22 FY23 Beyond

Public Works \$5,000

# District 18 | Allen

#### 19-18-12

Title Relocate the crosswalk at Blair and 24th to the west side of 24th

Description This will connect to the existing sidewalk system on 24th.

Relocate the crosswalk at Blair and 24th to the west side of 24th in Need

order to connect to the existing sidewalk system on 24th. There is no

sidewalk on 24th where the crosswalk is currently located.

Details should be done in coordination with repaving of Blair and updates to

crosswalk at 25th. may require installation of ADA ramp. Renovation |

Is project in department master plan? WalkNBike

NashvilleNext Guiding Principles











Efficient government factors

**Project need** 

Sidewalk effectiveness

High

Concept Map: Existing conditions



# **Department comments and estimates**

**Public Works** Sidewalk

Department comment Minor improvements.

# **Funding estimates**

Including FY18 estimate where available.

Department FY18 request FY19 FY20 FY21 FY22 FY23 Beyond

Public Works \$5,000

# District 18 | Allen

#### 19-18-13

Essex Place Alley pavement between 25th Ave S and Natchez Trace Title

Pave or resurface the Essex Place alley between 25th Ave S. and Need Natchez Trace (805 or 806) to prevent gravel washouts when it rains.

Details Two blocks long. Renovation | Is project in department master plan?

On-going paving

NashvilleNext Guiding Principles









Efficient government factors

**Project need** 

Concept Map: Existing conditions



Funding esti	<b>mates</b> 3 estimate where a	available.					
Department	FY18 request	FY19	FY20	FY21	FY22	FY23	Beyond
Public Works		\$25,000					
		Build/purchase					

# District 18 | Allen

19-18-14

Title Sidewalk improvement and extension on Marlborough Ave. from

Chesterfield Ave. to Acklen Ave.

Description Replace existing asphalt sidewalk with concrete on Marlborough Ave

from Chesterfield Ave and extend additional block to Acklen Ave

Need connect existing sidewalks on Love Circle, Fairfax, and Chesterfield

Details New facility | Is project in department master plan? WalkNBike

Walk n Bike sidewalk score 50

NashvilleNext Guiding Principles









Efficient government factors

Planning context, Project need

Sidewalk effectiveness

High

Concept Map: Centers



#### **Department comments and estimates**

Public Works Sidewalk

Department comment Design and construct sidewalk on one side.

**Funding estimates** 

Including FY18 estimate where available.

Department FY18 request FY19 FY20 FY21 FY22 FY23 Beyond

Public Works \$1,330,000

## District 18 | Allen

#### 19-18-15

Title Construct sidewalks on Acklen Ave

Description From Love Circle to 32nd Ave

connect existing Love Circle Sidewalk to other sidewalks in the Need

neighborhood. New facility | Is project in department master plan?

WalkNBike

Details at the least this should extend from the point of Acklen Avenue and

> Love Circle across the green space at the top of Marlboro Avenue so provide a safe way to get from Love Circle to the other side of Acklen and over to Marlboro. If possible, it should extend to 32nd Avenue to complete the sidewalk network along Belcourt and the rest of Acklen.

Walk n Bike sidewalk score 65 NashvilleNext Guiding Principles











High

Efficient government factors

Planning context, Project need

Sidewalk effectiveness

Concept Map: Centers



#### Similar projects included in FY18 CIB

ProjectID Title **Amount** 

14PW0007 SIDEWALKS - EXTENSION OF SIDEWALKS ON ACKLEN AVE AND LOVE CIRCLE \$1,800,000

Relationship Similar Included in older project.

#### **Department comments and estimates**

**Public Works** Sidewalk

Department comment Design and construct sidewalk on one side.

#### **Funding estimates**

Including FY18 estimate where available.

Department FY18 request **FY20** FY21 FY22 Beyond

Public Works \$1,660,000

# District 19 O'Connell

FY18 requests **16** 

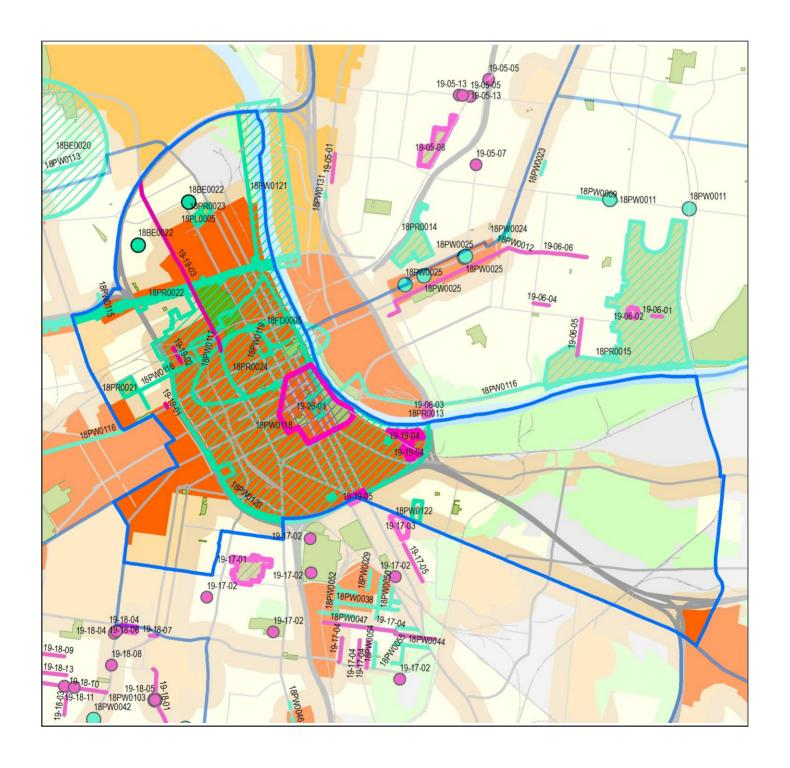
FY19 requests 5

## **Map of Council requests**

O Council district

Request in FY18 CIB

O FY19 request



#### 09WS0002

OMOHUNDRO WATER TREATMENT COMPLEX / REYER PUMPING Title

**STATION** 

INCLUDES INCREASING CLEAR WELL CAPACITY, RAW WATER PUMPING Efficient government factors Description

STATION / FLOOD MITIGATION, TREATMENT IMPROVEMENTS TO MEET Condition, Planning context, Project need

REGULATIONS.

NashvilleNext Guiding Principles







Concept Map: Existing conditions



Funding esting Including FY18	<b>mates</b> Bestimate where a	available.					
Department	FY18 request	FY19	FY20	FY21	FY22	FY23	Beyond
Water & Sewer	\$1,050,000	\$4,850,000	\$5,000,000	\$1,200,000	\$16,100,000	\$16,050,000	
	Build	Build	Build	Build	Build	Build	

#### 17PW0017

Title PARKING FACILITY - TO BE USED FOR FARMERS MARKET AND THE

ADJACENT TENNESSEE STATE MUSEUM

Description PARKING FACILITY - TO BE USED FOR FARMERS MARKET AND THE

ADJACENT TENNESSEE STATE MUSEUM

## NashvilleNext Guiding Principles



Efficient government factors

**Project leveraging, Project need** 

Concept Map: Centers



Funding esti	mates 3 estimate where a	available.					
Department	FY18 request	FY19	FY20	FY21	FY22	FY23	Beyond
Public Works	\$20,000,000						
	Build						

#### 18BE0022

Title

Establish an urban school pathway using Buena Vista Elementary and the Fehr School

#### NashvilleNext Guiding Principles









Efficient government factors

#### **Project need**

#### Concept Map: Centers



#### **Department comments and estimates**

#### **MNPS**

Department comment

MNPS does not own the Fehr building. We would have to purchase it from Metro Government. Buena Vista is the zoned school in the neighborhood. It is at 63% capacity and so has room for growth, if growth were to occur within the zone. Buena Vista is in the Pearl-Cohn cluster and has a pathway to John Early Middle School. John Early is at 66.1% and so has room for growth, if growth were to occur within the zone. At this time, we do not foresee a need for additional elementary or middle school space in the referenced area.

#### 18FD0005

Title Update Fire Station #2

#### NashvilleNext Guiding Principles







Efficient government factors

#### Condition, Planning context, Project need

#### Concept Map: Centers



#### **Department comments and estimates**

#### **Fire Department**

Department comment

NFD is funding Station 2 relocation through existing Master Plan funding from FY16 and/or FY17. NFD is actively working with General Services to finalize the location and layout of the station.

A request was submitted for a mid-year review of CIB to include an additional \$10 million to continue the project for Station #2, based on previous estimates of \$10 million (not to include land acquisition costs) to build a new Station 2.

# Funding estimates Including FY18 estimate where available. Department FY18 request FY19 FY20 FY21 FY22 FY23 Beyond Fire Department \$10,000,000 Build/purchase

#### 18PR0021

Title

Improvements to Watkins Park

NashvilleNext Guiding Principles









Efficient government factors

Project need

Park effectiveness

Low

Concept Map: Centers



Funding esti	<b>mates</b> 3 estimate where a	available.					
Department	FY18 request	FY19	FY20	FY21	FY22	FY23	Beyond
Parks		\$1,000,000					
		Build/purchase	е				

#### 18PR0022

Title

Establish a pocket park on Jefferson Street to comemorate Civil Rights

NashvilleNext Guiding Principles











Efficient government factors

#### **Project need**

Concept Map: Centers



## **Department comments and estimates**

**Parks** 

Department comment

Preliminary design funding allocated in FY18. This will result in a cost estimate for design and construction available in spring 2018.

#### 18PR0023

Title Improve playground at Morgan Park and add a dog park

NashvilleNext Guiding Principles









Efficient government factors

#### **Project need**

Park effectiveness

Medium

Concept Map: Centers



#### **Department comments and estimates**

Parks Park

Department comment Cost estimate below includes one new playground for older age groups to be located on the terraced lawn, general

landscaping and site amenities.

Constrained site for dog park. Glad to explore alternate site opportunities in area.

#### **Funding estimates**

Including FY18 estimate where available.

Department FY18 request FY19 FY20 FY21 FY22 FY23 Beyond
Parks \$150,000
Build/purchase

#### 18PR0024

Title

Greenway connecting Capitol View to Riverfront

#### NashvilleNext Guiding Principles







Efficient government factors

#### **Project need**

Concept Map: Centers



#### **Department comments and estimates**

**Parks** 

Department comment A detailed route analysis that identifies opportunities and constraints including necessary property acquisitions

and costs is required.

# Funding estimates Including FY18 estimate where available. Department FY18 request FY19 FY20 FY21 FY22 FY23 Beyond Parks \$25,000 Plan/Study

#### 18PW0115

Title

Construct three caps across I-40 along Jefferson St

NashvilleNext Guiding Principles









Efficient government factors

#### **Project need**

Concept Map: Centers



Funding estinated including FY18	<b>mates</b> B estimate where	available.					
Department	FY18 request	FY19	FY20	FY21	FY22	FY23	Beyond
Public Works		\$100,000					
		Plan/Study					

#### 18PW0116

Title Upgrade the Music City Bikeway, including providing lighting

NashvilleNext Guiding Principles







High

Efficient government factors

#### **Project need**

Bike facility effectiveness

Concept Map: Green network



#### **Department comments and estimates**

Public Works Bike facility

Planning Commission

(Support)

Department comment Currently slated as a bike project for year 1 (aside from the lighting portion). Funded, and will be built in 2018.

Funding esting Including FY18	<b>mates</b> s estimate where a	available.					
Department	FY18 request	FY19	FY20	FY21	FY22	FY23	Beyond
Public Works		\$35,000					_
		Plan/Study					

#### 18PW0117

Upgrade streetscape and sidewalks on James Robertson Parkway Title

From the Municipal Courthouse to Church St Description

#### NashvilleNext Guiding Principles









High

Efficient government factors

#### **Project need**

Sidewalk effectiveness

Concept Map: Centers



#### **Department comments and estimates**

**Public Works** Sidewalk

Department comment Engineering study required before budget can be developed.

#### **Funding estimates**

Including FY18 estimate where available.

Department FY18 request FY20 FY21 FY22 FY23 Beyond FY19

Public Works \$2,200,000 \$75,000

Plan/Study

#### 18PW0118

Title Create an Urban Bike Center in downtown

NashvilleNext Guiding Principles









Efficient government factors

Planning context, Project need

Concept Map: Centers



#### **Department comments and estimates**

Public Works Bike facility

Department comment Engineering study required before budget can be developed.

**Planning Commission** 

(Support)

Department comment Currently slated as a bike project for year 2. Assuming y2 bikeway funding, this will be completed 2018-19.

Funding esting Including FY18	<b>mates</b> Sestimate where a	available.					
Department	FY18 request	FY19	FY20	FY21	FY22	FY23	Beyond
Public Works		\$55,000					
		Plan/Study					

#### 18PW0119

Title Pedestrian, bicycle, and transit improvements around Music City

Central

Description Short-term projects such as signalization and markings to complete

key intersections and crossings that serve Music City Central.

NashvilleNext Guiding Principles









Efficient government factors

Planning context, Project need

Bike facility effectiveness Medium

Concept Map: Centers



#### **Department comments and estimates**

**Public Works** Sidewalk, Bike facility

Engineering study required before budget can be developed. Department comment

**Planning Commission** 

(Support)

Department comment Currently slated as a bike project for year 2. Assuming y2 bikeway funding, this will be completed 2018-19.

	Funding estimates Including FY18 estimate where available.								
Department	FY18 request	FY19	FY20	FY21	FY22	FY23	Beyond		
Public Works		\$300,000							
		Plan/Study							

#### 18PW0120

Title

Construct a cap over I-40 along the Gulch.

#### NashvilleNext Guiding Principles







Efficient government factors

#### **Project need**

Concept Map: Centers



Funding esti	<b>mates</b> 3 estimate where a	available.					
Department	FY18 request	FY19	FY20	FY21	FY22	FY23	Beyond
Public Works		\$100,000					
		Plan/Study					

#### 18PW0121

Title

Construct a pedestrian bridge across the Cumberland River connecting East Germantown to the East Bank north

NashvilleNext Guiding Principles











Efficient government factors

#### Project need

Bike facility effectiveness

Medium

Concept Map: Centers



#### **Department comments and estimates**

Public Works Bike facility

#### **Funding estimates**

Including FY18 estimate where available.

Department FY18 request FY19 FY20 FY21 FY22 FY23 Beyond

Public Works \$75,000

Plan/Study

#### 18PW0122

Title

Create a community kiosk for accessing information and services for Codes and Public Works at Napier

NashvilleNext Guiding Principles







Efficient government factors

#### **Project need**

Concept Map: Existing conditions



Funding esti	<b>mates</b> B estimate where a	available.					
Department	FY18 request	FY19	FY20	FY21	FY22	FY23	Beyond
Public Works		\$25,000					
		Plan/Study					

# District 19 | O'Connell

#### 19-19-01

Extend 14th Avenue N to Charlotte Ave Title

Need Connectivity. Road or sidewalk only to be determined.

This would be extending 14th Ave N to reconnect to Charlotte Ave. New Details

facility | Is project in department master plan? I don't believe that it is.

NashvilleNext Guiding Principles









Efficient government factors
Project need

Road or intersection effectiveness

High

Concept Map: Centers



	Funding estimates Including FY18 estimate where available.									
Department	FY18 request	FY19	FY20	FY21	FY22	FY23	Beyond			
Public Works		\$350,000								
		Build/purchase								

# District 19 | O'Connell

19-19-02

Construct pedestrian connection from Hope Gardens to Capitol View Title

Description Includes tunnel under railroad, from 11 Ave N to Capitol View.

Need Connectivity

This would be a pedestrian tunnel under the railroad, connecting Hope Details

Gardens to Capitol View. New facility | Is project in department master

plan? Not to my knowledge.

Walk n Bike sidewalk score 75 NashvilleNext Guiding Principles











Sidewalk effectiveness

Medium

Concept Map: Centers



#### **Department comments and estimates**

**Public Works** Sidewalk

Department comment Engineering study required before budget can be developed.

**Funding estimates** 

Including FY18 estimate where available.

Department FY18 request FY19 FY20 FY21 FY22 FY23 Beyond

Public Works \$40,000

Plan/Study

## District 19 | O'Connell

#### 19-19-03

Title Reconstruct Rosa L Parks Blvd from James Robertson to I-65

Description To full Green and Complete Streets standard.

Need Connectivity

Details Implement full Green and Complete Streets treatment of Rosa L Parks

> Blvd, eliminating on-street parking in the process. Renovation | Is project in department master plan? It is sort of in the Downtown

Multimodal Mobility Study.

NashvilleNext Guiding Principles











Efficient government factors

#### Planning context, Project need

Bike facility effectiveness

Low

Concept Map: Centers



<b>Department comments and estimates</b>
--

**Public Works** Road or intersection, Sidewalk, Bike facility

Department comment Engineering/planning study to determine purpose and need of road improvements. Significant community input

effort required.

**Planning Commission** 

(Support)

Department comment This project is in the WalknBike plan, but is not funded or planned for years 1 or 2. Could possibly be a year 3/4/5

project.

# **Funding estimates**

Including FY18 estimate where available.

Department FY18 request FY19 FY20 FY21 FY22 FY23 Beyond

Public Works \$60,000

Plan/Study

# District 19 | O'Connell

#### 19-19-04

Title Construct new riverfront park southeast of Rolling Mill Hill

Need Riverfront redevelopment. New facility | Is project in department

master plan? It's possible that this land was included in Plan to Play,

but it is not yet in the CIB.

Details Metro acquired land along the river that would be suitable for a park.

NashvilleNext Guiding Principles





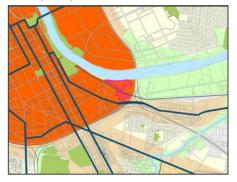




Efficient government factors

## Planning context

#### Concept Map: Centers



#### **Department comments and estimates**

Parks Park, Greenway

Department comment Master plan is funded and will begin in 2018. Plan will result in cost estimates for development.

# District 19 | O'Connell

#### 19-19-05

Title Parking facility under the I-40 overpass south of downtown

Need

This would be a public parking facility located under the I-40 overpass Details

south of downtown. It would require coordination with TDOT.

NashvilleNext Guiding Principles









Efficient government factors

**Project need** 

Concept Map: Centers



Funding estimates Including FY18 estimate where available.											
Department	FY18 request	FY19	FY20	FY21	FY22	FY23	Beyond				
Public Works		\$500,000									
		Build/purchase									

# District 20 Roberts

FY18 requests 4

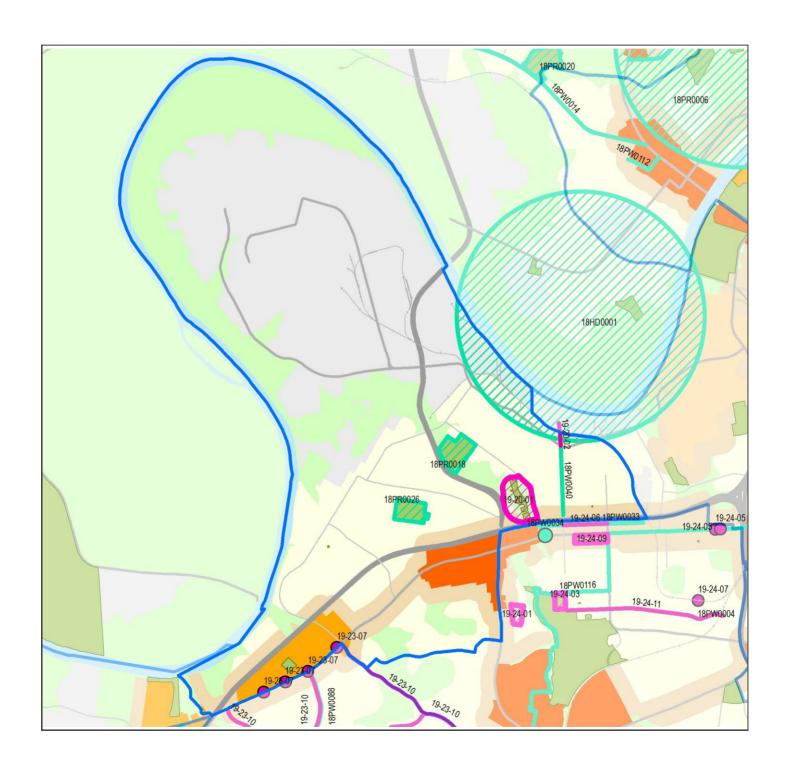
FY19 requests 2

# **Map of Council requests**

O Council district

O Request in FY18 CIB

O FY19 request



Included in FY18 CIB District 20 | Roberts

#### 17PW0018

Title BRIDGES - CONSTRUCT BRIDGE AT THE WEST END OF ROBERTSON

ROAD NORTH TO CENTENNIAL BLVD

Description BRIDGES - CONSTRUCT BRIDGE AT THE WEST END OF ROBERTSON

ROAD NORTH TO CENTENNIAL BLVD

NashvilleNext Guiding Principles









Low

Efficient government factors

**Project need** 

Road or intersection effectiveness

Concept Map: Existing conditions



Funding estimates Including FY18 estimate where available.											
Department	FY18 request	FY19	FY20	FY21	FY22	FY23	Beyond				
Public Works	\$4,700,000										
	Build										

# Included in FY18 CIB District 20 | Roberts

#### 18PR0018

Title Retrofit the regional center at West Park

NashvilleNext Guiding Principles









Efficient government factors

Planning context, Project need

Community center effectiveness Medium

Concept Map: Green network



#### **Department comments and estimates**

Parks Community center

Department comment Consistent with Plan to Play. Cost estimate is for preliminary planning only. Preliminary planning would result in

cost estimate for design and construction.

# Funding estimates Including FY18 estimate where available. Department FY18 request FY19 FY20 FY21 FY22 FY23 Beyond Parks \$12,500,000 \$175,000 Plan/Study

#### Included in FY18 CIB District 20 | Roberts

#### 18PR0026

Title Add a dog park to Charlotte Park NashvilleNext Guiding Principles







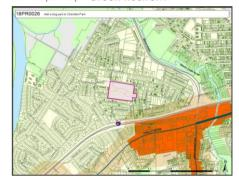


Efficient government factors

Planning context, Project need

Park effectiveness High

Concept Map: Green network



#### **Department comments and estimates**

**Parks** 

Department comment Consistent with Plan to Play

#### **Funding estimates**

Including FY18 estimate where available.

Department FY18 request FY19 FY20 FY21 FY22 FY23 Beyond

\$750,000 Parks \$750,000

#### Included in FY18 CIB District 20 | Roberts

#### 18PW0040

Title 51st Avenue complete street

> Walk n Bike sidewalk score 58

#### NashvilleNext Guiding Principles









Efficient government factors

#### Condition

Concept Map: Centers



#### **Department comments and estimates**

**Public Works** Road or intersection, Sidewalk, Bike facility

Department comment Bikeway project has been completed.

**Planning Commission** 

(Support)

Department comment Complete

# District 20 | Roberts

#### 19-20-01

Need

Details

Title Home buyouts and depaying in the Nations

Description Along Rome Ave, Hite Street, Delray Court, Delray Drive, Winn Ave,

Conway St, and Illinois Ave.

As explained to me by Director Potter, a lot of the Nations doesn't have any sewer or stormwater capacity. I've been told it's up to a 200 million

dollar

fix (that is including my entire district, not just the Nations). I'm proposing that we buy the houses that are closest to Richland Creek as opposed to fixing the water/sewer problem in those areas.

The houses average between 25K-215k per house (I can supply that information if needed). If we bought these houses at an average cost per house of 160K, it would cost us \$12,640,000. If we have to fix the current issues on those streets, the cost is astronomical and the houses are unsellable because of the lot size and the GIS lines. We could possibly get help from FEMA to absorb some of these costs. If you are trying to find these streets on a map, it appears that there are more houses than there are because a lot have been torn down or have fallen down

We buy 6 streets for \$12,640,000 or to pay to dig up the streets and start laying sewer and stormwater in areas that won't ever be gentrified because the GIS map run through them now. Most of the houses I'm referring to were under water in 2010.

The new flood maps have made these houses unsellable. The GIS lines run right through the middle of their yards. These are modest houses that are 800-1000sf and most of them still have mold on the sides of the house from where they were under water in 2010. These are lots that won't ever be bought by developers so the owners are forced to keep them or let them delapidate. We would be doing a service to the citizens and the area by buying these up instead of pouring money into fixing the water/sewer/stormwater problems. PLUS, it will enlarge England Park and allow us to finally have a strait shot connecting England Park to West Park.

NashvilleNext Guiding Principles











Efficient government factors

Planning context, Project leveraging, **Project need** 

Stormwater effectiveness

Medium



**Department comments and estimates** 

# District 20 | Roberts

Water & Sewer (Lead)	Stormwater
Department comment	The Council member provided the purchase price only for 79 homes in the area she has described. In order to not leave an island of homes at the edge of Briley Parkway the number of homes to purchase would rise to 97. The project cost will involve removal of asbestos and other regulated materials, the demolition of the homes, and the clean up and restoration of the properties. We typically add 30% to the sale price for demo and restoration. The total project cost for the 79 homes as described by the council member is 79 homes $x $160,000 / home x 1.3 = $16,432,000$ . To add the homes along Briley Parkway the total cost would be 97 homes $x $160,000 / home x 1.3 = $20,176,000$ . As a potential future funding source, the U S Army Corps of Engineers has identified 24 of these homes in a currently unfunded potential project to be cost shared through the COE at a split of 65% federal, $35\%$ local. If the COE project comes to fruition the total price of the project would be reduced by 24 homes $x = 160,000 / home x = 1.3 \times 0.65 = 100,000 / home x = 1.3 \times 0.65 = 100,000 / home x = 100,000$
Parks (Aware)	Park
Department comment	Proposed land acquisition is consistent with Plan to Play. Metro Water Services leads and funds flood buyout acquisition.

	Funding estimates Including FY18 estimate where available.									
Department	FY18 request	FY19	FY20	FY21	FY22	FY23	Beyond			
Water & Sewer		\$20,176,000								
		Build/purchase								

# District 20 | Roberts

#### 19-20-02

Details

Title Extend 51st Avenue N from Centennial Blvd to the railroad track

Description Approximately two blocks within existing right of way. Build to complete street standard.

Need On 51st Avenue North, running north from Centennial Boulevard to the railroad track, a two (2) block extension of the Complete Street

completed earlier in 2017 (to include street widening and sidewalk installation). This project will widen the northern part of 51st Ave which will allow for a larger turning radius for 18 wheelers, create parking for all of the burgeoning businesses that have emerged on the eastern side of that block and it will give an entry point for the newly gifted 10

acre park under the silo.

On 51st Avenue North, running north from Centennial Boulevard to the railroad track, a two (2) block extension of the Complete Street completed earlier in 2017 (to include street widening and sidewalk installation). No one anticipated the amount of growth and density that would happen in that two block area on 51st Ave, North of Centennial Blvd and South of the railroad tracks.

The explosion of growth in this 2 block area includes Frothy Monkey, Nickey's Coal Fired Grille, Project 615, a new version of the Patterson House, another large restaurant, Fashionable, yoga studio, spa, Southern Grist Brewery, Juice store, Dollar General, Photography studio, and more. This high density that requires parking, coupled with the intensity of having 18 wheelers full of gasoline using the same block, has created an impasse. It's imperative that the road gets widened both for safety and the viability of the businesses that have moved to the Nations with the understanding that they would have street parking.

Walk n Bike sidewalk score 45 NashvilleNext Guiding Principles











Efficient government factors

### Planning context, Project need

Road or intersection effectiveness **Medium** 

Concept Map: Existing conditions



Funding estimates Including FY18 estimate where available.									
Department	FY18 request	FY19	FY20	FY21	FY22	FY23	Beyond		
Public Works		\$900,000							
		Build/purchase							

# District 22 Weiner

FY18 requests 6

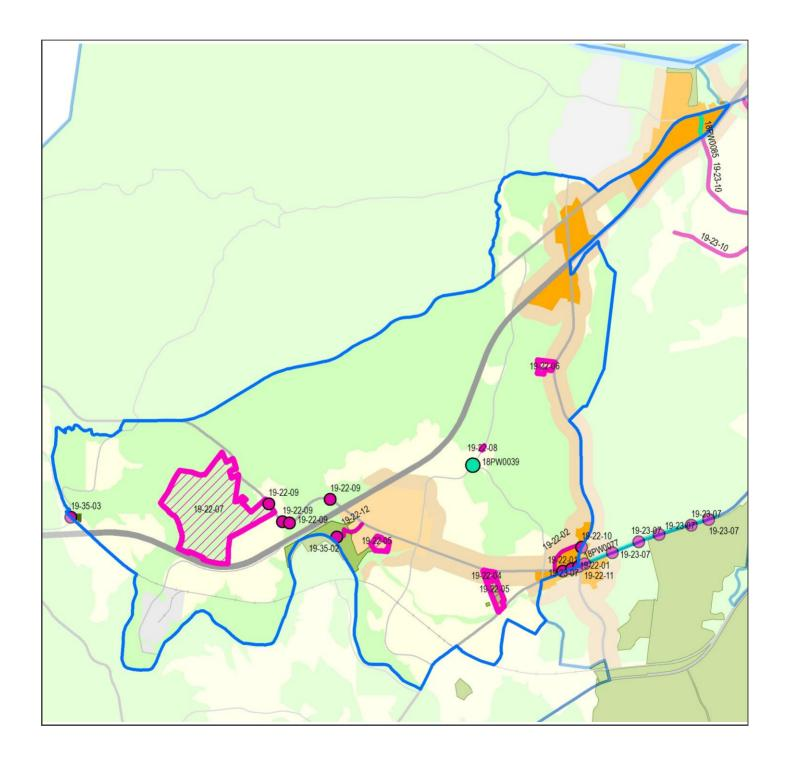
FY19 requests **11** 

# **Map of Council requests**

O Council district

O Request in FY18 CIB

O FY19 request



### 09BE0006

Title BELLEVUE MIDDLE RENOVATION

Bellevue Middle School - Renovate Facility Description

### NashvilleNext Guiding Principles











Efficient government factors

Condition, Planning context, Project need

Concept Map: Existing conditions



Funding esti	<b>mates</b> 3 estimate where	available.					
Department	FY18 request	FY19	FY20	FY21	FY22	FY23	Beyond
MNPS					\$21,540,000	0	
					Build		

### 13BE0007

Title GOWER ELEMENTARY RENOVATION

Description Gower Elementary Renovation

NashvilleNext Guiding Principles









Efficient government factors

Condition, Planning context, Project need

Concept Map: Centers



Funding esti	<b>mates</b> 3 estimate where a	available.					
Department	FY18 request	FY19	FY20	FY21	FY22	FY23	Beyond
MNPS						\$17,970,000	)
						Build	

### 13PW0006

Title RIVER PLANTATION ROUNDABOUT

Description From intersection of Sawyer Brown Rd toTodd Pries Dr. Eng,

Construction. New Project Initiated by Councilmember 2012.

NashvilleNext Guiding Principles









Efficient government factors

**Project need** 

Road or intersection effectiveness **Medium** 

Concept Map: Existing conditions



	Funding estimates Including FY18 estimate where available.									
Department	FY18 request	FY19	FY20	FY21	FY22	FY23	Beyond			
Public Works	\$500,000									
	Build									

### 17PW0002

Title OLD HARDING FROM HWY 70 TO LEARNING LN

Description Reconstruct and Widen approx. 3 miles including 3 lanes with curb,

gutter, sidewalks, bike lanes, drainage, 2-box culverts, 1-rail crossing,

2-signalized intersections, Engineering & ROW phases

Walk n Bike sidewalk score 73

NashvilleNext Guiding Principles











Efficient government factors

Planning context, Project need

Sidewalk effectiveness

Low

Concept Map: Centers



	Funding estimates Including FY18 estimate where available.										
Department	FY18 request	FY19	FY20	FY21	FY22	FY23	Beyond				
Public Works	\$1,770,000	\$4,425,000	\$4,425,000								
	Build	Build	Build								

### 17PW0019

Title HICKS ROAD - WIDEN BETWEEN SAWYER BROWN ROAD AND HWY 70

Description HICKS ROAD - WIDEN BETWEEN SAWYER BROWN ROAD AND HWY 70.

ENGINEERING, ROW ACQUISITION, CEI INSPECTION AND

CONSTRUCTION

NashvilleNext Guiding Principles



Efficient government factors

### **Project need**

Road or intersection effectiveness Low

Concept Map: Centers



	Funding estimates Including FY18 estimate where available.									
Department	FY18 request	FY19	FY20	FY21	FY22	FY23	Beyond			
Public Works	\$11,190,000									
	Build									

### 18PW0039

Title

Sawyer Brown and Hicks Rd. intersection improvement (Triangle+bottleneck)

NashvilleNext Guiding Principles



Efficient government factors

### **Project need**

Road or intersection effectiveness **Medium** 

Concept Map: Existing conditions



	Funding estimates Including FY18 estimate where available.									
Department	FY18 request	FY19	FY20	FY21	FY22	FY23	Beyond			
Public Works	\$300,000	\$300,000								
		Build/purchase								

# District 22 | Weiner

### 15PW0015

Title Belle Forest Circle Streetscaping

Need Safety. Expansion | Is project in department master plan? Yes - Belle

Forest Streetscaping

Details This is part of a request for the streetscaping of Belle Forest Circle and

wanted to include this as a placeholder in case there was insufficient funding for lighting. Belle Forest Circle was ushered into the USD in

2011 and should have street lights but don't.

NashvilleNext Guiding Principles











Efficient government factors

### Planning context, Project need

Sidewalk effectiveness High

Concept Map: Centers



# **Department comments and estimates**

Public Works Road or intersection, Sidewalk

Department comment Sidewalk to be constructed Spring 2018. Cost is for design and installation of lighting.

# **Funding estimates**

Including FY18 estimate where available.

Department FY18 request FY19 FY20 FY21 FY22 FY23 Beyond

Public Works \$1,350,000 \$120,000

Build/purchase Build/purchase

# District 22 | Weiner

### 16BE0014

Title Replace Hillwood High School

Build the new high school in Bellevue Need

Next steps to include design and build. New facility | Is project in Details

department master plan? Yes

NashvilleNext Guiding Principles







Beyond



Efficient government factors

FY23

**Condition, Planning context, Project need** 

### **Department comments and estimates**

### **MNPS**

MNPS

Department comment Funding for construction will be included in year 1 of the CIB proposed to the Board of Education. Design is

currently underway. Mayor and Council approved land purchase last FY and Land has been purchased.

#### **Funding estimates** Including FY18 estimate where available. Department FY18 request FY19 FY20 FY21 FY22

\$82,980,000 Build/purchase

# District 22 | Weiner

### 18PR0040

Title Red Caboose Playground Rebuild

Need Safety, poor condition: this is for additional money if what we allocated

previously is insufficient to complete the project as we would like to

move the caboose to the front of the park also

Details As above, I wanted to add additional funding just in case as we have a

large swath of area to rebuild for a substantially growing community that uses the playground that is currently in awful condition (a child has already been injured). Additionally, we want to move the caboose to the front of the property as to reduce the vandalism and bad behavior that happens at the current location which is hidden from

view.

NashvilleNext Guiding Principles







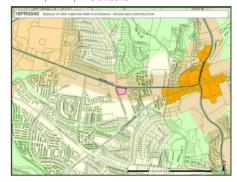


Efficient government factors

### Project need

Park effectiveness Medium

Concept Map: Centers



# **Department comments and estimates**

**Parks** Park

# Funding estimates

Including FY18 estimate where available.

Department FY18 request FY19 FY20 FY21 FY22 FY23 Beyond

Parks \$500,000 \$550,000

Build/purchase Build/purchase

# District 22 | Weiner

#### 19-22-01

Title Intersection of Old Harding Pike and Highway 70 South

Description Improve traffic flow off and onto Old Harding Pike.

Need Safety and traffic flow is an ongoing problem that is only worsening

Details Rework the flow off and on Old Harding Pike | Is project in department

master plan? We have already requested funding for widening Old

Harding Pike but see this as a necessary first step.

Planning note Planning intends to propose a transportation study for this area for

FY19 CIB.

NashvilleNext Guiding Principles









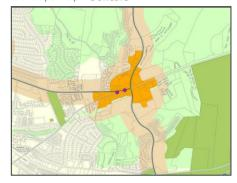


Efficient government factors

### Planning context, Project need

Sidewalk effectiveness Low

Concept Map: Centers



### Similar projects included in FY18 CIB

ProjectID Title Amount

17PW0002 OLD HARDING FROM HWY 70 TO LEARNING LN \$10,620,000

Relationship Related

### **Department comments and estimates**

**Public Works** Road or intersection, Sidewalk

Department comment Include in Planning Dept's area study.

**Planning Commission** 

Department comment Include in corridor study of Old Harding.

### **Funding estimates**

Including FY18 estimate where available.

Department FY18 request FY19 FY20 FY21 FY22 FY23 Beyond

Public Works \$100,000

Plan/Study

# District 22 | Weiner

### 19-22-05

Title Construct dog park in District 22

Description Potential locations at new community center, at the old community

center, or at the new fire hall/Red Caboose Park.

Need Overflow of the dog park on Vaughn Rd in West Nashville. New facility

| Is project in department master plan? No

Details Metro already owns this property and will be rebuilding the firehall

there. I have not seen the final drawings but believe there may be sufficient property to fence off an area for a dog park. There is water

on the property that would need to be accessed for the dogs.

NashvilleNext Guiding Principles









Efficient government factors

**Project need** 

Park effectiveness

Medium

Concept Map: Centers



	Funding estimates Including FY18 estimate where available.									
Department	FY18 request	FY19	FY20	FY21	FY22	FY23	Beyond			
Parks		\$750,000								
		Build/purchase								

# District 22 | Weiner

### 19-22-06

Title West Nashville Convenience Center and Collection Center

Need See 12PW0043 for West Nashville Convenience Center and Collection Center. It has long been a concern in the entire Western part of the

county that there is no facility within a reasonable distance to support this need. Our Bellevue Clean Up Days are extremely well used and so we know this is a substantial need. There is a possible location that, if the community agrees to it, would serve as both a convenience and collection site. Funds are already allocated at \$2.5 mil and this will

include another \$2 mil for additional site work that may be required.

Details See above; New facility | Is project in department master plan? Yes

NashvilleNext Guiding Principles



Efficient government factors

### **Project need**

Concept Map: Green network



	Funding estimates Including FY18 estimate where available.									
Department	FY18 request	FY19	FY20	FY21	FY22	FY23	Beyond			
Public Works		\$6,600,000								
		Build/purchase								

# District 22 | Weiner

### 19-22-08

Title Landscape triangle at Sawyer Brown Rd and New Sawyer Brown Rd.

Description Plant native vegetation and add neighborhood marker.

Need Clean up an eyesore for easier maintenance. it's not a facility; it's a

landscape | Is project in department master plan? No

Details We need to plant Tn trees/shrubs and landscape this eyesore. If

possible I'd like to see if we can find stone that could be erected as the other entry points to Bellevue are as well. If not, at least, I'd like to get this eyesore cleared out so people stop using it as a dumping ground for unwanted everything. Jennifer Smith is well aware of the site and

has a design.

NashvilleNext Guiding Principles





Efficient government factors

**Project need** 

Concept Map: Existing conditions



	Funding estimates Including FY18 estimate where available.									
Department	FY18 request	FY19	FY20	FY21	FY22	FY23	Beyond			
Public Works		\$25,000								
		Build/purchase								

# District 22 | Weiner

### 19-22-09

Title Traffic improvements to support relocation of Hillwood High School

Description Traffic signal at Harpeth Valley Rd and Highway 70, turn lanes into

school and neighborhood, and straighten curve at Hooten Hows Rd

and Highway 70 S.

Need Pending build of the high school on Hwy 70 S and the increased traffic

that is already occuring, there is a safety need in three locations.. This is not a facility, it's traffic management. | Is project in department master plan? Yes - Relocation of Hillwood High School to Bellevue

Details I think I described it pretty succinctly above. Not sure if I should have

submitted three different requests. It's fine to break them into 3 but we need all 3 completed by the time the new school opens.

NashvilleNext Guiding Principles



Efficient government factors

**Project need** 

Road or intersection effectiveness Low

Concept Map: Green network



	Funding estimates Including FY18 estimate where available.							
Department	FY18 request	FY19	FY20	FY21	FY22	FY23	Beyond	
Public Works		\$5,000,000						
		Build/purchase						

# District 22 | Weiner

19-22-10

Title Traffic calming at Old Hickory Blvd and Belle Forest Circle

Traffic light or other calming measure Description

Safety | Is project in department master plan? No Need

Details It's impossible to make a left turn out of Belle Forest Circle onto OHB.

NashvilleNext Guiding Principles









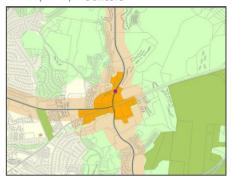
Efficient government factors

**Project need** 

Road or intersection effectiveness

High

Concept Map: Centers



	Funding estimates Including FY18 estimate where available.							
Department	FY18 request	FY19	FY20	FY21	FY22	FY23	Beyond	
Public Works		\$300,000						
		Build/purchase						

# District 22 | Weiner

### 19-22-11

Improve intersection of Old Hickory Blvd and Highway 70 South Title

Description Improve traffic safety and flow.

Traffic safety/traffic flow is an ongoing problem at this intersection. Need

Renovation | Is project in department master plan? Not that I know of

but it should.

Details I wish I knew how to fix this. Wrecks and continuing constituent

complaints to CM's Rosenberg, Henderson, M Johnson and me are

cause for asking for this to be managed.

NashvilleNext Guiding Principles











Efficient government factors

#### **Project need**

Road or intersection effectiveness **Medium** 

Concept Map: Centers



# **Department comments and estimates**

**Public Works** Road or intersection

Department comment Study the operation to determine project needs.

# **Funding estimates**

Including FY18 estimate where available.

Department FY18 request FY19 FY20 FY21 FY22 FY23 Beyond

Public Works \$50,000

Plan/Study

# District 22 | Weiner

### 19-22-12

Title Construct sidewalks on Coley Davis Rd from Highway 70 South

Need Safety | New sidewalks to tie in with existing | Is project in department

master plan? Not that I am aware of

Details We have the boat launch, the soccer fields and a few sidewalks. This is

an area that is heavily residential and it is impossible for people to safely walk to Highway 70 S or the soccer fields or the boat launch.

Walk n Bike sidewalk score 90

NashvilleNext Guiding Principles









Efficient government factors

Planning context, Project need

Sidewalk effectiveness

Low

Concept Map: Centers



# **Department comments and estimates**

Public Works Sidewalk

Department comment Design and construction of sidewalk on one side of the street. Assumed from 70S to Stoneybrook Dr

# **Funding estimates**

Including FY18 estimate where available.

Department FY18 request FY19 FY20 FY21 FY22 FY23 Beyond

Public Works \$9,240,000

# District 23 Johnson, M.

FY18 requests 6

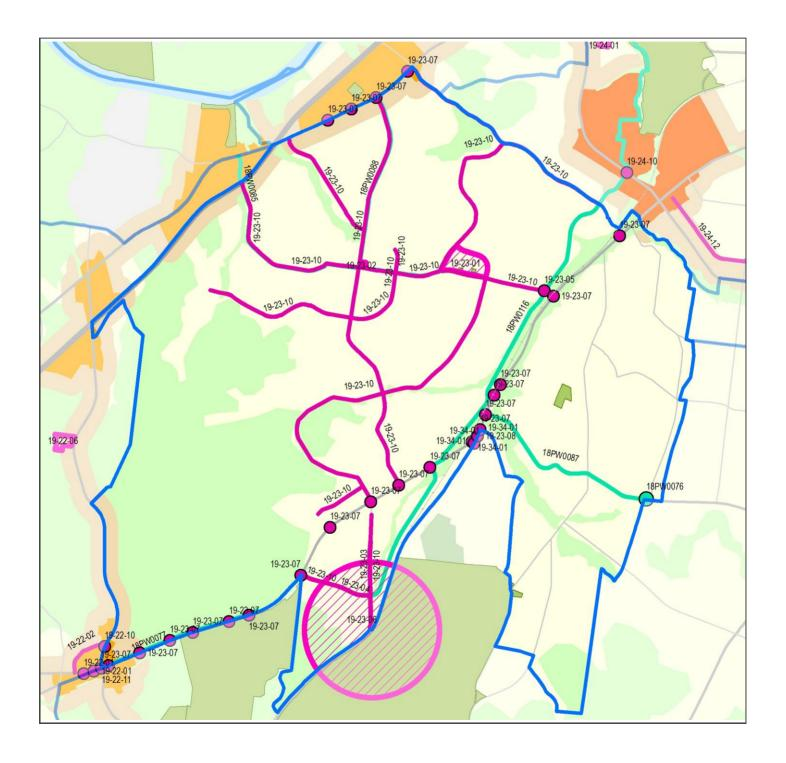
FY19 requests 8

# **Map of Council requests**

O Council district

O Request in FY18 CIB

O FY19 request



# District 23 | Johnson, M.

### 13PW0012

DAVIDSON RD SIDEWALK PROJECT: HARDING PK TO HICKORY VALLEY Title

RD - 4600 LF

Sidewalk Construction, Easement. Includes stormwater infrastructure Efficient government factors Description

to replace existing ditch drainage,

Walk n Bike sidewalk score 55 NashvilleNext Guiding Principles









Planning context, Project need

Sidewalk effectiveness Low

Concept Map: Existing conditions



	Funding estimates Including FY18 estimate where available.							
Department	FY18 request	FY19	FY20	FY21	FY22	FY23	Beyond	
Public Works	\$1,800,000							
	Build							

# District 23 | Johnson, M.

### 18PW0076

Title

Harding PI and Lynwood intersection improvement

NashvilleNext Guiding Principles









Efficient government factors

### **Project need**

Road or intersection effectiveness Low

Concept Map: Existing conditions



	Funding estimates Including FY18 estimate where available.							
Department	FY18 request	FY19	FY20	FY21	FY22	FY23	Beyond	
Public Works	\$2,000,000	\$2,000,000						
		Build/purchase						

# District 23 | Johnson, M.

### 18PW0077

Title

Sidewalks on Highway 70S from Southwest end of Brookmont Tr to the Old Hickory Blvd intersection

43

Walk n Bike sidewalk score

NashvilleNext Guiding Principles









Efficient government factors

### **Condition, Project need**

Sidewalk effectiveness

Low

Concept Map: Centers



# **Department comments and estimates**

Public Works Sidewalk

Department comment Design and construction of sidewalk on one side of the street.

### **Funding estimates**

Including FY18 estimate where available.

Department FY18 request FY19 FY20 FY21 FY22 FY23 Beyond

Public Works \$8,700,000 \$15,000,000

# District 23 | Johnson, M.

### 18PW0085

Title Sidewalks on Davidson Rd and Davidson Dr

Description Sidewalks on Davidson Rd and Davidson Dr from Hickory Valley Rd to

Brook Hollow Rd, then continue onto Davidson Dr from Brook Hollow

Rd to Charlotte Pike.

Walk n Bike sidewalk score 61

NashvilleNext Guiding Principles









Low

Efficient government factors

Condition, Project need

Sidewalk effectiveness

Concept Map: Centers



# **Department comments and estimates**

Public Works Sidewalk

Department comment Design and construction of sidewalk on one side of the street.

# **Funding estimates**

Including FY18 estimate where available.

Department FY18 request FY19 FY20 FY21 FY22 FY23 Beyond

Public Works \$8,200,000 \$10,500,000

# District 23 | Johnson, M.

### 18PW0087

Title Sidewalks in Harding PI, west of Lynwood

Walk n Bike sidewalk score 60

NashvilleNext Guiding Principles









Efficient government factors

**Condition, Project need** 

Sidewalk effectiveness Low

Concept Map: Existing conditions



# **Department comments and estimates**

Public Works Sidewalk

Department comment Design and construction of sidewalk on one side of the street. Lynnwood to Belle Meade Blvd assumed.

# **Funding estimates**

Including FY18 estimate where available.

Department FY18 request FY19 FY20 FY21 FY22 FY23 Beyond

Public Works \$3,900,000 \$3,500,000

# District 23 | Johnson, M.

### 18PW0088

Title Sidewalks on Brook Hollow between Charlotte and Davidson

Walk n Bike sidewalk score 41

NashvilleNext Guiding Principles









Efficient government factors

**Condition, Project need** 

Sidewalk effectiveness Low

Concept Map: Centers



# **Department comments and estimates**

Public Works Sidewalk

Department comment Design and construction of sidewalk on one side of the street.

### **Funding estimates**

Including FY18 estimate where available.

Department FY18 request FY19 FY20 FY21 FY22 FY23 Beyond

Public Works \$8,300,000 \$8,500,000

# District 23 | Johnson, M.

#### 19-23-01

Title Repurpose Hillwood High School building and athletic field for park,

library, and community Center

Description Repurpose if MNPS decide not to operate school at the location | Is

project in department master plan? 17PL0003 New

Charlotte/Hillwood Branch - The location can be identify at Hillwood

High School contingency with MNPS plan

Need Repurposing the school building and athletic field for Park/Library/

Community Center since District 23 is Park& Library Desert

Details Keep existing library and renovate building for community center.

Maintain existing athletic field, tennis courts etc. add play ground,

community guarden

NashvilleNext Guiding Principles









Efficient government factors

Planning context, Project need

Park effectiveness Low

Concept Map: Location TBD



### Similar projects included in FY18 CIB

 ProjectID
 Title
 Amount

 17PL0003
 NEW CHARLOTTE/HILLWOOD BRANCH LIBRARY - CONSTRUCT
 \$17,158,000

Relationship Related

### **Department comments and estimates**

### Library

Department comment This project is already in the library's capital funding (funding in FY21-22). The building that is currently there

would likely not be suitable for modern library services. The Library feels if this property is redeveloped, a newly constructed library would be best.

Parks Park, Community center

Department comment

Currently ineligible – MNPS property. Parkland acquisition in this area consistent with Plan to Play; community center inconsistent with Plan to Play. Estimate below is for site master planning when MNPS vacates site and

future ownership determined. Glad to initiate discussion.

#### **MNPS**

Department comment There has been no discussion with the Board, nor has the Board decided what to do with the land there. We

expect it will be discussed soon.

Funding estimates Including FY18 estimate where available.								
Department	FY18 request	FY19	FY20	FY21	FY22	FY23	Beyond	
Parks						\$75,000		
						Plan/Study		
Library				\$4,000,000	\$13,158,000			
				Land/ROW	Build/purchase			

# District 23 | Johnson, M.

### 19-23-02

Title Renovate Fire Station #7

Description Include adding EMS service.

Need Poor condition and increase public safety

Details Renovate the building and add EMS. Renovation | Is project in

department master plan? Have not had a chance to talk with

department

### NashvilleNext Guiding Principles











Efficient government factors

### Planning context, Project need

### Concept Map: Existing conditions



### **Department comments and estimates**

### **Fire Department**

Department comment Station 7 is in 5 year plan for FY23. This station was built in 1978, houses one engine company, and has a

moderate call volume compared to others in the city. Currently NFD has a medic unit assigned on a part time basis to this station. Renovations are prioritized and scheduled based upon facility condition and available

funding.

Cost range for replacement is \$5 to \$6 million.

	Funding estimates Including FY18 estimate where available.							
Department	FY18 request	FY19	FY20	FY21	FY22	FY23	Beyond	
Fire Department						\$6,000,000		
						Build/purchase		

# District 23 | Johnson, M.

### 19-23-03

Title Construct sidewalk on Vaughns Gap Rd

Description From Percy Dr to Hwy 100

Need Safety

Sidewalk ends at Percy Dr. It need to extend to Hwy 100 to access Details

Warner Park. Expansion | Is project in department master plan? Walk

Bike Plan

Walk n Bike sidewalk score 66 NashvilleNext Guiding Principles











Efficient government factors

Planning context, Project need

Sidewalk effectiveness Low

Concept Map: Existing conditions



# **Department comments and estimates**

**Public Works** Sidewalk

Department comment Design and construction of sidewalk on one side of the street.

# **Funding estimates**

Including FY18 estimate where available.

Department FY18 request FY22 FY19 FY20 FY21 FY23 Beyond

Public Works \$4,000,000

# District 23 | Johnson, M.

### 19-23-04

Title Construct sidewalk on Percy Warner Blvd

Description From Hwy 70 to Vaughns Gap Rd

Need Safety

Details Need sidewalk to connect to bus stop. New facility | Is project in

department master plan? Yes, Walk Bike Plan

Walk n Bike sidewalk score 100

NashvilleNext Guiding Principles









Efficient government factors

Planning context, Project need

Sidewalk effectiveness Low

Concept Map: Existing conditions



# **Department comments and estimates**

Public Works Sidewalk

Department comment Design and construction of sidewalk on one side of the street.

**Planning Commission** 

(Support)

Department comment Included in the Walk n Bike Priority Sidewalk Network.

**Funding estimates** 

Including FY18 estimate where available.

Department FY18 request FY19 FY20 FY21 FY22 FY23 Beyond

Public Works \$3,300,000

# District 23 | Johnson, M.

### 19-23-05

Title Construct roundabout at intersection of Davidson Rd & Post Rd

Description Determine feasibility of improving traffic flow at this intersection.

Improve traffic flow. | Is project in department master plan? No, it was Need

brought up recently by one of my constituent

Install roundabout instead of existing 4way stops for better traffic flow. Details

It may need private land acquisition and may not be feasible but

wanted to explore possibility.

NashvilleNext Guiding Principles









Low

Efficient government factors

#### **Project need**

Road or intersection effectiveness

Concept Map: Existing conditions



# **Department comments and estimates**

**Public Works** Road or intersection

Study the need and feasibility. Department comment

# **Funding estimates**

Including FY18 estimate where available.

Department FY18 request FY19 FY20 FY21 FY22 FY23 Beyond

Public Works \$50,000

Plan/Study

# District 23 | Johnson, M.

### 19-23-06

Title Stormwater mitigation in Vaughns Gap Rd area

Description Prevent flooding around Warner Park, Warner Park Community,

Vaughns Gap Rd area

Public safety to prevent flood caused by stormwater runoff. Stormwater Project need Need

| Is project in department master plan? Not yet. Look forward District

wide stromwater mitigation plan meeting

There is a detention pond for Percy Warner Park by Hwy 100. Details

However, it is not enough to mitigate water runoff to Warner Parks

Community around Vaughns Gap Rd area

Planning note Further discussion is needed to develop an estimate. Likely involves

Metro, TDOT, CSX, and TDEC.

NashvilleNext Guiding Principles



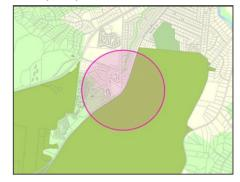






Efficient government factors

Concept Map: Green network



Department comments and estimates							
Water & Sewer	Stormwater						
Department comment	CM Mina Johnson is aware that further discussion with Metro Parks are needed.  Metro Water Services / Stormwater is aware of this request.						
Parks	Park						
Department comment	This is a long-standing issue and complex to resolve.						

# District 23 | Johnson, M.

### 19-23-07

Crosswalks at Hwy 70 South & Charlotte Ave. to serve bus stops Title

Safety. Pedestrian Crosswalks | Is project in department master plan? Need

Not sure

Need crosswalks by existing bus stops to allow safe crossing for Details

pedestrians

Planning note Clarify exact locations of crosswalks. Is this multiple locations or the

intersection of Hwy 70 S and Charlotte?

### NashvilleNext Guiding Principles











Sidewalk effectiveness

High

Concept Map: Program alignment



### **Department comments and estimates**

**Public Works** Sidewalk

Department comment Minor improvements.

### **Funding estimates**

Including FY18 estimate where available.

Department FY18 request FY19 FY20 FY21 FY22 FY23 Beyond

Public Works \$5,000

# District 23 | Johnson, M.

### 19-23-08

Redesign intersection of Hwy 70 & Hwy 100 split Title

Safety, safety, safety. Re-design of intersection | Is project in Need

department master plan? The suggested design is 2009 West

Nashville Community Plan

Hwy 70 & Hwy 100 split is very confusing intersection and a lot of near Road or intersection effectiveness Medium Details

miss accidents.

NashvilleNext Guiding Principles





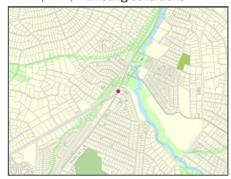




Efficient government factors

#### **Project need**

Concept Map: Existing conditions



# **Department comments and estimates**

**Public Works** Road or intersection

Department comment Study the intersection of 2 state routes.

### **Funding estimates**

Including FY18 estimate where available.

Department FY18 request FY20 FY21 FY23 FY19 Beyond

Public Works \$50,000

Plan/Study

# District 24 Murphy

FY18 requests 6

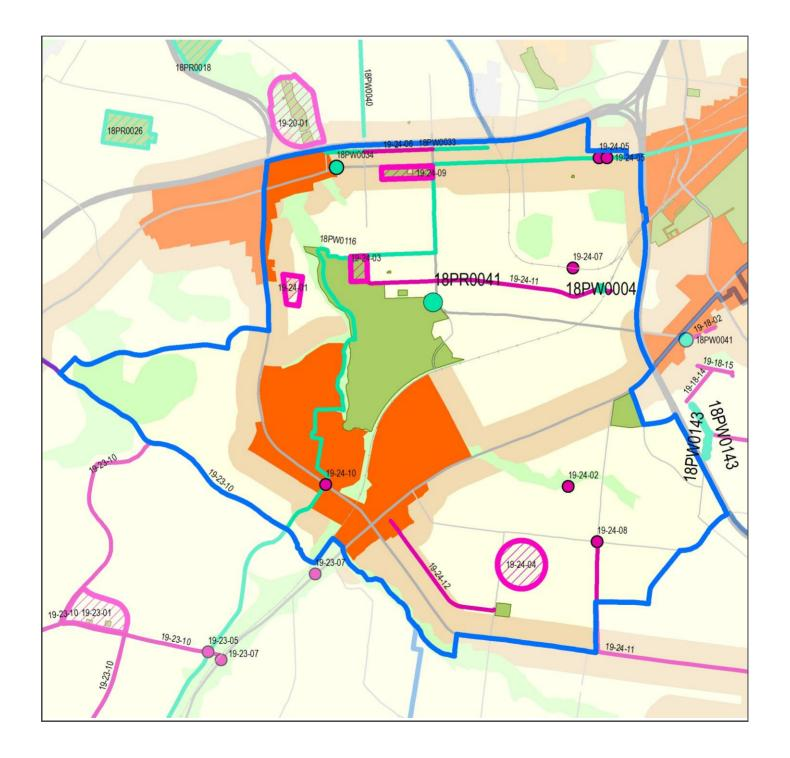
FY19 requests **10** 

## **Map of Council requests**

O Council district

O Request in FY18 CIB

O FY19 request



# Included in FY18 CIB District 24 | Murphy

#### 12PW0036

Title 37TH AVENUE NORTH CONNECTOR

Description 37th Avenue North Connector - Design and Construct Railroad

Underpass for Pedestrian, Bike and Vehicle Movement

## NashvilleNext Guiding Principles









Efficient government factors

Planning context, Project need



	Funding estimates Including FY18 estimate where available.									
Department	FY18 request	FY19	FY20	FY21	FY22	FY23	Beyond			
Public Works		\$250,000	\$550,000							
		Build	Build							

# Included in FY18 CIB District 24 | Murphy

#### 15PW0003

Title SIDEWALKS - BOWLING AVENUE. FROM BRIGHTON TO WOODMONT

Description Sidewalks - Bowling Avenue. From Brighton Ave to Woodmont Blvd.

Engineering, Right-of-Way and Construction.

Walk n Bike sidewalk score 62

NashvilleNext Guiding Principles









Efficient government factors

Planning context, Project need

Sidewalk effectiveness

Low



	Funding estimates Including FY18 estimate where available.									
Department	FY18 request	FY19	FY20	FY21	FY22	FY23	Beyond			
Public Works	\$2,500,000									
	Build									

#### Included in FY18 CIB District 24 | Murphy

#### 16PW0016

Title HARDING TOWN CENTER CONNECTOR

Description Harding Town Center Connector - from Harding Rd North approx. 350 feet to proposed Hospital Road. Engineering, ROW and construction to Efficient government factors

extend Ridgefield Way.

NashvilleNext Guiding Principles









Planning context, Project need

Road or intersection effectiveness **Medium** 



	Funding estimates Including FY18 estimate where available.									
Department	FY18 request	FY19	FY20	FY21	FY22	FY23	Beyond			
Public Works	\$2,000,000									
	Build									

# Included in FY18 CIB District 24 | Murphy

## 18PR0041

Title SHADE SAILS FOR MCCABE COMMUNITY CENTER PLAYGROUND

Description Shade Sails for McCabe Community Center Playground

## NashvilleNext Guiding Principles









Efficient government factors

#### **Project need**



Funding esti Including FY18	<b>mates</b> 3 estimate where a	available.					
Department	FY18 request	FY19	FY20	FY21	FY22	FY23	Beyond
Parks	\$50,000						

# Included in FY18 CIB District 24 | Murphy

## 18PW0004

Title

Pavement at Sylvan Park Ln near to Nebraska Ave

## NashvilleNext Guiding Principles









ssibility Prosperity Neighborhoods Education Environment Nas

Efficient government factors

#### **Condition, Project need**



	Funding estimates Including FY18 estimate where available.									
Department	FY18 request	FY19	FY20	FY21	FY22	FY23	Beyond			
Public Works		\$50,000								
		Build/purchase								

#### District 24 | Murphy Included in FY18 CIB

## 18PW0034

Title

Intersection improvement at 53rd Ave N and Charlotte Ave

## NashvilleNext Guiding Principles











Efficient government factors

#### **Project need**

Road or intersection effectiveness

High



	Funding estimates Including FY18 estimate where available.									
Department	FY18 request	FY19	FY20	FY21	FY22	FY23	Beyond			
Public Works	\$360,000	\$425,000								
		Build/purchase								

## **District 24 | Murphy**

#### 17PL0004

Title New library at Richland Park

Need new library at Richland Park

Details all of the about | Is project in department master plan? Yes

#### NashvilleNext Guiding Principles











Efficient government factors

Condition, Planning context, Project leveraging, Project need, Resource leveraging

Concept Map: Centers



#### **Department comments and estimates**

## Library (Lead)

Department comment

This project is already submitted as a Library capital FY18 project. However it is also dependent upon getting the needed property and funding. Preferably location would be to swap land with Parks and build adjacent to currently location then Parks can reclaim where the old library currently sits.

## Parks (Support)

Department comment Parks willing to continue discussion of a solution that does not result in the loss of parkland.

Funding estimates Including FY18 estimate where available.									
Department	FY18 request	FY19	FY20	FY21	FY22	FY23	Beyond		
Library	\$11,825,000								
	Build/purchase								

# District 24 | Murphy

#### 18PW0033

Title Convert Alabama Avenue to two-way Between 51st Ave and 46th Ave Description

Need traffic flow

Details Expansion | Is project in department master plan?

## NashvilleNext Guiding Principles









Efficient government factors

#### **Project need**



_	Funding estimates Including FY18 estimate where available.									
Department	FY18 request	FY19	FY20	FY21	FY22	FY23	Beyond			
Public Works	\$6,900,000	\$50,000	\$6,850,000							
	Build/purchase	Plan/Study	Build/purchase							

## **District 24 | Murphy**

#### 19-24-01

Title Construct dog park at Big Picture High School

Need constituent request

Details New facility | Is project in department master plan??

#### NashvilleNext Guiding Principles











Efficient government factors

#### **Project need**

#### Concept Map: Centers



#### **Department comments and estimates**

**Parks** Park

Department comment Ineligible - MNPS property. Likely incompatible with school.

#### **MNPS**

Department comment

There is concern about adding a dog park at Nashville Big Picture High School. Should the program of the school change in the future, the grassy area on the campus may be needed for recess and/or physical education. Safety and Security issues come to mind as well.

# District 24 | Murphy

## 19-24-02

Title Add roundabout at intersection Rolland Rd. and Leonard Ave

Need traffic flow

Details roundabout

NashvilleNext Guiding Principles









Efficient government factors

#### Project need

Road or intersection effectiveness **Medium** 



_	Funding estimates Including FY18 estimate where available.									
Department	FY18 request	FY19	FY20	FY21	FY22	FY23	Beyond			
Public Works		\$150,000								
		Build/purchase								

# District 24 | Murphy

#### 19-24-05

Title Intersection improvement at 35th Ave and Charlotte Pike

Need I've been meeting with Mack Rutledge and state TDOT. It's not safe for

pedestrians or cars with the growing commercial district and traffic

increases.

Details Renovation | Is project in department master plan? ?

NashvilleNext Guiding Principles











High

Road or intersection effectiveness



	Funding estimates Including FY18 estimate where available.									
Department	FY18 request	FY19	FY20	FY21	FY22	FY23	Beyond			
Public Works		\$360,000								
Build/purchase										

## District 24 | Murphy

#### 19-24-07

Title Art guard rail at 37th Ave under train track

Need art guard rail for new sidewalk going under 37th ave at the train track

Details art | Is project in department master plan? should be

NashvilleNext Guiding Principles











Efficient government factors

Planning context, Project leveraging, Project need

Sidewalk effectiveness High

Concept Map: Existing conditions



## **Department comments and estimates**

Public Works (Lead) Sidewalk

Department comment Coordinate with ongoing sidewalk design. Cost estimate for guardrail.

Arts Commission (Support)

Department comment

This request will need to be evaluated by through the Public Art process which first includes a staff review, then Public Art Committee and Metro Arts Commission. The FY2018 CIB included Master Planning for Transportation-

oriented Projects and Implementation. This site can be evaluated to be included in that process.

**Funding estimates** 

Including FY18 estimate where available.

Department FY18 request FY19 FY20 FY21 FY22 FY23 Beyond

Public Works \$10,000

Build/purchase

# District 24 | Murphy

## 19-24-08

Title Intersection realignment at Woodlawn Dr. and Bowling Ave.

traffic flow Need

roundabout. New facility | Is project in department master plan?? Details

## NashvilleNext Guiding Principles





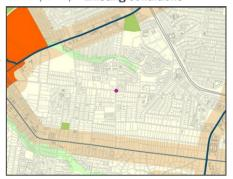




Efficient government factors

#### **Project need**

Road or intersection effectiveness Low



Funding estimates Including FY18 estimate where available.									
Department	FY18 request	FY19	FY20	FY21	FY22	FY23	Beyond		
Public Works		\$50,000	\$300,000						
		Plan/Study	Build/purchase						

# District 24 | Murphy

## 19-24-10

Title Post Rd widening at White Bridge Rd.

Description To add dedicated right turn lane.

Need traffic flow and bridge closure

Details Expansion | Is project in department master plan? ?

NashvilleNext Guiding Principles











Efficient government factors

Project need

Road or intersection effectiveness

Low



_	Funding estimates Including FY18 estimate where available.									
Department	FY18 request	FY19	FY20	FY21	FY22	FY23	Beyond			
Public Works		\$5,000,000								
		Build/purchase								

## District 24 | Murphy

19-24-11

Title Sidewalks on Nebraska Ave, Woodmont Blvd, and Bowling Ave from

Woodlawn to Woodmont

Description Nebraska includes entire length. Woodmont from Harding to Bowling.

Bowling from Woodlawn to Woodmont.

Need constituent request

Details New facility | Is project in department master plan??

Walk n Bike sidewalk score 66

NashvilleNext Guiding Principles











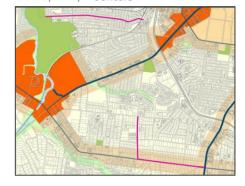
High

Efficient government factors

Planning context, Project need

Sidewalk effectiveness

Concept Map: Centers



**Department comments and estimates** 

Public Works Sidewalk

Department comment Design and construction of sidewalk on one side of the street.

**Planning Commission** 

(Support)

Department comment Sidewalk project underway on Bowling Avenue from Woodlawn Drive to Richmeade Drive. (In Design)

**Funding estimates** 

Including FY18 estimate where available.

Department FY18 request FY19 FY20 FY21 FY22 FY23 Beyond

Public Works \$1,330,000

Build/purchase

## District 24 | Murphy

#### 19-24-12

Title Sidewalks on Kenner Ave and Woodmont Cir

Description Between Estes Rd. and Richland Creek Greenway

Need constituent request

Details New facility | Is project in department master plan??

Walk n Bike sidewalk score 69

NashvilleNext Guiding Principles









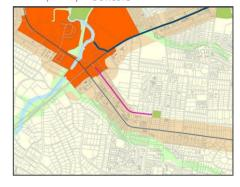


Efficient government factors

Planning context, Project need

Sidewalk effectiveness Medium

Concept Map: Centers



## **Department comments and estimates**

Public Works Sidewalk

Department comment Design and construction of sidewalk on one side of the street.

## Funding estimates

Including FY18 estimate where available.

Department FY18 request FY19 FY20 FY21 FY22 FY23 Beyond

Public Works \$5,550,000

Build/purchase

# District 25 Pulley

FY18 requests 5

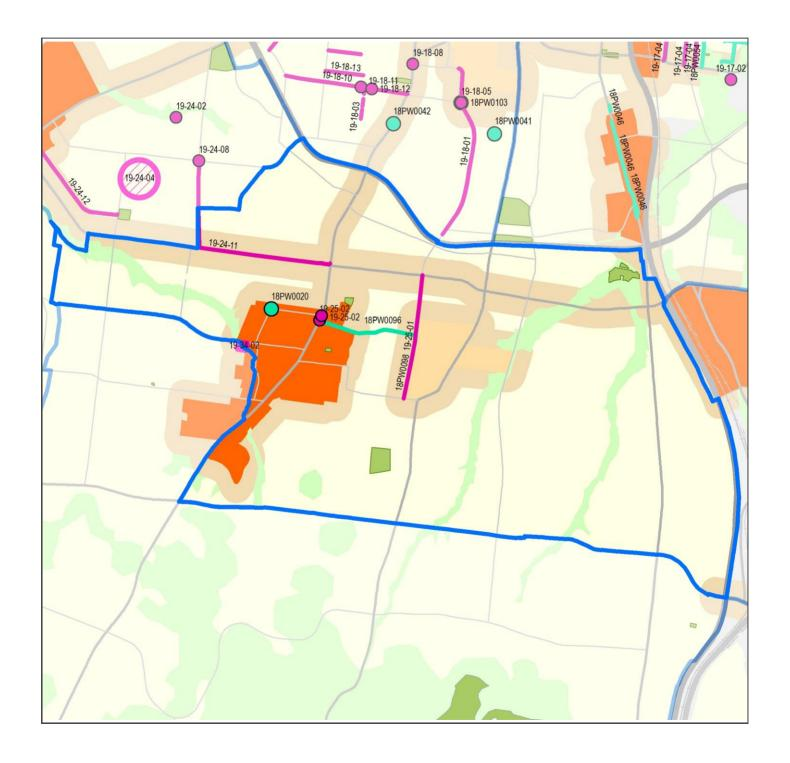
FY19 requests 2

## **Map of Council requests**

O Council district

O Request in FY18 CIB

O FY19 request



#### 14BE0028

Title OVERTON CLUSTER ELEMENTARY - NEW 800 STUDENT ELEMENTARY

Description Overton Cluster Elementary - New 800 Student Elementary

## NashvilleNext Guiding Principles



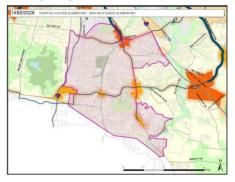


nity Accessibility Prosperity Neighborhoods Educa

Efficient government factors

Planning context, Project need

Concept Map: Location TBD



Funding esti	<b>mates</b> 3 estimate where a	available.					
Department	FY18 request	FY19	FY20	FY21	FY22	FY23	Beyond
MNPS		\$25,890,000					
		Build					

#### 14BE0031

Title OVERTON CLUSTER MIDDLE - NEW 1,000 STUDENT MIDDLE SCHOOL

Description Overton Cluster Middle - New 1,000 Student Middle School

## NashvilleNext Guiding Principles





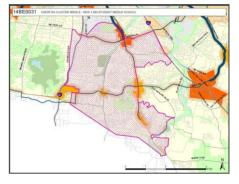




Efficient government factors

Planning context, Project need

Concept Map: Location TBD



Funding esti	<b>mates</b> 3 estimate where	available.					
Department	FY18 request	FY19	FY20	FY21	FY22	FY23	Beyond
MNPS			\$30,450,000				
			Build				

#### 15PW0003

Title SIDEWALKS - BOWLING AVENUE. FROM BRIGHTON TO WOODMONT

 ${\tt Description} \qquad {\tt Sidewalks-Bowling\ Avenue.\ From\ Brighton\ Ave\ to\ Woodmont\ Blvd.}$ 

Engineering, Right-of-Way and Construction.

Walk n Bike sidewalk score 62

NashvilleNext Guiding Principles









Efficient government factors

Planning context, Project need

Sidewalk effectiveness

Low



	Funding estimates Including FY18 estimate where available.								
Department	FY18 request	FY19	FY20	FY21	FY22	FY23	Beyond		
Public Works	\$2,500,000								
	Build								

#### 18PW0020

Title

Construct pedestrian island at Crestmoor Rd and Cleghorn Ave

NashvilleNext Guiding Principles









Efficient government factors

#### **Condition, Project need**

Sidewalk effectiveness

High

Concept Map: Centers



## **Department comments and estimates**

Public Works Sidewalk

Department comment Design and construction of sidewalk on one side of the street.

## **Funding estimates**

Including FY18 estimate where available.

Department FY18 request FY19 FY20 FY21 FY22 FY23 Beyond

Public Works \$1,100,000 \$1,100,000

Build/purchase

#### 18PW0096

Title

Create a complete street on Glen Echo from Belmont to Hillsboro

#### NashvilleNext Guiding Principles









Efficient government factors

#### **Project need**

Concept Map: Centers



#### **Department comments and estimates**

Public Works Sidewalk, Bike facility

**Planning Commission** 

(Support)

Department comment This project is in the WalknBike plan, but is not funded or planned for years 1 or 2. Could possibly be a year 3/4/5

project.

# Funding estimates Including FY18 estimate where available. Department FY18 request FY19 FY20 FY21 FY22 FY23 Beyond Public Works \$5,100,000 \$25,000 Plan/Study

# District 25 | Pulley

#### 16PW0015

Realign intersection of Crestmoor, Gllen Echo, and Hillsboro Pike Title

Safety and traffic flow. Intersection realignment | Is project in Need

department master plan? Yes

Realign intersection. Design and Engineering have been allocated. Details

This is a \$6 mil request for construction

NashvilleNext Guiding Principles











Efficient government factors

#### **Project need**

Road or intersection effectiveness

Low

Concept Map: Centers



## **Department comments and estimates**

**Public Works** Road or intersection

This project was partially funded last year with \$6m, needs another \$6 to \$8 million.

## **Funding estimates**

Including FY18 estimate where available.

Department FY18 request FY19 FY20 FY21 FY22 FY23 Beyond

Public Works \$6,000,000 \$8,000,000

> Build/purchase Build/purchase

## District 25 | Pulley

#### 18PW0098

Title Create a complete street on Belmont Blvd from Shackleford to

Woodmont

Need Complete Street project including widening, sidewalks, bike lanes, and Efficient government factors

restriping. Expansion | Is project in department master plan? Yes

Details This project has been discussed in three Phases. I am requesting

money for the first Phase. I am requesting \$1.8 mil. Lipscomb is also

contributing right of way acquisition and engineering costs

Walk n Bike sidewalk score 54 NashvilleNext Guiding Principles











Planning context, Project need



	Funding estimates Including FY18 estimate where available.									
Department	FY18 request	FY19	FY20	FY21	FY22	FY23	Beyond			
Public Works	\$6,000,000	\$7,000,000								
	Build/purchase	Build/purchase								

# District 26 Elrod

FY18 requests 17

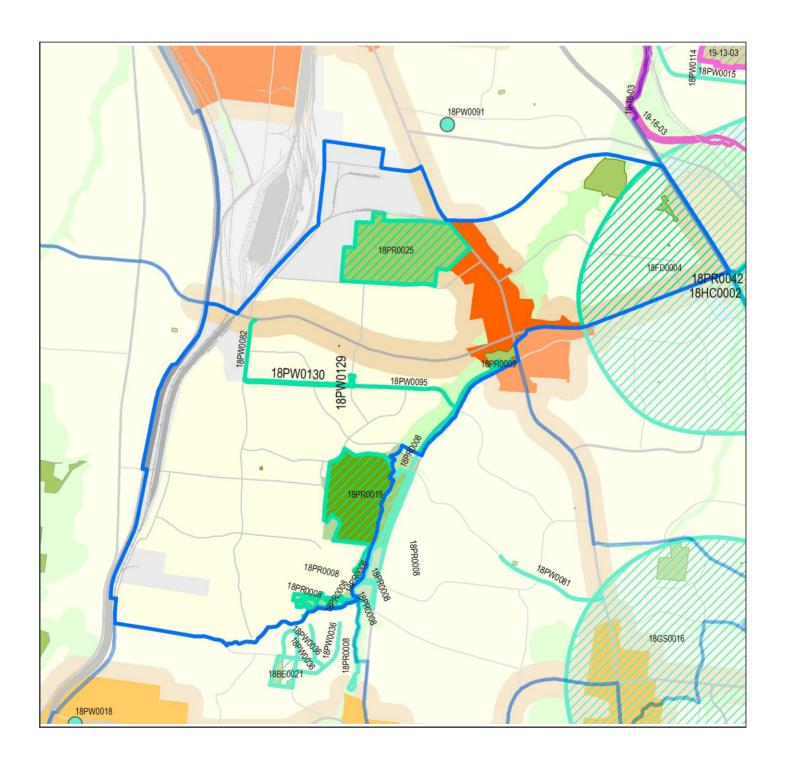
FY19 requests **1** 

## **Map of Council requests**

O Council district

O Request in FY18 CIB

O FY19 request



#### 00PW016

Title BLACKMAN ROAD AT EDMONDSON PIKE INTERSECTION

Description Project improves intersection Blackman Road and Edmondson Pike by adding turn lanes, and improves Blackman Road Bridge over Seven

Mile Creek and approach roadway.

NashvilleNext Guiding Principles









Efficient government factors

Planning context, Project need

Road or intersection effectiveness

Low



	Funding estimates Including FY18 estimate where available.									
Department	FY18 request	FY19	FY20	FY21	FY22	FY23	Beyond			
Public Works	\$750,000	\$1,000,000	\$3,000,000	\$3,000,000						
	Build	Build	Build	Build						

#### 04BE0027

Title PARAGON MILLS ELEMENTARY - RENOVATION

Description Paragon Mills Elementary - Renovate Facility

## NashvilleNext Guiding Principles



Efficient government factors

Condition, Planning context, Project need



Funding esti	i <b>mates</b> 3 estimate where	available.					
Department	FY18 request	FY19	FY20	FY21	FY22	FY23	Beyond
MNPS					\$16,680,000	0	
					Build		

08PW0025

Title SIDEWALKS - ELYSIAN FIELDS ROAD AND TROUSDALE DRIVE

Description Construct Sidewalks on Elysian Fields Road and Trousdale Drive

Walk n Bike sidewalk score 59

NashvilleNext Guiding Principles









Efficient government factors

Planning context, Project need



Funding estinated including FY18	mates 3 estimate where a	available.					
Department	FY18 request	FY19	FY20	FY21	FY22	FY23	Beyond
Public Works	\$4,000,000						
	Build						

#### 08PW0027

Title SIDEWALKS AND ROAD CONSTRUCTION ON HARDING PLACE BETWEEN

I-65 SOUTH AND I-24

Sidewalks and road construction on Harding Place between I-65 South Efficient government factors Description

and I-24 includes Engineering, ROW, and Construction

Walk n Bike sidewalk score 76 NashvilleNext Guiding Principles











Planning context, Project need, Resource **leveraging** 



	Funding estimates Including FY18 estimate where available.								
Department	FY18 request	FY19	FY20	FY21	FY22	FY23	Beyond		
Public Works	\$6,800,000								
	Build								

## 13BE0006

Title CROFT MIDDLE RENOVATION

Description Croft Middle - Renovation

## NashvilleNext Guiding Principles



Efficient government factors

#### Condition, Planning context, Project need

Concept Map: Green network



Funding esti	i <b>mates</b> 3 estimate where	available.					
Department	FY18 request	FY19	FY20	FY21	FY22	FY23	Beyond
MNPS							\$29,150,000
							Build

#### 14BE0028

Title OVERTON CLUSTER ELEMENTARY - NEW 800 STUDENT ELEMENTARY

Description Overton Cluster Elementary - New 800 Student Elementary

NashvilleNext Guiding Principles





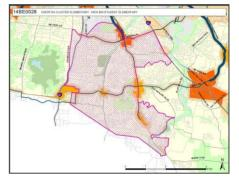




Efficient government factors

Planning context, Project need

Concept Map: Location TBD



Funding esti Including FY18	<b>mates</b> 3 estimate where	available.					
Department	FY18 request	FY19	FY20	FY21	FY22	FY23	Beyond
MNPS		\$25,890,000					
		Build					

District 26 | Elrod Included in FY18 CIB

#### 14BE0031

Title OVERTON CLUSTER MIDDLE - NEW 1,000 STUDENT MIDDLE SCHOOL

Overton Cluster Middle - New 1,000 Student Middle School Description

## NashvilleNext Guiding Principles

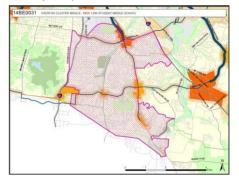




Efficient government factors

Planning context, Project need

Concept Map: Location TBD



Funding esti	<b>mates</b> 3 estimate where a	available.					
Department	FY18 request	FY19	FY20	FY21	FY22	FY23	Beyond
MNPS			\$30,450,000	1			
			Build				

#### 15PW0016

Title PATHWAY CONSTRUCTION - FROM NASHVILLE ZOO TO CROFT MIDDLE

**SCHOOL** 

Description Pathway Construction - From Nashville Zoo to Croft Middle School

NashvilleNext Guiding Principles









Efficient government factors

Planning context, Project need

Concept Map: Green network



	Funding estimates Including FY18 estimate where available.								
Department	FY18 request	FY19	FY20	FY21	FY22	FY23	Beyond		
Public Works	\$150,000								
	Build								

## 17AR0009

Title Master Planning for Transportation-oriented Projects and

Implementation

Description Arts Integration Master Planning - Pilot transportation projects.

Includes Nolensville Pike Corridor

lashvilleNext Guiding	Princi	ples
-----------------------	--------	------



Efficient government factors

Planning context, Project leveraging

Concept Map: Program alignment

Funding estimates Including FY18 estimate where available.								
Department	FY18 request	FY19	FY20	FY21	FY22	FY23	Beyond	
Arts Commission	\$70,000	\$105,000	\$105,000					
	Build	Build	Build					

#### 18CL0001

Title COUNTY CLERK SOUTH BRANCH RENOVATION AND EXPANSION AT

SOUTH POLICE PRECINCT

Description Renovate/Expand to allow for full-service motor vehicle operations at

South Police Precinct.

NashvilleNext Guiding Principles



Efficient government factors

Condition, Planning context, Project leveraging, Project need



Funding estimates Including FY18 estimate where available.								
Department	FY18 request	FY19	FY20	FY21	FY22	FY23	Beyond	
County Clerk	\$10,000							
	Build							

Included in FY18 CIB District 26 | Elrod

#### 18PD0006

Title ELLINGTON STABLES - ROOF REPAIR AND/OR REPLACEMENT

 ${\tt Description} \qquad {\tt Repair} \ {\tt and} \ {\tt Replacement} \ {\tt of} \ {\tt Roofing} \ {\tt on} \ {\tt the} \ {\tt Mounted} \ {\tt Patrol} \ {\tt Stables} \ {\tt at}$ 

Ellington.

NashvilleNext Guiding Principles









Efficient government factors

Condition, Planning context, Project need

Concept Map: Existing conditions



	Funding estimates Including FY18 estimate where available.										
Department	FY18 request	FY19	FY20	FY21	FY22	FY23	Beyond				
Police	\$345,000										
	Build										

#### Included in FY18 CIB District 26 | Elrod

#### 18PR0008

Title

Seven Mile Greenway extension to north and south

#### NashvilleNext Guiding Principles





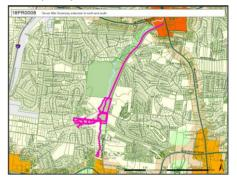




Efficient government factors

#### Planning context, Project need

Concept Map: Green network



#### **Department comments and estimates**

#### **Parks**

Department comment

Greenway priority project includes Metro owned property from Elington Ag south to Huntington Pkwy. Includes underpass at Oakley Dr., bridge over Sevenmile Creek and loop under/parallel to TVA lines. A detailed route analysis that identifies opportunities and constraints including necessary property acquisitions and costs is required for expansion from Elington north, and further expansion south to the Edmondson Pike Branch Library. Estimate below is for design.

	Funding estimates Including FY18 estimate where available.										
Department	FY18 request	FY19	FY20	FY21	FY22	FY23	Beyond				
Parks	\$1,500,000	\$150,000	\$1,500,000								
		Plan/Study	Build/purchase								

# Included in FY18 CIB District 26 | Elrod

#### 18PR0025

Title

Adding parking/garage space to Nashville Zoo parking lot

#### NashvilleNext Guiding Principles









Efficient government factors

### Project leveraging, Project need

Concept Map: Green network



### **Department comments and estimates**

#### **Parks**

Department comment Cost estimate provided by Nashville Zoo.

Funding esting Including FY18	<b>mates</b> s estimate where a	available.					
Department	FY18 request	FY19	FY20	FY21	FY22	FY23	Beyond
Parks		\$20,000,000	)				
		Build/purchas	se				

## Included in FY18 CIB District 26 | Elrod

#### 18PW0082

Title Sidewalks on Trousdale Dr. from Harding PL to Blackman Rd to

improve access to commercial area

Walk n Bike sidewalk score 46

NashvilleNext Guiding Principles









Efficient government factors

**Condition, Project need** 

Sidewalk effectiveness

Low

Concept Map: Centers



### **Department comments and estimates**

Public Works Sidewalk

Department comment Design and construction of sidewalk on one side of the street.

## **Funding estimates**

Including FY18 estimate where available.

Department FY18 request FY19 FY20 FY21 FY22 FY23 Beyond

Public Works \$2,700,000 \$3,000,000

#### Included in FY18 CIB District 26 | Elrod

#### 18PW0095

Sidewalks on Blackman Rd from Danby to Edmondson Pike Title

> 76 Walk n Bike sidewalk score

NashvilleNext Guiding Principles











Efficient government factors

**Condition, Project need** 

Sidewalk effectiveness Medium

Concept Map: Existing conditions



### **Department comments and estimates**

**Public Works** Sidewalk

Department comment Design and construction of sidewalk on one side of the street.

## **Funding estimates**

Including FY18 estimate where available.

Department FY18 request FY20 FY21 FY22 FY23 Beyond FY19

Public Works \$4,000,000

## Included in FY18 CIB District 26 | Elrod

#### 18PW0129

Title Sidewalk on Danby from Blackman to Wauford

Walk n Bike sidewalk score 75

NashvilleNext Guiding Principles











Efficient government factors

**Condition, Project need** 

Sidewalk effectiveness High

Concept Map: Existing conditions



### **Department comments and estimates**

Public Works Sidewalk

Department comment Design and construction of sidewalk on one side of the street.

## **Funding estimates**

Including FY18 estimate where available.

Department FY18 request FY19 FY20 FY21 FY22 FY23 Beyond

Public Works \$350,000

## Included in FY18 CIB District 26 | Elrod

#### 18PW0130

Title Sidewalks on Blackman from Trousdale to Danby

Walk n Bike sidewalk score 68

NashvilleNext Guiding Principles









Efficient government factors

**Condition, Project need** 

Sidewalk effectiveness Low

Concept Map: Existing conditions



### **Department comments and estimates**

Public Works Sidewalk

Department comment Design and construction of sidewalk on one side of the street.

#### **Funding estimates**

Including FY18 estimate where available.

Department FY18 request FY19 FY20 FY21 FY22 FY23 Beyond

Public Works \$4,630,000

### District 26 | Elrod

#### 19-26-01

Title Downtown flood protection system

Description Plan, Design, Construction of Flood Containment Wall - Pumping

Station & Associated Appurtenances to Control / Mitigate Flooding in

Downtown Area Around Broadway / Historic District

Need Prevent flooding in downtown as part of a countywide flood protection

plan

Details New facility | Is project in department master plan? Yes, it is the

Downtown Flood Protection System

NashvilleNext Guiding Principles









Efficient government factors

**Project leveraging, Project need** 

Concept Map: Centers



#### **Department comments and estimates**

#### Water & Sewer

Department comment Metro Water Services conducted a briefing for the Council that was hosted by the Public Works and Finance

subcommittees. At the request of some Council members, Metro Water Services will be conducting two additional technical sessions for the Council. This initiative is in Metro Water Services' CIB. Proposed funding will be generated from revenues bonds at \$25M per year, years 2019 through 2026 for a total of \$125M.

In year: 2019-2026

#### **Funding estimates**

Including FY18 estimate where available.

Department FY18 request FY19 FY20 FY21 FY22 FY23 Beyond

Water & Sewer \$125,000,000

# District 27 Blalock

FY18 requests **7** 

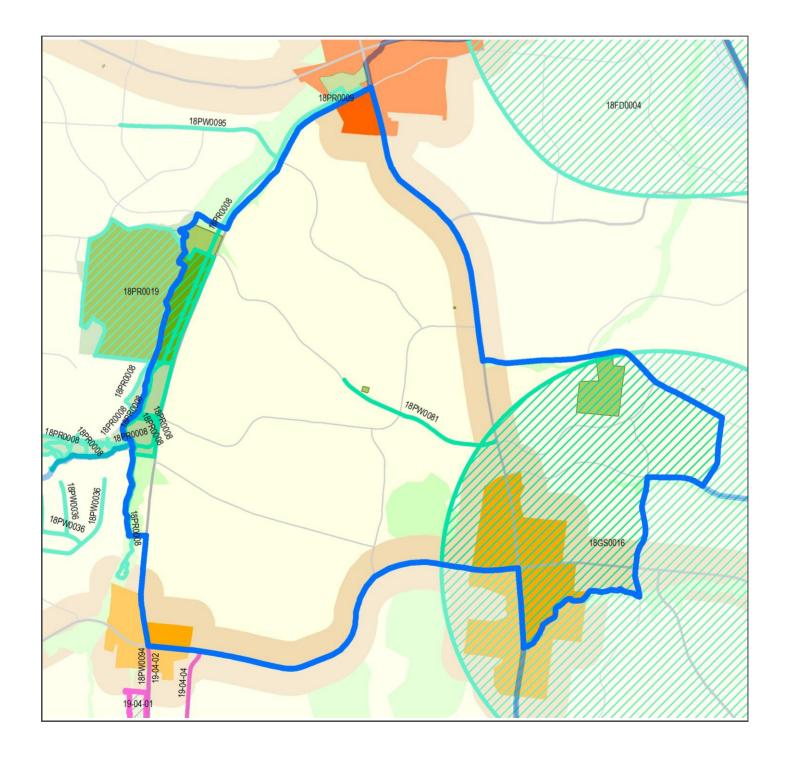
FY19 requests

**Map of Council requests** 

O Council district

O Request in FY18 CIB

O FY19 request



#### District 27 | Blalock Included in FY18 CIB

#### 10PW0004

Title CEDARMONT DRIVE BRIDGE REPLACEMENT

Description Bridge Replacement and Stormdrainage Improvements

#### NashvilleNext Guiding Principles







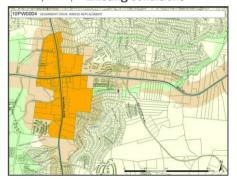


Efficient government factors

#### **Project need**

Road or intersection effectiveness Low

Concept Map: Existing conditions



_	Funding estimates Including FY18 estimate where available.										
Department	FY18 request	FY19	FY20	FY21	FY22	FY23	Beyond				
Public Works	\$1,600,000										
	Build										

# Included in FY18 CIB District 27 | Blalock

#### 14BE0028

Title OVERTON CLUSTER ELEMENTARY - NEW 800 STUDENT ELEMENTARY

Description Overton Cluster Elementary - New 800 Student Elementary

#### NashvilleNext Guiding Principles






Efficient government factors

Planning context, Project need

Concept Map: Location TBD



	Funding estimates Including FY18 estimate where available.										
Department	FY18 request	FY19	FY20	FY21	FY22	FY23	Beyond				
MNPS		\$25,890,000									
		Build									

# Included in FY18 CIB District 27 | Blalock

#### 14BE0031

Title OVERTON CLUSTER MIDDLE - NEW 1,000 STUDENT MIDDLE SCHOOL

Description Overton Cluster Middle - New 1,000 Student Middle School

#### NashvilleNext Guiding Principles






Efficient government factors

Planning context, Project need

Concept Map: Location TBD



Funding esti	<b>mates</b> 3 estimate where a	available.					
Department	FY18 request	FY19	FY20	FY21	FY22	FY23	Beyond
MNPS			\$30,450,000	1			
			Build				

#### District 27 | Blalock Included in FY18 CIB

#### 18CL0001

Title COUNTY CLERK SOUTH BRANCH RENOVATION AND EXPANSION AT

SOUTH POLICE PRECINCT

Description Renovate/Expand to allow for full-service motor vehicle operations at

South Police Precinct.

NashvilleNext Guiding Principles









Efficient government factors

**Condition, Planning context, Project** leveraging, Project need

Concept Map: Existing conditions



Funding esting Including FY18	<b>mates</b> Bestimate where a	available.					
Department	FY18 request	FY19	FY20	FY21	FY22	FY23	Beyond
County Clerk	\$10,000						
	Build						

# Included in FY18 CIB District 27 | Blalock

#### 18PD0006

Title ELLINGTON STABLES - ROOF REPAIR AND/OR REPLACEMENT

Description Repair and Replacement of Roofing on the Mounted Patrol Stables at

Ellington.

NashvilleNext Guiding Principles







portunity Accessibility Prosperity Nei

Efficient government factors

Condition, Planning context, Project need

Concept Map: Existing conditions



	Funding estimates Including FY18 estimate where available.										
Department	FY18 request	FY19	FY20	FY21	FY22	FY23	Beyond				
Police	\$345,000										
	Build										

# Included in FY18 CIB District 27 | Blalock

#### 18PR0009

Title

Soccer field on the north side of Edmondson Pike

#### NashvilleNext Guiding Principles



Efficient government factors

#### **Project need**

Concept Map: Green network



#### **Department comments and estimates**

#### **Parks**

Department comment Land acquisition needed in order to access site. Estimate below is appraised value of required lot (or easement).

Funding esting Including FY18	<b>mates</b> Bestimate where a	available.					
Department	FY18 request	FY19	FY20	FY21	FY22	FY23	Beyond
Parks		\$183,000 Land/ROW					

#### Included in FY18 CIB District 27 | Blalock

#### 18PW0081

Sidewalks on Brewer Drive from Nolensville to McMurray Middle Title

> Walk n Bike sidewalk score 56

NashvilleNext Guiding Principles











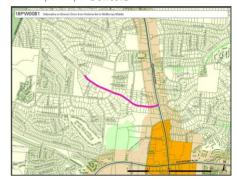
Efficient government factors

**Project need** 

Sidewalk effectiveness

Medium

Concept Map: Centers



### **Department comments and estimates**

**Public Works** Sidewalk

Department comment Design and construction of sidewalk on one side of the street.

**Planning Commission** 

(Support)

Department comment Sidewalk project underway on Brewer Drive from Greenleaf Drive to Nolensville Pike. (In Design)

**Funding estimates** 

Including FY18 estimate where available.

Department FY18 request FY20 FY21 FY22 FY23 Beyond

Public Works \$3,100,000 \$2,750,000

# District 28 Vercher

FY18 requests **11** 

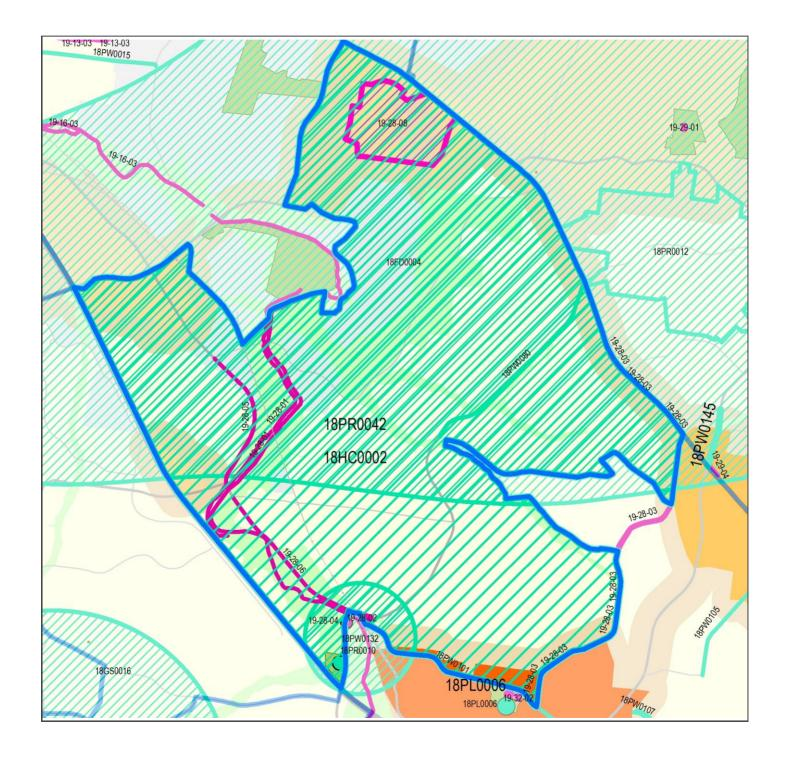
FY19 requests **7** 

### **Map of Council requests**

O Council district

Request in FY18 CIB

O FY19 request



#### 14BE0028

Title OVERTON CLUSTER ELEMENTARY - NEW 800 STUDENT ELEMENTARY

Description Overton Cluster Elementary - New 800 Student Elementary

NashvilleNext Guiding Principles





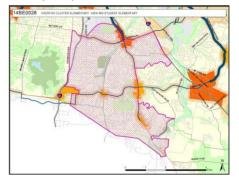




Efficient government factors

Planning context, Project need

Concept Map: Location TBD



	Funding estimates Including FY18 estimate where available.									
Department	FY18 request	FY19	FY20	FY21	FY22	FY23	Beyond			
MNPS		\$25,890,000								
		Build								

#### District 28 | Vercher Included in FY18 CIB

#### 14BE0031

Title OVERTON CLUSTER MIDDLE - NEW 1,000 STUDENT MIDDLE SCHOOL

Overton Cluster Middle - New 1,000 Student Middle School Description

NashvilleNext Guiding Principles





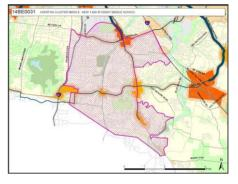




Efficient government factors

Planning context, Project need

Concept Map: Location TBD



Funding esti	<b>mates</b> 3 estimate where	available.					
Department	FY18 request	FY19	FY20	FY21	FY22	FY23	Beyond
MNPS			\$30,450,000				
			Build				

#### 17PW0020

Title SIGNALIZATION - AT MURFREESBORO PIKE AND TOWN PARK PLACE

Description SIGNALIZATION - AT MURFREESBORO PIKE AND TOWN PARK PLACE

NashvilleNext Guiding Principles



Efficient government factors

Planning context, Project need

Road or intersection effectiveness High

Concept Map: Centers



	Funding estimates Including FY18 estimate where available.									
Department	FY18 request	FY19	FY20	FY21	FY22	FY23	Beyond			
Public Works	\$250,000									
	Build									

#### 17PW0021

Title SIDEWALKS - J E MOSS ELEMENTARY

Description SIDEWALKS - J E MOSS ELEMENTARY

NashvilleNext Guiding Principles









Efficient government factors

Planning context, Project need

Sidewalk effectiveness High

Concept Map: Existing conditions



	Funding estimates Including FY18 estimate where available.										
Department	FY18 request	FY19	FY20	FY21	FY22	FY23	Beyond				
Public Works	\$150,000										
	Build										

#### 17PW0022

Title STREETSCAPE - AT ANTIOCH PIKE AND HAYWOOD LANE

Description STREETSCAPE - AT ANTIOCH PIKE AND HAYWOOD LANE

#### NashvilleNext Guiding Principles



Efficient government factors

Planning context, Project need

Concept Map: Centers



_	Funding estimates Including FY18 estimate where available.										
Department	FY18 request	FY19	FY20	FY21	FY22	FY23	Beyond				
Public Works	\$250,000										
	Build										

#### 18CL0001

Title COUNTY CLERK SOUTH BRANCH RENOVATION AND EXPANSION AT

SOUTH POLICE PRECINCT

Description Renovate/Expand to allow for full-service motor vehicle operations at

South Police Precinct.

NashvilleNext Guiding Principles



Efficient government factors

Condition, Planning context, Project leveraging, Project need

Concept Map: Existing conditions



	Funding estimates Including FY18 estimate where available.										
Department	FY18 request	FY19	FY20	FY21	FY22	FY23	Beyond				
County Clerk	\$10,000										
	Build										

#### District 28 | Vercher Included in FY18 CIB

#### 18HC0002

Title HISTORICAL AND NEIGHBORHOOD MARKERS IN DIST. 28

Historical and Neighborhood Markers in District 28 Description

#### NashvilleNext Guiding Principles



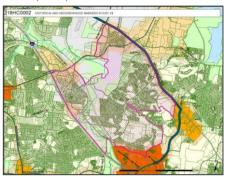








Concept Map: Location TBD



	Funding estimates Including FY18 estimate where available.										
Department	FY18 request	FY19	FY20	FY21	FY22	FY23	Beyond				
Historical	\$25,000										
Commission											

#### 18PR0010

Title Antioch Community Center Renovation

Description Renovation of Antioch Community Center

#### NashvilleNext Guiding Principles









Efficient government factors

#### **Project need**

Concept Map: Green network



#### **Department comments and estimates**

Parks Community center

Department comment Funded in FY18.

#### **Funding estimates**

Including FY18 estimate where available.

Department FY18 request FY19 FY20 FY21 FY22 FY23 Beyond

Parks \$700,000

#### 18PR0042

Title ACQUISITION OF TWO PROPERTIES IN DIST. 28 FOR DOG PARKS

Description Acquisition of Two Properties in District 28 for Dog Parks

#### NashvilleNext Guiding Principles



Efficient government factors

#### **Project need**

Concept Map: Location TBD



	Funding estimates Including FY18 estimate where available.										
Department	FY18 request	FY19	FY20	FY21	FY22	FY23	Beyond				
Parks	\$1,000,000										

#### District 28 | Vercher Included in FY18 CIB

#### 18PR0043

Title ACQUISITION OF TWO PROPERTIES IN DIST. 28 FOR POCKET PARKS

Acquisition of Two Properties in District 28 for Pocket Parks Description

NashvilleNext Guiding Principles









Efficient government factors

**Project need** 

Concept Map: Location TBD



	Funding estimates Including FY18 estimate where available.										
Department	FY18 request	FY19	FY20	FY21	FY22	FY23	Beyond				
Parks	\$1,000,000										

## 18PW0080

NashvilleNext Guiding Principles

Title Sidewalk on Una Antioch Pike from Murfreesboro Rd to Pebble Creek Dr

40

ortunity Accessibility Prosperity Neighborhoods





Walk n Bike sidewalk score

Efficient government factors

**Condition, Project need** 

Sidewalk effectiveness **Medium** 

Concept Map: Centers



### **Department comments and estimates**

Public Works Sidewalk

Department comment Design and construction of sidewalk on one side of the street.

## **Funding estimates**

Including FY18 estimate where available.

Department FY18 request FY19 FY20 FY21 FY22 FY23 Beyond

Public Works \$10,000,000 \$7,100,000

### District 28 | Vercher

#### 19-28-01

Title Future development expansion of Mill Creek Greenway to proposed

park space on Antioch Pike

Need Future development expansion of Mill Creek Greenway to proposed

park space on Antioch Pike. Expansion | Is project in department

master plan? Yes

Details Parks and Greenway request, land acquisition costs, design, materials, Concept Map: Green network

NashvilleNext Guiding Principles











Efficient government factors

**Planning context** 

Greenway effectiveness

Medium



### **Department comments and estimates**

**Parks** Greenway

Estimate below is for park/greenway improvements based on 2017 study.

#### **Funding estimates**

Including FY18 estimate where available.

Department FY18 request FY19 FY20 FY21 FY22 FY23 Beyond

\$2,200,000 Parks

### District 28 | Vercher

19-28-02

Title Signalization on Una Antioch Pike
Description At Una Antioch Pike and Mt. View

Need Signalization on Una Antioch Pike; with the growth in city, Una Antioch

Pike is absorbing traffic from Murfreesboro Road

Details Study/Implementation | Is project in department master plan? No

Planning note Project 18PW0132 is a request for a study of the intersections of

Hickory Hollow Parkway, Blue Hole Road, Antioch Pike, Una Antioch

Pike, and Mt View Rd.

NashvilleNext Guiding Principles











Efficient government factors

Project need

Road or intersection effectiveness **Medium** 

Concept Map: Centers



_	Funding estimates Including FY18 estimate where available.										
Department	FY18 request	FY19	FY20	FY21	FY22	FY23	Beyond				
Public Works		\$350,000									
		Build/purchase									

### District 28 | Vercher

#### 19-28-03

Title Sidewalk gaps Rural Hill Road and Murfreesboro Road

Details Expansion | Is project in department master plan? No

Planning note Contacted CM for particular sidewalk segments.

Walk n Bike sidewalk score 50

NashvilleNext Guiding Principles











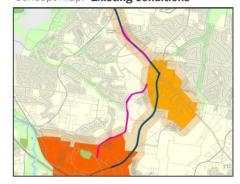
High

Efficient government factors

**Project need** 

Sidewalk effectiveness

Concept Map: Existing conditions



### **Department comments and estimates**

Public Works Sidewalk

Department comment Sidewalks to address 4800' of gaps along both roads near their intersection.

**Funding estimates** 

Including FY18 estimate where available.

Department FY18 request FY19 FY20 FY21 FY22 FY23 Beyond

Public Works \$4,100,000

# District 28 | Vercher

#### 19-28-04

Title B-Cycle station on Mill Creek Greenway at Blue Hole Road

No B-cycle stations in district to encourage use of cycling and Need

alternative transportation. Expansion | Is project in department master Efficient government factors

plan? No

Station on Mill Creek Greenway at Blue Hole Road Details

NashvilleNext Guiding Principles





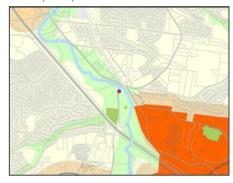




**Project need** 

Bike facility effectiveness High

Concept Map:



### **Department comments and estimates**

**Public Works** Bike facility

Department comment Install Bcycle station.

**Planning Commission** (Support)

Department comment We anticipate exploring BCycle expansion in year 3 of implementing Walk n Bike. Would need to consult with the

Downtown Partnership (who currently oversees the BCycle program) or other partner.

#### **Funding estimates** Including FY18 estimate where available. Department FY18 request FY19 FY20 FY21 FY22 FY23 Beyond Public Works \$65,000 Build/purchase

### District 28 | Vercher

#### 19-28-05

Title Greenway expansion and Streetscape at Antioch Pike

Description Beginning at Antioch Pike and Franklin Limestone Road and ending at

Haywood lane

Need No Visual Public Art in District on any of corridors or business gateways

Coordination with Public Works, Parks & Greenways Details

NashvilleNext Guiding Principles





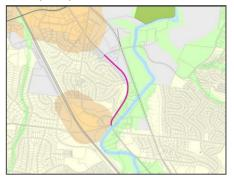




Efficient government factors

Planning context, Project need

Concept Map: Location TBD



#### **Department comments and estimates**

#### **Arts Commission**

Department comment

This request will need to be evaluated through the Public Art process which first includes a staff review, then Public Art Committee and Metro Arts Commission.

A Greenways Public Art Master Plan is in our 2 year work plan/master plan for FY19: Strategy 4.2.1: Work with the Metro Parks & Greenways to develop a public art plan for Greenways that outlines overarching principles and approaches for incorporating public art into the overall greenway design.

The FY2018 CIB included Master Planning for Transportation-oriented Projects and Implementation. This site can be evaluated to be included in that process. We will also need to determine if other departments are taking on improvements to this intersection. If so, it will be much easier and cost effective for public art integration.

	Funding estimates Including FY18 estimate where available.										
Department	FY18 request	FY19	FY20	FY21	FY22	FY23	Beyond				
Arts Commission	Arts Commission		\$50,000								
		Plan/Study	Build/purchase								

## District 28 | Vercher

#### 19-28-06

Title Antioch Pike road expansion

Description From Reeves Road to Blue Hole Road

Need Widening Antioch Pike

Details Street Widening | Is project in department master plan? Yes

intersection is one of most dangerous in city

NashvilleNext Guiding Principles











Efficient government factors

**Project need** 

Road or intersection effectiveness

Low

Concept Map: Centers



_	Funding estimates Including FY18 estimate where available.										
Department	FY18 request	FY19	FY20	FY21	FY22	FY23	Beyond				
Public Works		\$10,000,000									
		Build/purchase									

## District 28 | Vercher

#### 19-28-08

Title Park and walking trails for Towne Park Estates

Details Land acquisition from Airport Authority. Park and walking trails | Is

project in department master plan? No

NashvilleNext Guiding Principles









Efficient government factors

#### **Project need**

Concept Map: Centers



#### **Department comments and estimates**

Parks Park

Department comment Land transfer assessment with Airport Authority needed. Glad to explore.

# District 29 Johnson, K.

FY18 requests **10** 

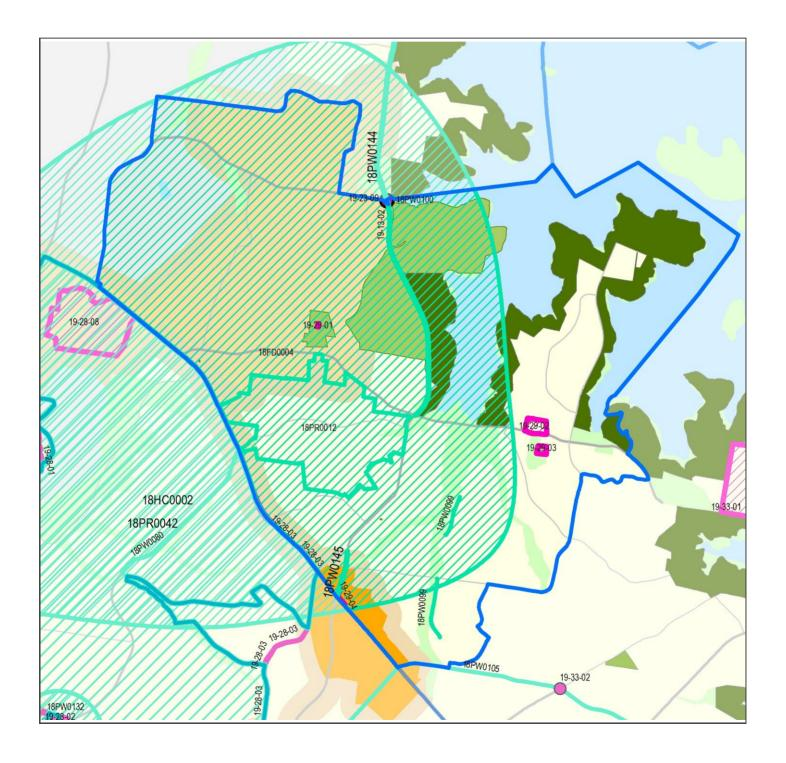
FY19 requests 5

### **Map of Council requests**

O Council district

O Request in FY18 CIB

O FY19 request



## District 29 | Johnson, K.

#### 12PW0028

Title **BELL ROAD** 

Widen existing 2-lane roadway to provide a center turn lane. From Description

Anderson Road to I40E.

NashvilleNext Guiding Principles







Efficient government factors

Condition, Planning context, Project need

Road or intersection effectiveness

Concept Map: Centers



_	Funding estimates Including FY18 estimate where available.										
Department	FY18 request	FY19	FY20	FY21	FY22	FY23	Beyond				
Public Works			\$8,000,000								
	Build										

## District 29 | Johnson, K.

#### 13PW0029

Title ANDERSON ROAD SW - FROM SMITH SPRINGS RD TO HARBOUR TOWN

Anderson Road SW - From Smith Springs Rd to Harbour Town: Description

Construct Sidewalks - Multi Use Trail, Right-of-Way and Stormwater

Drainage

Walk n Bike sidewalk score 85 NashvilleNext Guiding Principles









Efficient government factors

**Planning context, Project need** 



_	Funding estimates Including FY18 estimate where available.									
Department	FY18 request	FY19	FY20	FY21	FY22	FY23	Beyond			
Public Works	\$1,500,000									
	Build									

## District 29 | Johnson, K.

#### 13PW0032

Title SIDEWALKS - NASHBORO BLVD FROM BELL RD TO MURFREESBORO PK

Description Sidewalks - Nashboro Blvd from Bell Rd to Murfreesboro Pk - to fill in incomplete areas

Walk n Bike sidewalk score 52

NashvilleNext Guiding Principles











Efficient government factors

Planning context, Project need

Sidewalk effectiveness N

Medium

Concept Map: Centers



	Funding estimates Including FY18 estimate where available.										
Department	FY18 request	FY19	FY20	FY21	FY22	FY23	Beyond				
Public Works	\$2,200,000										
	Build										

#### District 29 | Johnson, K. Included in FY18 CIB

#### 14PW0013

SIDEWALKS - SMITH SPRINGS ROAD - FROM ANDERSON RD TO Title

MILBRIDGE RD

Description Sidewalks - Smith Springs Road - From Anderson Rd to Milbridge Rd -

Construct Sidewalk and Curbing On One Side

Walk n Bike sidewalk score 44 NashvilleNext Guiding Principles







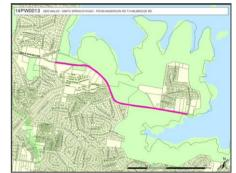
Efficient government factors

Planning context, Project need

Sidewalk effectiveness

Low

Concept Map: Green network



	Funding estimates Including FY18 estimate where available.										
Department	FY18 request	FY19	FY20	FY21	FY22	FY23	Beyond				
Public Works	\$3,400,000										
	Build										

## Included in FY18 CIB District 29 | Johnson, K.

#### 18CL0001

Title COUNTY CLERK SOUTH BRANCH RENOVATION AND EXPANSION AT

SOUTH POLICE PRECINCT

Description Renovate/Expand to allow for full-service motor vehicle operations at

South Police Precinct.

NashvilleNext Guiding Principles





Efficient government factors

Condition, Planning context, Project leveraging, Project need



	Funding estimates Including FY18 estimate where available.										
Department	FY18 request	FY19	FY20	FY21	FY22	FY23	Beyond				
County Clerk	\$10,000										
	Build										

## District 29 | Johnson, K.

### 18PR0012

Title

Parkland in Nashboro Village

### NashvilleNext Guiding Principles









Efficient government factors

#### **Project need**

Concept Map: Green network



### **Department comments and estimates**

#### **Parks**

Department comment Additional information needed. Glad to assess.

## District 29 | Johnson, K.

#### 18PW0099

Title Sidewalks: fill gaps on Owendale Dr

Walk n Bike sidewalk score 23

NashvilleNext Guiding Principles









Efficient government factors

**Condition, Project need** 

Sidewalk effectiveness Medium

Concept Map: Existing conditions



### **Department comments and estimates**

Public Works Sidewalk

Department comment Design and construction of sidewalk on one side of the street.

### **Funding estimates**

Including FY18 estimate where available.

Department FY18 request FY19 FY20 FY21 FY22 FY23 Beyond

Public Works \$4,400,000 \$3,600,000

Build/purchase

## District 29 | Johnson, K.

#### 18PW0144

Title STREET LIGHTS - ON BELL RD - FROM SMITH SPRINGS RD TO

STEWARTS FERRY PIKE

Description Street Lights - On Bell Rd - From Smith Springs Rd to Stewarts Ferry

Pike

NashvilleNext Guiding Principles



Efficient government factors

#### **Project need**



	Funding estimates Including FY18 estimate where available.										
Department	FY18 request	FY19	FY20	FY21	FY22	FY23	Beyond				
Public Works	\$2,500,000										

#### District 29 | Johnson, K. Included in FY18 CIB

#### 18PW0145

Title STREET LIGHTING - BELL RD - DECORATIVE LIGHTING ALONG 400

**BLOCK OF BELL RD** 

Street Lighting - Bell Road - Decorative Lighting Along 400 Block of Bell Efficient government factors Description

NashvilleNext Guiding Principles







**Project need** 

Concept Map: Centers



	Funding estimates Including FY18 estimate where available.										
Department	FY18 request	FY19	FY20	FY21	FY22	FY23	Beyond				
Public Works	\$140,000										

## District 29 | Johnson, K.

#### 85PW043

Title SMITH SPRINGS ROAD-CONSTRUCT (BELL RD TO ANDERSON RD)

Description Widening Engineering-Row-Construct Phases New Project Re-Initiated

by Councilmember 2012.

NashvilleNext Guiding Principles



Efficient government factors

Planning context, Project need

Road or intersection effectiveness Low



	Funding estimates Including FY18 estimate where available.										
Department	FY18 request	FY19	FY20	FY21	FY22	FY23	Beyond				
Public Works	\$2,100,000	\$2,700,000	\$2,700,000								
	Build Build Build										

## District 29 | Johnson, K.

#### 17PL0005

Title Construct Smith Springs library branch

Description Provides services consistent with the needs of the community

identified to address social and economic growth addressing library

services.

Build a new branch near the intersection of Smith Springs Pike and Need

Anderson Road to meet NPL Facilities Master Plan in already identified

recreational area in master plan.

Details Provides services consistent with the needs of the community

identified to address social and economic growth addressing library

services. Cost estimate \$1.9 M

NashvilleNext Guiding Principles







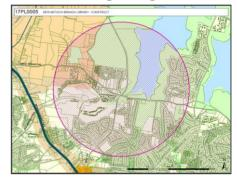




Efficient government factors

Planning context, Project need, Resource leveraging

Concept Map: Program alignment



### **Department comments and estimates**

#### Library

Department comment This project is already submitted as a Library capital FY18 project to purchase the needed land and funding for

construction in FY20 - FY21

	Funding estimates Including FY18 estimate where available.										
Department	FY18 request	FY19	FY20	FY21	FY22	FY23	Beyond				
Library	\$1,200,000			\$12,531,00	0						
	Build/purchase			Build/purcha	ase						

## District 29 | Johnson, K.

#### 18PW0100

Title Traffic signal at intersection of Couchville Pike at Bell Road

Need To address need for traffic signal due to addition of large office project being built in a residential area. Residents requested the light due to

the increased activity at the intersection of Couchville Pike at Stewarts Ferry/Bell Road. Traffic Light | Is project in department master plan?

Yes

Details Cost estimate \$200,000

NashvilleNext Guiding Principles







ty Accessibility Prosperity Neighborhoods Education Em

Efficient government factors

**Project need** 

Road or intersection effectiveness

- 1. N.A. - -

High



	Funding estimates Including FY18 estimate where available.									
Department	FY18 request	FY19	FY20	FY21	FY22	FY23	Beyond			
Public Works	\$300,000	\$350,000								
	Build/purchase	Build/purchase								

# District 29 | Johnson, K.

#### 19-29-01

Title Bleachers for Visitors side for Una Park

Bleachers for Visitors side for Una Park. Renovation | Is project in Need

department master plan? Yes

Provides safe seating for children and families utilizing park facilities. Details

Estimated cost \$20,000.00

NashvilleNext Guiding Principles









Efficient government factors

**Project need** 

Park effectiveness High

Concept Map: Green network



	Funding estimates Including FY18 estimate where available.										
Department	FY18 request	FY19	FY20	FY21	FY22	FY23	Beyond				
Parks		\$275,000									
	Build/purchase										

## District 29 | Johnson, K.

## 19-29-03

Title Bike racks at Smith Springs Community Center

Bike racks for new community center to ensure safe keeping of bikes Need

to correspond to bike lanes and new sidewalks for pedestrians utilizing Efficient government factors the community center. To meet needs in community due to none existent in southeast nashville | Is project in department master plan?

Yes

Cost estimate forthcoming. Will submit later today when receive. Details

Comes from Metro Arts.

NashvilleNext Guiding Principles









## Planning context

#### Concept Map: Green network



#### **Department comments and estimates**

#### **Arts Commission (Lead)**

Department comment

According to Metro Parks, there are already four bike racks planned and on order for Smith Springs Community Center. An additional round of artist-designed bike racks is not in our master plan or 2 year work plan. \$210,000 is already encumbered for the Smith Springs Community Center. (\$150,000/artist fees \$60,000 admin/site work - FY2018 CIB 17AR0002) Artist has been selected and public artwork is close to fabrication stage.

## District 29 | Johnson, K.

#### 19-29-04

Title Public Art Project

Description Beautification Project/Community Mural

The SE Quadrant specifically the East Side of Murfreesboro Road which  $\frac{\text{Efficient government factors}}{\text{Efficient government factors}}$ Need

has a large population of homes has not been given the same opportunities for public art as other areas of the city. This project has been requested by several community leaders and has been discussed at recent community meetings. The community overwhelmingly would like to see this project as it will enhance a entrance way into the community and add to the growing community pride for the area. The project brings people together from all walks of life for a common

purpose to enhance the area and build community pride.

Details Public Art Project that will include various artists who reside in the

community. Project cost \$10,000.00 | Is project in department

master plan? Yes

NashvilleNext Guiding Principles













### **Project need**

#### Concept Map: Centers



#### **Department comments and estimates**

#### **Arts Commission**

Department comment

This request is ineligible for Capital funds due to the temporary nature of the project and the fact that we're not sure if the desired location for the mural is in Metro ROW or on Metro property. This would be more appropriate for a THRIVE public art and placemaking project request (Metro Arts - operational funds or MPW beautification funds). Pending FY19 budget approval, THRIVE public art and placemaking category will increase to \$10,000 per project. http://www.nashville.gov/Arts-Commission/THRIVE.aspx

## District 30 Potts

FY18 requests 3

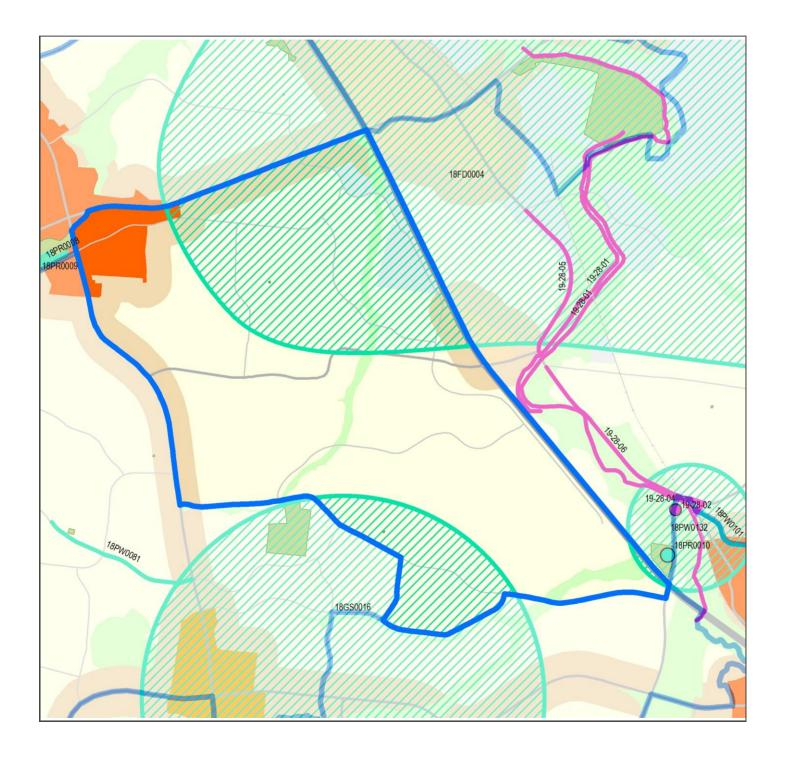
FY19 requests

## **Map of Council requests**

O Council district

O Request in FY18 CIB

O FY19 request



Included in FY18 CIB District 30 | Potts

#### 14BE0028

Title OVERTON CLUSTER ELEMENTARY - NEW 800 STUDENT ELEMENTARY

Overton Cluster Elementary - New 800 Student Elementary Description

NashvilleNext Guiding Principles





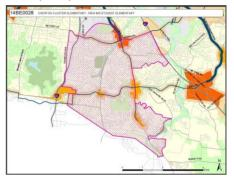




Efficient government factors

Planning context, Project need

Concept Map: Location TBD



	Funding estimates Including FY18 estimate where available.										
Department	FY18 request	FY19	FY20	FY21	FY22	FY23	Beyond				
MNPS		\$25,890,000									
	Build										

Included in FY18 CIB District 30 | Potts

#### 14BE0031

Title OVERTON CLUSTER MIDDLE - NEW 1,000 STUDENT MIDDLE SCHOOL

Description Overton Cluster Middle - New 1,000 Student Middle School

NashvilleNext Guiding Principles









Efficient government factors

Planning context, Project need

Concept Map: Location TBD



Funding esti	<b>mates</b> 3 estimate where	available.					
Department	FY18 request	FY19	FY20	FY21	FY22	FY23	Beyond
MNPS			\$30,450,000				
			Build				

Included in FY18 CIB District 30 | Potts

#### 18CL0001

Title COUNTY CLERK SOUTH BRANCH RENOVATION AND EXPANSION AT

SOUTH POLICE PRECINCT

Description Renovate/Expand to allow for full-service motor vehicle operations at

South Police Precinct.

NashvilleNext Guiding Principles







Efficient government factors

Condition, Planning context, Project leveraging, Project need



	Funding estimates Including FY18 estimate where available.										
Department	FY18 request	FY19	FY20	FY21	FY22	FY23	Beyond				
County Clerk	\$10,000										
	Build										

## District 31 Bedne

FY18 requests 9

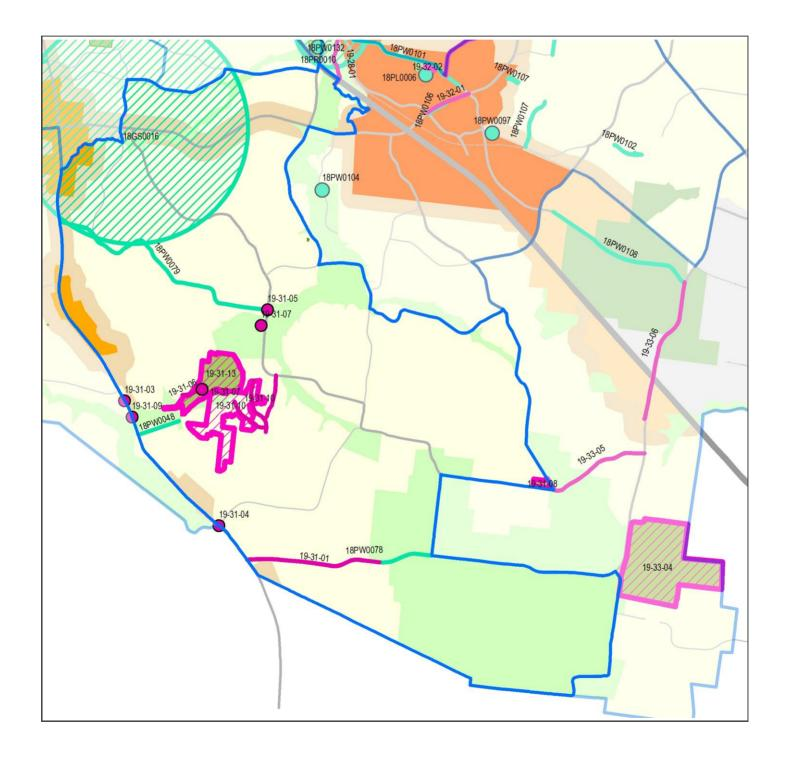
FY19 requests 13

## **Map of Council requests**

O Council district

O Request in FY18 CIB

O FY19 request



### 10PW0004

Title CEDARMONT DRIVE BRIDGE REPLACEMENT

Bridge Replacement and Stormdrainage Improvements Description

### NashvilleNext Guiding Principles





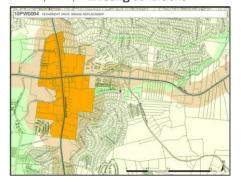




Efficient government factors

#### **Project need**

Road or intersection effectiveness Low



	Funding estimates Including FY18 estimate where available.										
Department	FY18 request	FY19	FY20	FY21	FY22	FY23	Beyond				
Public Works	\$1,600,000										
	Build										

12PW0030

Title NOLENSVILLE ROAD (SR-11)

Description Widen from 2 to 5 lanes, OHB (SR254) to Williamson County Line

Walk n Bike sidewalk score 53

NashvilleNext Guiding Principles









Efficient government factors

Condition, Planning context, Project need, Resource leveraging

Road or intersection effectiveness Low

Concept Map: Centers



	Funding estimates Including FY18 estimate where available.										
Department	FY18 request	FY19	FY20	FY21	FY22	FY23	Beyond				
Public Works	\$34,200,000										
	Build										

#### 14BE0028

Title OVERTON CLUSTER ELEMENTARY - NEW 800 STUDENT ELEMENTARY

Overton Cluster Elementary - New 800 Student Elementary Description

### NashvilleNext Guiding Principles



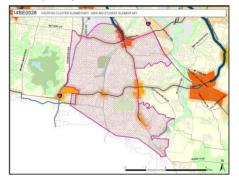




Efficient government factors

Planning context, Project need

Concept Map: Location TBD



	Funding estimates Including FY18 estimate where available.											
Department	FY18 request	FY19	FY20	FY21	FY22	FY23	Beyond					
MNPS		\$25,890,000										
		Build										

#### 14BE0031

Title OVERTON CLUSTER MIDDLE - NEW 1,000 STUDENT MIDDLE SCHOOL

Overton Cluster Middle - New 1,000 Student Middle School Description

NashvilleNext Guiding Principles





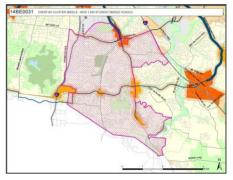




Efficient government factors

Planning context, Project need

Concept Map: Location TBD



Funding esti	<b>mates</b> 3 estimate where	available.					
Department	FY18 request	FY19	FY20	FY21	FY22	FY23	Beyond
MNPS			\$30,450,000				
			Build				

#### 16PW0033

Title SIDEWALKS AND TURN LANE - BLUE HOLE ROAD

Description From West Highland Dr to Maxwell School Entrance. Includes Left Turn

Lane at School. Engineering, ROW and Construction

Walk n Bike sidewalk score 46 NashvilleNext Guiding Principles







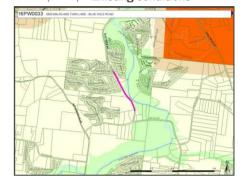




Efficient government factors

Planning context, Project need

Road or intersection effectiveness Low



	Funding estimates Including FY18 estimate where available.										
Department	FY18 request	FY19	FY20	FY21	FY22	FY23	Beyond				
Public Works	\$1,030,000	\$2,800,000									
	Build	Build									

#### 18CL0001

Title COUNTY CLERK SOUTH BRANCH RENOVATION AND EXPANSION AT

SOUTH POLICE PRECINCT

Description Renovate/Expand to allow for full-service motor vehicle operations at

South Police Precinct.

NashvilleNext Guiding Principles







Efficient government factors

Condition, Planning context, Project leveraging, Project need



_	Funding estimates Including FY18 estimate where available.										
Department	FY18 request	FY19	FY20	FY21	FY22	FY23	Beyond				
County Clerk	\$10,000										
	Build										

### 18GS0016

Title Civic center at Bell Road

Planning note Identify project need and potential location to develop project costs and feasibility

NashvilleNext Guiding Principles











Efficient government factors

#### **Project need**

Concept Map: Location TBD



### 18PW0048

Title

Road improvements and connection for Culbertson Rd

### NashvilleNext Guiding Principles

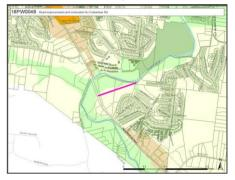






Efficient government factors

#### **Project need**



	Funding estimates Including FY18 estimate where available.										
Department	FY18 request	FY19	FY20	FY21	FY22	FY23	Beyond				
Public Works	\$1,500,000	\$1,500,000									
		Build/purchase									

#### 18PW0079

Title Barnes road pull-offs

Address lack of pull-offs from Barnes for stopped vehicles and police. Description

NashvilleNext Guiding Principles







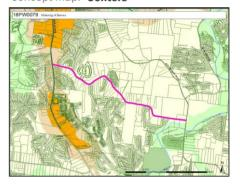


Efficient government factors

#### **Project need**

Road or intersection effectiveness Low

Concept Map: Centers



### **Department comments and estimates**

**Public Works** Road or intersection

Department comment Widen narrow segments

### **Funding estimates**

Including FY18 estimate where available.

Department FY18 request FY19 FY20 FY21 FY22 FY23 Beyond

Public Works \$5,000,000

Build/purchase

## District 31 | Bedne

#### 19-31-01

Title Repave Burkitt Road

Description Between Nolensville Rd and Gloryland Ln

Need One issue that continues to plague our roads is when contractors at

these new developments cut up the road to put in their utilities. roads are cut up in multiple places and are treacherous to drive on. Not including traffic added from the slowing down of vehicles going over these holes. We got Burkitt road resurfaced and developers cut it up

and never seem to replace it correctly. (Years Now)

Details Burkitt Road from Nolensville Road all the way to Gloryland Lane has

been cut up and not replaced correctly. Old Hickory Blvd, although under construction, near the community center. Whittemore Lane was cut on both ends for water utilities, and there is quite a drop on the Burkitt Road end. | Is project in department master plan? Yes

NashvilleNext Guiding Principles











Efficient government factors

**Condition, Project need** 

Road or intersection effectiveness **Medium** 



Similar proj	Similar projects included in FY18 CIB								
ProjectID	Title		Amount						
18PW0078	Widening of Burk	kitt from Nolensville to Whittemore Ln	\$25,000,000						
Relationship	Related	Prior request to widen Burkitt Rd							

	Funding estimates Including FY18 estimate where available.										
Department	FY18 request	FY19	FY20	FY21	FY22	FY23	Beyond				
Public Works		\$250,000									
		Build/purchase									

### District 31 | Bedne

19-31-02

Title Snow removal vehicles

Need Elderly and disable live in the Cane Ridge area. Without snow plowing

emergency response vehicles can't get to them

Details Look at expanding the snow plowing to include areas with different

needs (beyond primary, secondary, etc). Additional vehicles | Is project

in department master plan? No

Planning note Fleet additions are included in the CIB, but a policy change on snow

plowing should precede.

NashvilleNext Guiding Principles





Efficient government factors

**Project need** 

#### **Department comments and estimates**

**Public Works** 

Department comment Cost includes study to evaluate the need and impact of 2 additional vehicles, as well as the cost of the two

vehicles.

Funding estimates
Including FY18 estimate where available.

Department FY18 request FY19 FY20 FY21 FY22 FY23 Beyond

Public Works \$400,000

Build/purchase

## District 31 | Bedne

### 19-31-03

Title Add traffic light at Lenox Creekside Dr and Nolensville Rd

Need People on the Lenox Creekside subdivision have a hard time getting in

and out.

Details Traffic light | Is project in department master plan? No

NashvilleNext Guiding Principles





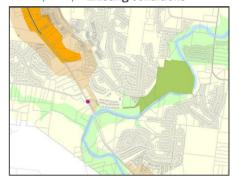




Efficient government factors

#### Project need

Road or intersection effectiveness High



_	Funding estimates Including FY18 estimate where available.										
Department	FY18 request	FY19	FY20	FY21	FY22	FY23	Beyond				
Public Works		\$300,000									
		Build/purchase									

## District 31 | Bedne

#### 19-31-04

Title Add right turning lane on Pettus Rd. to Nolensville Rd.

Need Right turn lane at new traffic signal at the end of Pettus Rd. Traffic

backs up there waiting on green light and cannot reach road to turn right quickly. Also if one from south nolensville road to Pettus a right

turning lane might move traffic along quicker.

Details turn lane | Is project in department master plan? Yes

NashvilleNext Guiding Principles





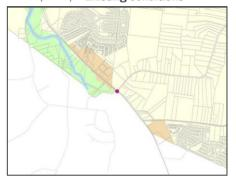




Efficient government factors

#### **Project need**

Road or intersection effectiveness **Medium** 



Funding estimates Including FY18 estimate where available.								
Department	FY18 request	FY19	FY20	FY21	FY22	FY23	Beyond	
Public Works		\$650,000						
		Build/purchase						

## District 31 | Bedne

### 19-31-05

Title Intersection improvement at Barnes Rd. and Old Hickory Blvd.

Need Safety - Intersection is dangerous because is hard to see incoming

traffic.

Details New facility | Is project in department master plan? No

#### NashvilleNext Guiding Principles





### Efficient government factors

#### **Project need**

Road or intersection effectiveness **Medium** 



Funding estimates Including FY18 estimate where available.								
Department	FY18 request	FY19	FY20	FY21	FY22	FY23	Beyond	
Public Works		\$500,000						
		Build/purchase						

## District 31 | Bedne

### 19-31-06

Title Street light at the end of Sunnywood Dr.

The street ends by the park, at night vehicles drive there and engage in Need

activities not conduce to safety.

Details street light | Is project in department master plan? No NashvilleNext Guiding Principles





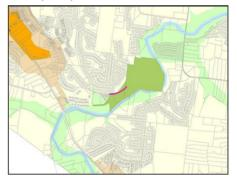




Efficient government factors

**Project need** 

Concept Map: Green network



Funding estimates Including FY18 estimate where available.									
Department	FY18 request	FY19	FY20	FY21	FY22	FY23	Beyond		
Public Works		\$15,000							
		Build/purchase							

## District 31 | Bedne

#### 19-31-07

Title Security cameras at greenway parking lots

Need Installing a camera that records 24hrs and uploads the video to be

revised as needed. There is no monitoring or recording, vehicles have

been broken into.

Details NA | Is project in department master plan? Yes

#### NashvilleNext Guiding Principles





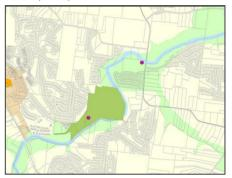




portunity Accessibility Prosperity Ne

# Efficient government factors Planning context, Project need

Concept Map: Green network



#### **Department comments and estimates**

Parks Greenway

Department comment Cameras are on the department's list for priority park locations countywide and will be implemented as funding

allows.

## District 31 | Bedne

### 19-31-08

Title Cecil Rhea Crawford Park improvement

Need The building is due for an update. A vehicle run through the

playground, it is unsafe at its current location without protection.

Renovation | Is project in department master plan? No

Details Build new playground, upgrade the parking lot, upgrade the kitchen

area, repair/paint the exterior of the building

#### NashvilleNext Guiding Principles









Efficient government factors

#### **Project need**

Park effectiveness

Low

Concept Map: Green network



	Funding estimates Including FY18 estimate where available.									
Department	FY18 request	FY19	FY20	FY21	FY22	FY23	Beyond			
Parks		\$175,000	,							
	Build/purchase									

## District 31 | Bedne

19-31-09

Title Replace "Keep right" sign on Nolensville Road

Description For overtaking lane from Mill Creek Bridge to High Point Terrace

Need Install a sign that was removed at the overtaking lane heading south

on Nolensville Road. "Keep right unless to pass" needs to be (re)installed after the Mill Creek bridge where it was either removed or

stolen.

Details sign | Is project in department master plan? Yes

NashvilleNext Guiding Principles









Efficient government factors

**Project need** 

Road or intersection effectiveness High



_	Funding estimates Including FY18 estimate where available.									
Department	FY18 request	FY19	FY20	FY21	FY22	FY23	Beyond			
Public Works		\$300								
		Build/purchase								

## District 31 | Bedne

### 19-31-10

Title Traffic calming at Autumn Oaks/Indian Creek/Concord Hills

Neiborhoods

Need we need traffic calming, some additional Stop signs, and crosswalks,

particularly where there are school bus stops.

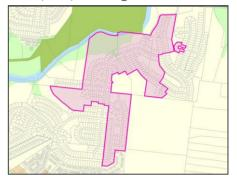
Details Traffic calming | Is project in department master plan? Yes

NashvilleNext Guiding Principles



Efficient government factors

**Project need** 



	Funding estimates Including FY18 estimate where available.									
Department	FY18 request	FY19	FY20	FY21	FY22	FY23	Beyond			
Public Works		\$50,000								
	Build/purchase									

## District 31 | Bedne

### 19-31-11

Title Bridge across Mill Creek to connect Culbertson Rd to the existing

greenway

Need Connection bridge accross Mill Creek from the playground area of

> Indian Creek Estates on Culbertson Road to the existing green way this Planning context, Project need would provide excess to the green way for people in Autumn Oaks, Concord Hill, Indian Creek Estates and the new development on the Brinkley property, these areas could walk to the green way and not

have to drive.

Details Bridge | Is project in department master plan? Yes

Planning note Need to clarify if this is a greenway bridge or a vehicular bridge.

NashvilleNext Guiding Principles





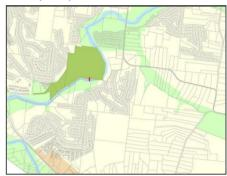




Efficient government factors

Greenway effectiveness Medium

Concept Map: Green network



Department comments and estimates							
Public Works	Road or intersection						
Department comment	Estimate is for a vehicular bridge.						
Parks	Greenway						
Department comment	Bridge project is a Greenway priority. Plans for replacement of dangerous low water crossing are complete and permits are in place. Plans are needed to provide safe ped crossing at Culbertson Road and build greenway section south of Culbertson.						

Funding estimates Including FY18 estimate where available.										
Department	FY18 request	FY19	FY20	FY21	FY22	FY23	Beyond			
Parks		\$115,000	\$750,000							
		Plan/Study	Build/purchase							
Public Works		\$5,000,000								
		Build/purchase								

# District 31 | Bedne

### 19-31-12

Title Road paving Broken Bow Dr, Calderwood Dr, and Santeelah Way

Need Safety, uneven or defective roads lower vehicle performance

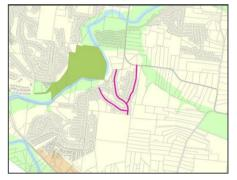
Details Pavement | Is project in department master plan? No

### NashvilleNext Guiding Principles



Efficient government factors

#### **Condition, Project need**



_	Funding estimates Including FY18 estimate where available.										
Department	FY18 request	FY19	FY20	FY21	FY22	FY23	Beyond				
Public Works		\$300,000									
		Build/purchase									

## District 31 | Bedne

### 19-31-13

Title Phase II Mill Creek Greenway

Complete -planned amenities in the Mill Creek Greenway Need

Funding of the Phase II of the project. Expansion | Is project in Details

department master plan? Yes

NashvilleNext Guiding Principles









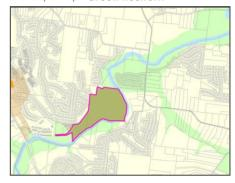


Efficient government factors

### **Project need**

Greenway effectiveness High

Concept Map: Green network



### **Department comments and estimates**

**Parks** Greenway

Proposed project costs include grading, drainage, irrigation and sprigging of one new multi-use field. No sports Department comment

lighting.

### **Funding estimates**

Including FY18 estimate where available.

Department FY18 request FY19 FY20 FY21 FY22 FY23 Beyond

Parks \$350,000

# District 32 Dowell

FY18 requests 13

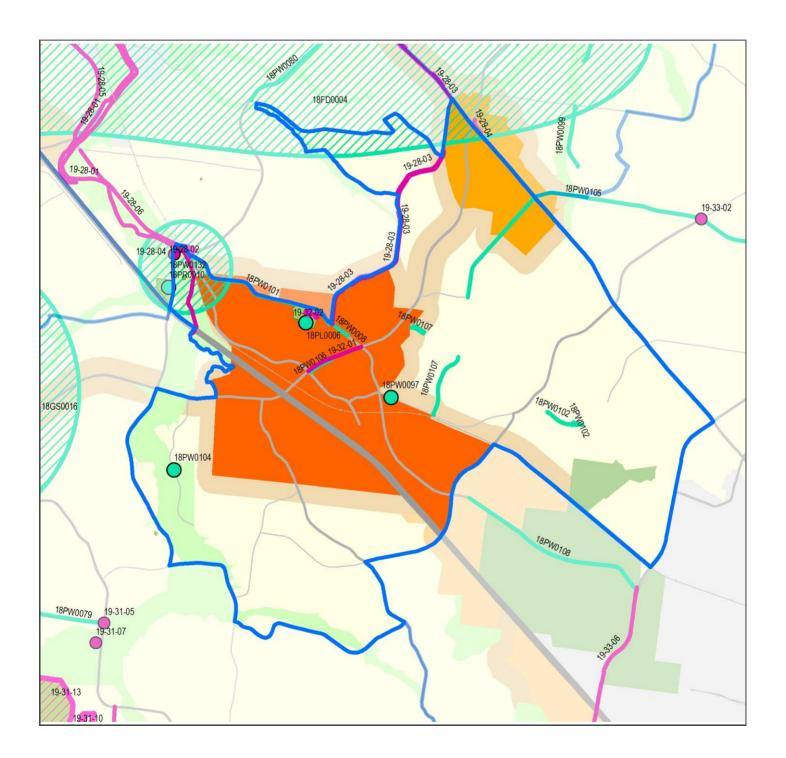
FY19 requests 2

## **Map of Council requests**

O Council district

O Request in FY18 CIB

O FY19 request



District 32 | Dowell Included in FY18 CIB

### 10PW0027

Title

WIDEN ANTIOCH PIKE FROM RICHARDS ROAD TO HICKORY HOLLOW **PKWY** 

NashvilleNext Guiding Principles









Efficient government factors

Planning context, Project need

Road or intersection effectiveness Low



	Funding estimates Including FY18 estimate where available.										
Department	FY18 request	FY19	FY20	FY21	FY22	FY23	Beyond				
Public Works				\$12,900,000	\$5,600,000						
				Build	Build						

### 18CL0001

Title COUNTY CLERK SOUTH BRANCH RENOVATION AND EXPANSION AT

SOUTH POLICE PRECINCT

Description Renovate/Expand to allow for full-service motor vehicle operations at

South Police Precinct.

NashvilleNext Guiding Principles









Efficient government factors

**Condition, Planning context, Project** leveraging, Project need



_	Funding estimates Including FY18 estimate where available.									
Department	FY18 request	FY19	FY20	FY21	FY22	FY23	Beyond			
County Clerk	\$10,000									
	Build									

### 18PW0008

Title Sidewalk on Mt. View from Curtis Hollow Rd to Rural Hill Rd

NashvilleNext Guiding Principles









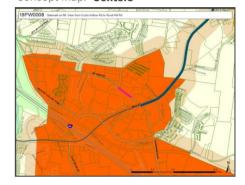
High

Efficient government factors

**Condition, Project need** 

Sidewalk effectiveness

Concept Map: Centers



### **Department comments and estimates**

Public Works Sidewalk

Department comment Design and construction of sidewalk on one side of the street.

## **Funding estimates**

Including FY18 estimate where available.

Department FY18 request FY19 FY20 FY21 FY22 FY23 Beyond

Public Works \$1,100,000 \$865,000

#### District 32 | Dowell Included in FY18 CIB

### 18PW0097

Title

Bell Forge Pw and Mt View Rd. intersection improvement

NashvilleNext Guiding Principles





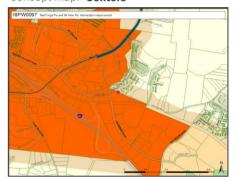




Efficient government factors

### **Project need**

Road or intersection effectiveness High



	Funding estimates Including FY18 estimate where available.									
Department	FY18 request	FY19	FY20	FY21	FY22	FY23	Beyond			
Public Works	\$300,000	\$300,000								
		Build/purchase								

#### 18PW0101

Title Mt View sidewalks

Description Add sidewalks from Curtis Hollow Rd to Rural Hill Rd, including a

crosswalk at Curtis Hollow

Walk n Bike sidewalk score 100

NashvilleNext Guiding Principles









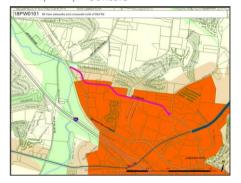


Efficient government factors

**Condition, Project need** 

Sidewalk effectiveness High

Concept Map: Centers



## **Department comments and estimates**

Public Works Sidewalk

Department comment Design and construction of sidewalk on one side of the street.

**Planning Commission** 

(Support)

Department comment Sidewalk project underway on Mt. View Road from Rural Hill Road to Curtis Hollow Road. (Construction Scheduled,

4/29/2018)

**Funding estimates** 

Including FY18 estimate where available.

Department FY18 request FY19 FY20 FY21 FY22 FY23 Beyond

Public Works \$1,020,000 \$865,000

### 18PW0102

Title Crosswalks and sidewalks at Asheford Tr and Murphywood

NashvilleNext Guiding Principles









portunity Accessibility Prosperity

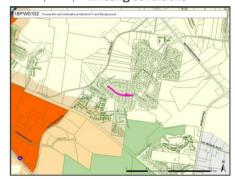
Efficient government factors

Planning context, Project need

Sidewalk effectiveness

High

Concept Map: Existing conditions



### **Department comments and estimates**

Public Works Sidewalk

Department comment Design and construction of sidewalk on one side of the street.

### **Funding estimates**

Including FY18 estimate where available.

Department FY18 request FY19 FY20 FY21 FY22 FY23 Beyond

Public Works \$80,000 \$100,000

### 18PW0104

Title

Speed bump in Hickory Park Dr. between Bell Trace Dr. and Rivendell Ct

### NashvilleNext Guiding Principles



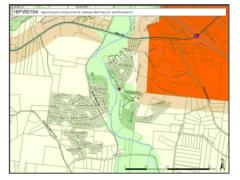






Efficient government factors

### **Project need**



	Funding estimates Including FY18 estimate where available.									
Department	FY18 request	FY19	FY20	FY21	FY22	FY23	Beyond			
Public Works	\$30,000	\$30,000								
	Build/purchase									

### 18PW0105

Title Hamilton Church Rd. improvements (sidewalks, bike lanes, lighting)

Walk n Bike sidewalk score 40

### NashvilleNext Guiding Principles



Efficient government factors

#### **Condition, Project need**

Concept Map: Centers



### **Department comments and estimates**

Public Works Sidewalk, Bike facility

Department comment Design and construct streetscape improvements. Coordinate with upcoming TDOT safety project.

**Planning Commission** 

(Support)

Department comment Bikeway not in the WalknBike plan. Not funded or planned. Bikelanes could be incorporated with road rebuild.

	Funding estimates Including FY18 estimate where available.									
Department	FY18 request	FY19	FY20	FY21	FY22	FY23	Beyond			
Public Works	\$6,500,000	\$8,950,000	\$8,950,000							
	Build/purchase									

#### 18PW0106

Title Bell Rd. sidewalks completion

Description Complete sidewalks from Hickory Hollow Parkway to existing sidewalk

on south side.

NashvilleNext Guiding Principles











High

Efficient government factors

Planning context, Project need

Sidewalk effectiveness

Concept Map: Centers



## **Department comments and estimates**

Public Works Sidewalk

Department comment Design and construction of sidewalk on one side of the street.

Planning Commission

(Support)

Department comment Sidewalk project underway on Bell Road from Hickory Hollow Lane to Hickory Hollow Parkway. (Construction

Scheduled, no date set)

**Funding estimates** 

Including FY18 estimate where available.

Department FY18 request FY19 FY20 FY21 FY22 FY23 Beyond

Public Works \$1,100,000 \$820,000

#### 18PW0107

Sidewalks on Baby Ruth Ln. to Eagle View Blvd and connect to new Title

Ridgeview ES

Walk n Bike sidewalk score 15 NashvilleNext Guiding Principles









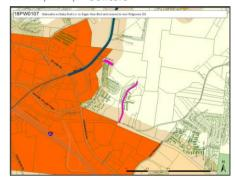


Efficient government factors

**Condition, Project need** 

Sidewalk effectiveness Low

Concept Map: Centers



### **Department comments and estimates**

**Public Works** Sidewalk

Department comment Design and construction of sidewalk on one side of the street.

## **Funding estimates**

Including FY18 estimate where available.

Department FY18 request FY20 FY21 FY22 FY23 Beyond FY19

Public Works \$2,660,000 \$5,400,000

### 18PW0108

Title

Extend Crossings Blvd to Old Hickory Blvd

NashvilleNext Guiding Principles











Efficient government factors

Planning context, Project need

Road or intersection effectiveness Low



	Funding estimates Including FY18 estimate where available.									
Department	FY18 request	FY19	FY20	FY21	FY22	FY23	Beyond			
Public Works	\$25,000,000	\$25,000,000								
	Build/purchase									

### 18PW0132

Title

Conduct a study to improve the intersections of Hickory Hollow Parkway, Blue Hole Road, Antioch Pike, Una Antioch Pike, and Mt View Rd

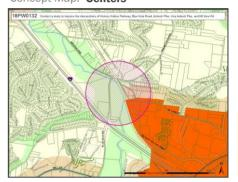
NashvilleNext Guiding Principles



Efficient government factors

#### **Project need**

Road or intersection effectiveness High



	Funding estimates Including FY18 estimate where available.									
Department	FY18 request	FY19	FY20	FY21	FY22	FY23	Beyond			
Public Works	\$75,000	\$75,000								
		Build/purchase								

#### 91PW002A

Title HICKORY HOLLOW PKWY EXTENSION - COMBINED IMPROVEMENTS

Description From Blue Hole Rd to Hickory Hollow Pkwy: Includes Phase

IEngineering & Right of Way. Construct a New Alignment Bridge and Approaches Over Mill Creek and CSX RR. Phase 2 - Roadway Upgrade

Along Hickory Hollow Pkwy

NashvilleNext Guiding Principles



Efficient government factors

Planning context, Project need

Road or intersection effectiveness Low



Funding estimates Including FY18 estimate where available.										
Department	FY18 request	FY19	FY20	FY21	FY22	FY23	Beyond			
Public Works			\$500,000	\$5,000,000	\$3,000,000					
			Build	Build	Build					

## District 32 | Dowell

#### 19-32-01

Title Bell Road lighting improvement

Description From Hickory Hollow Pkwy intersection to Mt View Rd

Safety, poor condition and traffic flow. This is recurrent issue for the Need

> last ten years or more. The utility poles/light fixtures are obsolete. The electrical infrastructure needs updating. The poles are constantly down Sidewalk effectiveness and lights not working. We would like new utility poles, infrastructure

and installation for Bell Rd.

Details Need engineering resources to investigate and see exactly what all

work needs to be done to solve the issues with the lighting and

infrastructure in that area. Once we get this investigation completed, I

can provide you more of a timetable for the comple

NashvilleNext Guiding Principles













Efficient government factors

**Project need** 

High

Concept Map: Centers



### **Department comments and estimates**

**Public Works** Sidewalk

Department comment Design and installation of new lighting.

**Funding estimates** 

Including FY18 estimate where available.

Department FY18 request FY19 FY20 FY21 FY22 FY23 Beyond

Public Works \$600,000

## District 32 | Dowell

### 19-32-02

Title Install shade structure at Southeast Community Center Park

Children are getting burned on the playground equipment. This is a Need

safety issue. Requesting sunshade structures to cover three play equipment zones at Southeast. The shades cover the playground to

prevent direct sunlight and make is safe for play.

Details An estimated cost to purchase/ install shade structures over the three Concept Map: Centers

play equipment zones at Southeast is approximately \$222,986.

NashvilleNext Guiding Principles





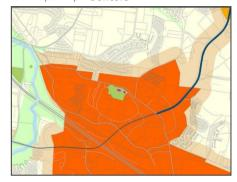




Efficient government factors

**Project need** 

Park effectiveness Medium



### **Department comments and estimates**

**Parks** Park

Per 2017 study. Department comment

### **Funding estimates**

Including FY18 estimate where available.

Department FY18 request FY19 FY20 FY21 FY22 FY23 Beyond

Parks \$140,000

# District 33 Lee

FY18 requests **7** 

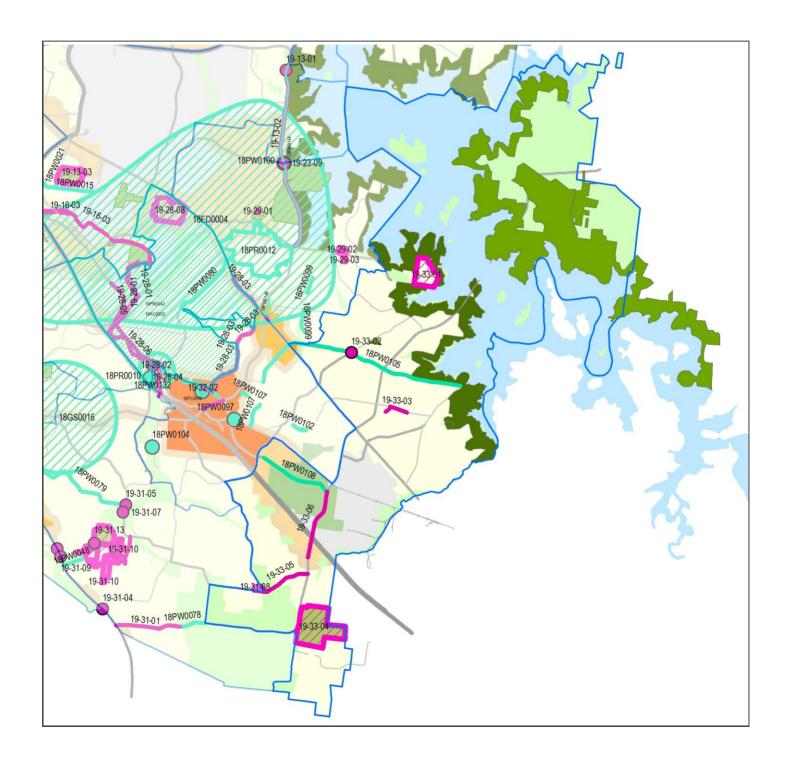
FY19 requests 6

## **Map of Council requests**

O Council district

O Request in FY18 CIB

O FY19 request



09PW0003

Title SIDEWALKS - THOMAS EDISON SCHOOL ENTRANCE TO TRU LONG

DRIVE

Description Construct Sidewalks on the same side of Thomas Edison School

Entrance to Tru Long Drive

Walk n Bike sidewalk score 50 NashvilleNext Guiding Principles



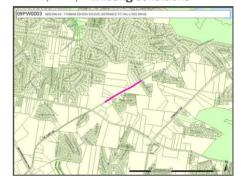




Efficient government factors

Planning context, Project need

Sidewalk effectiveness Medium



	Funding estimates Including FY18 estimate where available.									
Department	FY18 request	FY19	FY20	FY21	FY22	FY23	Beyond			
Public Works	\$800,000									
	Build									

### 13PW0040

Title SIDEWALKS - HOBSON PIKE FROM PIN HOOK RD TO JFK MIDDLE

**SCHOOL** 

Description Sidewalks - Hobson Pike from Pin Hook Rd to JFK Middle School

Walk n Bike sidewalk score 59

NashvilleNext Guiding Principles











Efficient government factors

Planning context, Project need

Sidewalk effectiveness **Medium** 



	Funding estimates Including FY18 estimate where available.									
Department	FY18 request	FY19	FY20	FY21	FY22	FY23	Beyond			
Public Works	\$1,000,000									
	Build									

### 14PW0013

Title SIDEWALKS - SMITH SPRINGS ROAD - FROM ANDERSON RD TO

MILBRIDGE RD

Description Sidewalks - Smith Springs Road - From Anderson Rd to Milbridge Rd -

Construct Sidewalk and Curbing On One Side

Walk n Bike sidewalk score 44

NashvilleNext Guiding Principles









Low

Efficient government factors

Planning context, Project need

Sidewalk effectiveness

Concept Map: Green network



	Funding estimates Including FY18 estimate where available.									
Department	FY18 request	FY19	FY20	FY21	FY22	FY23	Beyond			
Public Works	\$3,400,000									
	Build									

### 16BE0005

Title CANE RIDGE HIGH - ADD 12 CLASSROOMS

Description Cane Ridge High - Add 12 Classroom

NashvilleNext Guiding Principles







Efficient government factors

Condition, Planning context, Project need

	Funding estimates Including FY18 estimate where available.									
Department	FY18 request	FY19	FY20	FY21	FY22	FY23	Beyond			
MNPS			\$7,000,000							
			Build							

### 17PW0023

Title MAXWELL ROAD - LAVERGNE COUCHVILLE PIKE TO SOPHIE ROAD -

**IMPROVEMENTS** 

Description MAXWELL ROAD - LAVERGNE COUCHVILLE PIKE TO SOPHIE ROAD -

WIDENING, BIKE LANES, ENGINEERING AND ROAD IMPROVEMENTS

### NashvilleNext Guiding Principles



Efficient government factors

#### **Project need**

Road or intersection effectiveness Low



	Funding estimates Including FY18 estimate where available.									
Department	FY18 request	FY19	FY20	FY21	FY22	FY23	Beyond			
Public Works	\$1,250,000									
	Build									

### 18CL0001

Title COUNTY CLERK SOUTH BRANCH RENOVATION AND EXPANSION AT

SOUTH POLICE PRECINCT

Description Renovate/Expand to allow for full-service motor vehicle operations at

South Police Precinct.

NashvilleNext Guiding Principles







Efficient government factors

Condition, Planning context, Project leveraging, Project need



_	Funding estimates Including FY18 estimate where available.									
Department	FY18 request	FY19	FY20	FY21	FY22	FY23	Beyond			
County Clerk	\$10,000									
	Build									

### 18PL0006

Title Add a senior wing to the Southeast Library

### NashvilleNext Guiding Principles









Efficient government factors

Condition, Planning context, Project leveraging, Project need, Resource leveraging

Concept Map: Centers



### **Department comments and estimates**

### Library

Department comment This project is already submitted as a Library capital FY18 project to expand the space beneath the current Southeast Branch Library as an Adult Literacy Center.

Funding estimates Including FY18 estimate where available.									
Department	FY18 request	FY19	FY20	FY21	FY22	FY23	Beyond		
Library	\$3,000,000								
	Build/purchase								

# District 33 | Lee

### 19-33-01

Title Repave roads within Chatham Pointe subdivision

Need road paving problems. Renovation | Is project in department master

plan? Residences say they have requested this before

Details Sub division that haven't had roads repaired since original construction

NashvilleNext Guiding Principles









rtunity Accessibility Prosperity Neight

Efficient government factors

**Condition, Project need** 

Road or intersection effectiveness **Medium** 



_	Funding estimates Including FY18 estimate where available.									
Department	FY18 request	FY19	FY20	FY21	FY22	FY23	Beyond			
Public Works		\$275,000								
		Build/purchase								

## District 33 | Lee

### 19-33-02

Traffic light at Mt View and Hamilton Church Title

Description Renovation | Is project in department master plan? not sure

There is a 4-way stop at an extremely busy intersection and during Need

rush hours the intersection is very dangerous with people rushing and

not abiding by the 4 way stop. A traffic light is needed at this

Details a light at an intersection NashvilleNext Guiding Principles









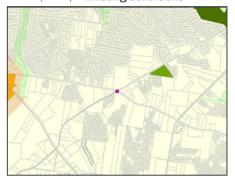


Efficient government factors

**Project need** 

Road or intersection effectiveness High

Concept Map: Existing conditions



## Similar projects included in FY18 CIB

ProjectID Title Amount 08PW0023 INTERSECTION IMPROVEMENTS - HAMILTON CHURCH RD AND MT. VIEW RD \$250,000

Relationship Related Potentially included in prior project.

	Funding estimates Including FY18 estimate where available.									
Department	FY18 request	FY19	FY20	FY21	FY22	FY23	Beyond			
Public Works		\$300,000	\$300,000							
		Build/purchase	)							

## District 33 | Lee

#### 19-33-03

Title Construct sidewalks on Pin Hook Rd

Description Renovation | Is project in department master plan? Not sure

Need Students are in danger of getting hit by cars or falling as they jump out

of the way of cars into the grown over ditches on the sides of the road

as they walk to school.

Details Sidewalks put down leading to the school property

Walk n Bike sidewalk score 30

NashvilleNext Guiding Principles









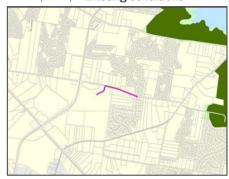


Efficient government factors

Planning context, Project need

Sidewalk effectiveness Low

Concept Map: Existing conditions



### Similar projects included in FY18 CIB

ProjectIDTitleAmount13PW0042SIDEWALKS - PIN HOOK RD FROM PIN OAK DRIVE TO ANTIOCH HIGH SCHOOL\$750,000

Relationship Related

#### **Department comments and estimates**

Public Works (Lead) Sidewalk

Department comment Design and construction of sidewalk on one side of the street.

MNPS (Aware)

Department comment This issue should be referred to the Public Works Department.

#### **Funding estimates**

Including FY18 estimate where available.

Department FY18 request FY19 FY20 FY21 FY22 FY23 Beyond

Public Works \$1,750,000

## District 33 | Lee

### 19-33-04

Title Park facility renovation at Cane Ridge Park

Need Renovating and giving a facelift to Cane Ridge Park

Details update restrooms, fix pot holes through out, have patrols visible to

warn off undesirables elements doing business in park, fields restored, update bleachers, etc. Renovation | Is project in department master

plan? I was told funds had been set aside to do this project, but

nothing has started.

Planning note Estimate below is only for capital portion of this request.

NashvilleNext Guiding Principles







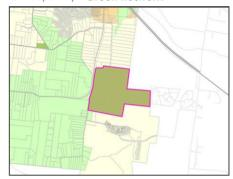


Efficient government factors

#### **Project need**

Park effectiveness Medium

Concept Map: Green network



## **Department comments and estimates**

**Parks** Park

Department comment Sportsfield-related improvements to be funded through permitted league (\$2M est.)

Estimate below is for other deferred maintenance including repaving.

### **Funding estimates**

Including FY18 estimate where available.

Department FY18 request FY19 FY20 FY21 FY22 FY23 Beyond

Parks \$1,500,000

## District 33 | Lee

#### 19-33-05

Title Sidewalk on Old Hickory Road

Description Between Burkitt Rd. and Cane Ridge Rd

There are many walkers who travel this road, or would like to. The road  $\frac{\text{Efficient government factors}}{\text{Efficient government factors}}$ Need

has drop-off edges and no room to walk except actually in the road. the Planning context, Project need shoulders are high and drop off in weeds with gravel and broken glass. Sidewalk effectiveness To travel safely on foot, a walk lane needs to be drawn or the outside of the road be extended to leave room for a pedestrian to travel without actually having to walk in the road. this road is also used as a

cut through road when 24 is bad, which makes is even more

dangerous to travel.

Details Road will need to be expanded at least a foot, widening road a little |

Is project in department master plan? No

Walk n Bike sidewalk score 27 NashvilleNext Guiding Principles











Low

Concept Map: Existing conditions



### **Department comments and estimates**

**Public Works** Sidewalk

Department comment Design and construction of sidewalk on one side of the street.

## **Funding estimates**

Including FY18 estimate where available.

Department FY18 request FY19 FY20 FY21 FY22 FY23 Beyond

Public Works \$6,580,000

## District 33 | Lee

### 19-33-06

Title Sidewalk on Old Hickory Blvd

Description From Cane Ridge High School to the October Woods Dr.

This is on a very busy street and it is very dangerous for children Need

walking to and from school activities or walkers/joggers. Side walks or

a walkers' lane is desperately needed.

Details Will be crossing highway exits, and may need easements if doing

sidewalks instead of walk lanes. Renovation | Is project in department

master plan? Not sure

Walk n Bike sidewalk score 36 NashvilleNext Guiding Principles









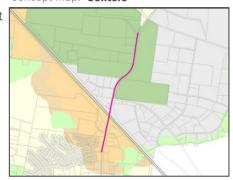


Efficient government factors

**Planning context, Project need** 

Sidewalk effectiveness Low

Concept Map: Centers



### **Department comments and estimates**

**Public Works** Sidewalk

Department comment Design and construction of sidewalk on one side of the street.

### **Funding estimates**

Including FY18 estimate where available.

Department FY18 request FY19 FY20 FY21 FY22 FY23 Beyond

Public Works \$9,240,000

## District 34 Henderson

FY18 requests 8

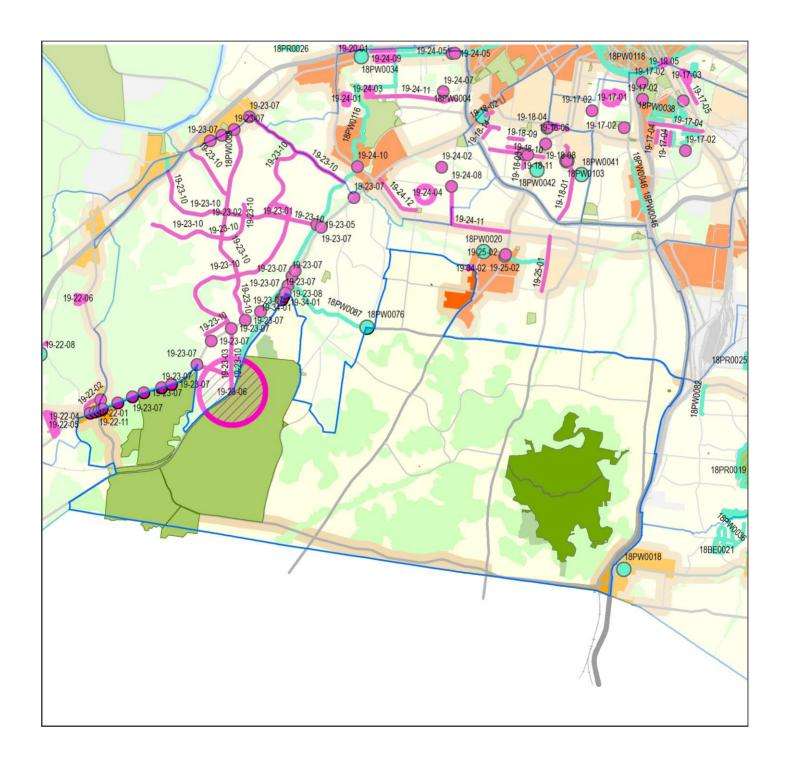
FY19 requests 2

## **Map of Council requests**

O Council district

Request in FY18 CIB

O FY19 request



# **District 34 | Henderson**

## 14BE0028

Title OVERTON CLUSTER ELEMENTARY - NEW 800 STUDENT ELEMENTARY

Description Overton Cluster Elementary - New 800 Student Elementary

NashvilleNext Guiding Principles










Efficient government factors

Planning context, Project need

Concept Map: Location TBD



	Funding estimates Including FY18 estimate where available.										
Department	FY18 request	FY19	FY20	FY21	FY22	FY23	Beyond				
MNPS		\$25,890,000									
Build											

# **District 34 | Henderson**

## 14BE0031

Title OVERTON CLUSTER MIDDLE - NEW 1,000 STUDENT MIDDLE SCHOOL

Overton Cluster Middle - New 1,000 Student Middle School Description

NashvilleNext Guiding Principles










Efficient government factors

Planning context, Project need

Concept Map: Location TBD



	Funding estimates Including FY18 estimate where available.										
Department	FY18 request	FY19	FY20	FY21	FY22	FY23	Beyond				
MNPS			\$30,450,000								
			Build								

# **District 34 | Henderson**

## 17PW0002

Title OLD HARDING FROM HWY 70 TO LEARNING LN

Description Reconstruct and Widen approx. 3 miles including 3 lanes with curb,

gutter, sidewalks, bike lanes, drainage, 2-box culverts, 1-rail crossing,

2-signalized intersections, Engineering & ROW phases

Walk n Bike sidewalk score 73

NashvilleNext Guiding Principles











Low

Efficient government factors

Planning context, Project need

Sidewalk effectiveness

Concept Map: Centers



	Funding estimates Including FY18 estimate where available.										
Department	FY18 request	FY19	FY20	FY21	FY22	FY23	Beyond				
Public Works	\$1,770,000	\$4,425,000	\$4,425,000								
	Build	Build	Build								

# **District 34 | Henderson**

## 17PW0024

Title SIDEWALK - EXTENSION ON PAGE ROAD

Description SIDEWALK - EXTENSION ON PAGE ROAD FROM BELLE PARK / JARDIN

DE BELLE PUD TO BROOKFIELD AVE; AND BROOKFIELD AVE TO HEADY

Efficient government factors

**DRIVE** 

Walk n Bike sidewalk score 26 NashvilleNext Guiding Principles









Planning context, Project need

Sidewalk effectiveness Medium



	Funding estimates Including FY18 estimate where available.									
Department	FY18 request	FY19	FY20	FY21	FY22	FY23	Beyond			
Public Works	\$1,000,000									
	Build									

# **District 34 | Henderson**

## 17PW0025

Title SIDEWALKS - EXTENSION ON HOBBS ROAD FROM ESTES ROAD TO

**COPELAND ROAD** 

Description SIDEWALKS - EXTENSION ON HOBBS ROAD FROM ESTES ROAD TO

**COPELAND ROAD** 

Walk n Bike sidewalk score 60 NashvilleNext Guiding Principles









Efficient government factors

Planning context, Project need

Sidewalk effectiveness Medium



	Funding estimates Including FY18 estimate where available.									
Department	FY18 request	FY19	FY20	FY21	FY22	FY23	Beyond			
Public Works	\$500,000									
	Build									

# **District 34 | Henderson**

## 17PW0026

Title SIDEWALKS - CONSTRUCT FROM HOBBS ROAD TO DORCAS DRIVE

Description SIDEWALKS - CONSTRUCT FROM HOBBS ROAD TO DORCAS DRIVE

Walk n Bike sidewalk score 70

NashvilleNext Guiding Principles









Efficient government factors

Planning context, Project need

Sidewalk effectiveness Medium



	Funding estimates Including FY18 estimate where available.									
Department	FY18 request	FY19	FY20	FY21	FY22	FY23	Beyond			
Public Works	\$500,000									
	Build									

# **District 34 | Henderson**

## 17PW0027

Title SIGNALIZATION - CROSSWALK SIGNALIZATION AT HOBBS ROAD AND

**ESTES ROAD** 

Description SIGNALIZATION - CROSSWALK SIGNALIZATION AT HOBBS ROAD AND

**ESTES ROAD** 

NashvilleNext Guiding Principles









Efficient government factors

Planning context, Project need



	Funding estimates Including FY18 estimate where available.										
Department	FY18 request	FY19	FY20	FY21	FY22	FY23	Beyond				
Public Works	\$80,000										
	Build										

# **District 34 | Henderson**

## 17PW0028

Title SIDEWALKS - CONSTRUCT ON CASTLEMAN DR FROM TRIMBLE RD TO

HILLSBORO PIKE

Description SIDEWALKS - CONSTRUCT ON CASTLEMAN DRIVE FROM TRIMBLE

ROAD TO HILLSBORO PIKE

NashvilleNext Guiding Principles









Efficient government factors

Planning context, Project need

Sidewalk effectiveness High

Concept Map: Centers



	Funding estimates Including FY18 estimate where available.										
Department	FY18 request	FY19	FY20	FY21	FY22	FY23	Beyond				
Public Works	\$1,500,000										
	Build										

# **District 34 | Henderson**

#### 19-34-01

Title Hwy 70S, Hwy 100, Heady & Page Rd. intersection realignment

Safety. Ongoing. This intersection does not meet current safety Need

standards. Multiple vehicle crashes and almost crashes. This is at the center of a business district with no safe way for people to cross the road to access various businesses and the MTA transit stops. Gas stations & a post office and very small footprint for commercial parcels Concept Map: Existing conditions make it unlikely that land will have significant redevelopment to bring

needed infrastructure.

Details This intersection was analyzed by Public Works 6+ years ago and

various scenarios were rendered and proposed. Renovation | Is project in department master plan? Not that I am aware of, except in a previous public art plan. May be addressed in a state plan?

NashvilleNext Guiding Principles



Efficient government factors

**Project need** 

Road or intersection effectiveness Low



	Funding estimates Including FY18 estimate where available.									
Department	FY18 request	FY19	FY20	FY21	FY22	FY23	Beyond			
Public Works		\$5,000,000								
Build/purchase										

## **District 34 | Henderson**

#### 19-34-02

Title Add pocket park at Abbott Martin Road and Cross Creek Rd.

Green space within/on edge of the Green Hills Tier 1 Center, on west Need

side of Hillsboro Pike. As Green Hills redevelops into an increasingly dense suburban mixed-use center, walkable park space/pocket parks

are needed. This is an undevelopable parcel (.9 acres) in

floodway/plain, with an additional adjacent parcel (.82 acres), also in

floodplain.

Details .90 and .82 acres. New facility | Is project in department master plan?

Greenways Master Plan. Green Hills Urban Village Plan.

NashvilleNext Guiding Principles









Low

Efficient government factors

#### **Project need**

Park effectiveness

Concept Map: Green network



## **Department comments and estimates**

**Parks** Park

Department comment Land acquisition. Need parcel numbers. Estimate below is based on Assessor's appraised value of .82-acre

parcel x 2.

# **Funding estimates**

Including FY18 estimate where available.

Department FY18 request FY20 FY21 FY22 FY23 Beyond

Parks \$1,000,000 Land/ROW

# District 35 Rosenberg

FY18 requests 2

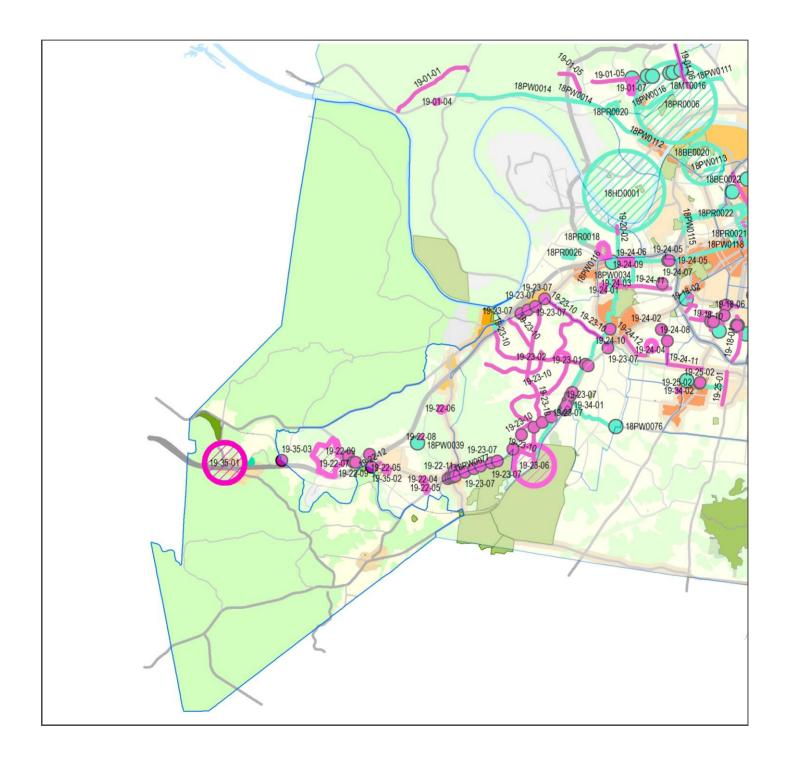
FY19 requests 3

## **Map of Council requests**

O Council district

Request in FY18 CIB

O FY19 request



# District 35 | Rosenberg

## 17PW0002

Title OLD HARDING FROM HWY 70 TO LEARNING LN

Description Reconstruct and Widen approx. 3 miles including 3 lanes with curb,

gutter, sidewalks, bike lanes, drainage, 2-box culverts, 1-rail crossing,

2-signalized intersections, Engineering & ROW phases

Walk n Bike sidewalk score 73

NashvilleNext Guiding Principles











Efficient government factors

Planning context, Project need

Sidewalk effectiveness

Low

Concept Map: Centers



	Funding estimates Including FY18 estimate where available.										
Department	FY18 request	FY19	FY20	FY21	FY22	FY23	Beyond				
Public Works	\$1,770,000	\$4,425,000	\$4,425,000								
	Build	Build	Build								

# District 35 | Rosenberg

## 18PR0011

Title

Potential parkland at triangle area next Newsom Station Rd. and Boone Tr

## NashvilleNext Guiding Principles









Efficient government factors

## **Project need**

## Concept Map: Centers



## **Department comments and estimates**

#### **Parks**

Department comment Transect does not support pocket parks (<3 acres). Not recommended in Plan to Play.

## District 35 | Rosenberg

#### 19-35-01

Title Relocate Fire Hall #34

Need Existing Fire Hall #34 is in poor shape, with ancient bay doors, poor

living conditions, and other deficiencies that have come with age. Further, it is poorly located w/r/t the population it serves. #37 is responsible for a massive territory with which a relocated #34 could assist. #34 is far from the Bellevue area's population centers (besides one right between it and #37) and is separated from others by an atgrade railroad crossing. The areas it is closest to are largely equally accessible by #37 or #7. Relocation would bring it close to population centers and reduce the territory for which #37 is responsible (currently

Belle Meade to Fairview).

Details Potential land is currently located by the state, and legislators have

expressed an eagerness to help secure that land. Relocation | Is project in department master plan? NFD has participated in

discussions about this.

NashvilleNext Guiding Principles



Efficient government factors

Condition, Planning context, Project need

Concept Map: Existing conditions



#### **Department comments and estimates**

#### **Fire Department**

Department comment While NFD discussed the potential relocation of Station 34, response data will guide selection of location. Station

34 is in NFD 5 year plan under FY23. This station was built in 1978 and houses only one engine company. Call

volume is one of the lowest we have. Cost range for replacement is \$5 to \$6 million.

# Funding estimates Including FY18 estimate where available. Department FY18 request FY19 FY20 FY21 FY22 FY23 Beyond Fire Department \$6,000,000 Build/purchase

# District 35 | Rosenberg

19-35-02

Title Installation of B-Cycle facilities at Riverwalk along Harpeth Greenway.

Need B-Cycle has been confined inside Briley Parkway with a single

exception. The Harpeth Greenway currently offers zero facilities.

Details Installation of B-Cycle facilities. Riverwalk would be at a smaller scale

than Old Harding. New facility  $\mid$  Is project in department master plan?

Riverwalk station was discussed/offered during previous

administration; no recent discussions

Planning note Unclear on whether B-Cycle counts as a Metro capital improvement.

NashvilleNext Guiding Principles











Efficient government factors

**Planning context, Project need** 

Bike facility effectiveness **Medium** 

Concept Map: Green network



Department commer	nts and estimates
Public Works (Lead)	Bike facility
Department comment	Install Bcycle station.
Planning Commission (Support)	
Department comment	We anticipate exploring BCycle expansion in year 3 of implementing Walk n Bike. Would need to consult with the Downtown Partnership (who currently oversees the BCycle program) or other partner.
Parks (Support)	Greenway
Department comment	We are supportive of expanding B-Cycle at trailhead locations. It is a program of Downtown Partnership.

	Funding estimates Including FY18 estimate where available.										
Department	FY18 request	FY19	FY20	FY21	FY22	FY23	Beyond				
Public Works			\$65,000								
			Build/purchase								

# District 35 | Rosenberg

## 19-35-03

Realign Newsom Station Road with an above-grade RxR crossing Title

Need Newsom Station Rd at Newsom's Mill requires passage through a blind one-lane railroad tunnel at a three-way intersection deep in the 100-

> year flood plain. It is impassible by emergency vehicle, school bus, etc. Traffic has increased with 1200 homes placed nearby and another

600 homes across the interstate.

Details Realignment/New Crossing | Is project in department master plan? No

NashvilleNext Guiding Principles









Efficient government factors

## Project need

Road or intersection effectiveness Low



Funding estimates Including FY18 estimate where available.							
Department	FY18 request	FY19	FY20	FY21	FY22	FY23	Beyond
Public Works		\$20,000,000					
		Build/purchase	<u>,</u>				