PRELIMINARY RECOMMENDATIONS: FACIL TES

2026 TARGETS:

- Add 17 Picnic Shelters
- Add over 400,000 SF of Recreation Centers
- Add 65 Playgrounds
- Add 8 Dog Parks
- Add 11 Aquatic Facilities
- Improve and enhance Historic Sites.
 - Establish visitation, programmatic, and operational goals for each historic facility.
 - Explore adaptive reuse at certain facilities to expand offerings.
 - Align costs with level of service identified from goals.

Partner with local groups and NGO's to create more Community Gardens

Focus on areas with neighborhood interest and organizational support

• Expand Water Access with a "Blueway Plan."

- Prioritize access points along existing and future greenways and parks.
- Expand the access network through partnerships (TDOT and USACE).
- Seek opportunities to meet adventure recreation needs through outside providers and partners.

• Add 36 Multi-Purpose Fields

- Expand Park Cafes and Concessionaires
 - Identify existing spaces in parks for early implementation.

Add Specialty Facilities

- Add 1 Field House. Add 1 regional tournament complex.
- Improve and diversify programs at golf courses.
- Increase Wave Pool visitation by adding new feature every 3-5 years.

FACILITY STANDARDS

Amenity:	2016 Inventory - Developed Facilities							2026 Facility Standards			
Nashville		Nashville Current Service Level based upon population			Recommended Service Levels: Revised for Local Service Area			Meet Standard/ Need Exists	Additional Facilities/ Amenities Needed		
OUTDOOR AMENITIES:				-					:		
Reservable Shelters	60	1.00	site per	11,014	1.00	site per	10,000	Need Exists	17	Sites(s)	
Soccer Fields	67	1.00	field per	9,863	1.00	field per	8,000	Need Exists	30	Field(s)	
Multi-Purpose Fields (Football, Cricket, Lacrosse)	16	1.00	field per	41,302	1.00	field per	15,000	Need Exists	36	Field(s)	
Adult Ball Fields	52	1.00	field per	12,708	1.00	field per	12,000	Need Exists	13	Field(s)	
Youth Ball Fields	34	1.00	field per	19,436	1.00	field per	10,000	Need Exists	43	Field(s)	
Basketball Courts	28	1.00	court per	23,601	1.00	court per	7,000	Need Exists	83	Court(s)	
Tennis Courts	147	1.00	court per	4,495	1.00	court per	4,495	Need Exists	25	Court(s)	
Playgrounds	156	1.00	site per	4,236	1.00	site per	3,500	Need Exists	65	Site(s)	
Dog Parks	7	1.00	site per	94,405	1.00	site per	50,000	Need Exists	8	Site(s)	
Skate Park	2	1.00	site per	330,418	1.00	site per	70,000	Need Exists	9	Site(s)	
Sand Volleyball	5	1.00	site per	132,167	1.00	site per	30,000	Need Exists	21	Site(s)	
Paved Multi-Use Trails	80	0.12	miles per	1,000	0.25	miles per	1,000	Need Exists	114	Mile(s)	
Unpaved Trails/ Hiking Trails	66	0.10	miles per	1,000	0.12	miles per	1,000	Need Exists	27	Mile(s)	
Mountain Bike Trails	23	0.03	miles per	1,000	0.05	miles per	1,000	Need Exists	16	Mile(s)	
Equestrian Trails	17	0.03	miles per	1,000	0.04	miles per	1,000	Need Exists	14	Mile(s)	
Outdoor Pools	4	1.00	site per	165,209	1.00	site per	50,000	Need Exists	11	Site(s)	
INDOOR AMENITIES:											
Community Center/Recreation/ Gymnasium/Fitness Facility (Square Feet)	750,069.00	1.14	SF per	person	1.50	SF per	person	Need Exists	411,396	Square Feet	

UPDATED RECREATION CENTER TYPES

NEIGHBORHOOD **RECREATION CENTER**

COMMUNITY CENTERS

MULTI-GENERATIONAL CENTERS

FIELD HOUSE SPACE

NATURE CENTER

SPECIALTY CENTER

Size: 10,000-20,000 SF Characteristics:

- 3-4 program spaces
- Open 50 hours a week

Size: 20,000-50,000 SF Characteristics:

Size: 75,000-150,000 SF Characteristics:

Size: 85,000-100,000 SF Characteristics:

Size: Varies Characteristics:

Size: Varies Characteristics:

• After-school programs, one multi-purpose gym, senior programs.

• 1-2 gyms, Walking track, Fitness space • After-school programs, one multi-purpose gym, senior programs. • Open 60-65 hours a week

• 3-4 gyms, Large Walking track, Fitness space, Aquatic Facility • After-school programs, one multi-purpose gym, senior programs. • Senior space and children watch space • Open 90-110 hours a week

• 6-8 Basketball Courts, Ice rinks, or Large Tennis Center • After-school programs, one multi-purpose gym, senior programs. • Senior space and children watch space • Open 90-110 hours a week

• Focused on cultural or natural resource. • Often hosts supports local community needs.

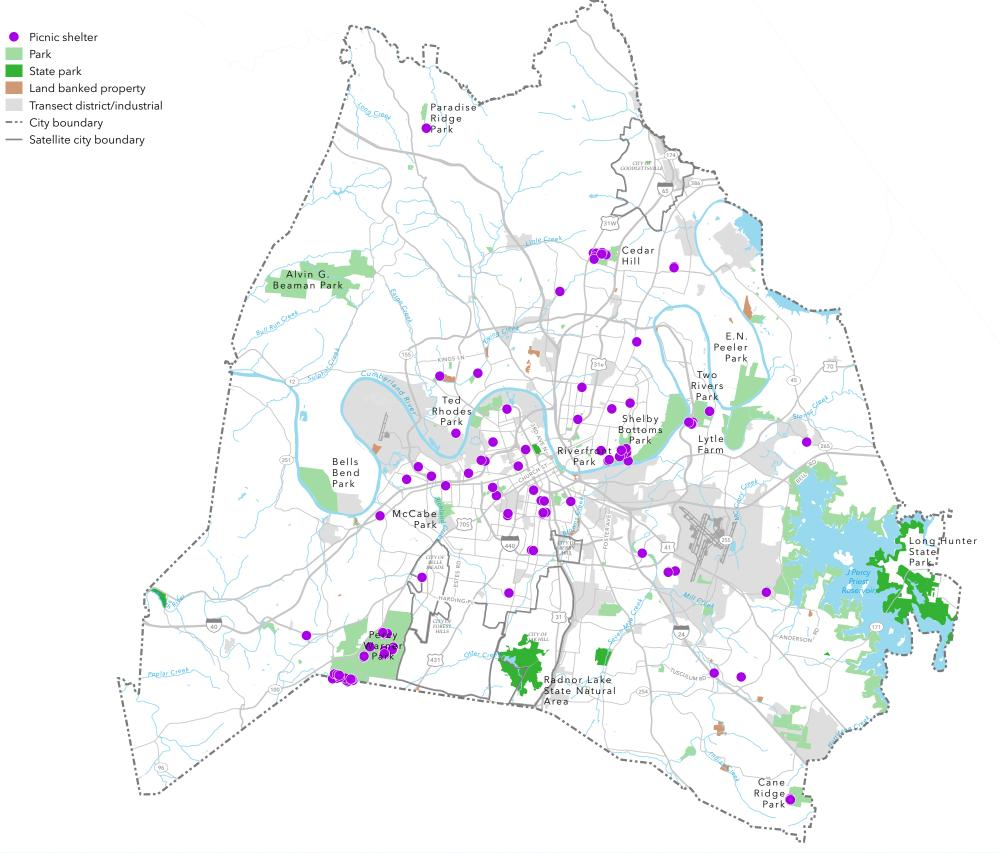
• Could include Senior Centers, Arts Centers, and Theaters



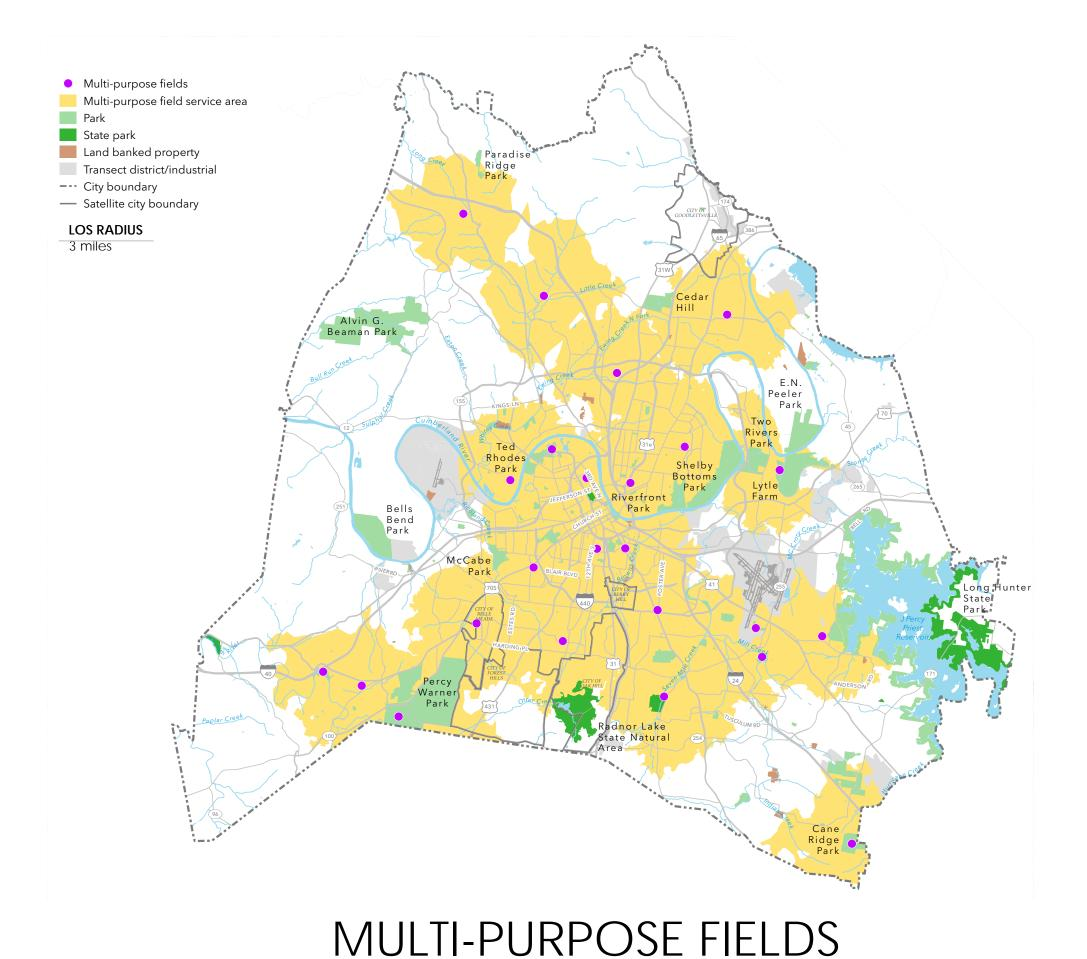
PRELIMINARY RECOMMENDATIONS: FACILTES

Rural T2

Urban T4



PICNIC SHELTER LOCATIONS



LEVEL OF SERVICE

TRANSECT Rural T2 Suburban T3 5 miles Urban T4

GREENWAYS TRAILS 3 miles Suburban T3 3 miles 1 miles 0.75 miles Centers T5 0.5 miles Downtown T6 0.5 miles 0.5 miles

1.5 miles

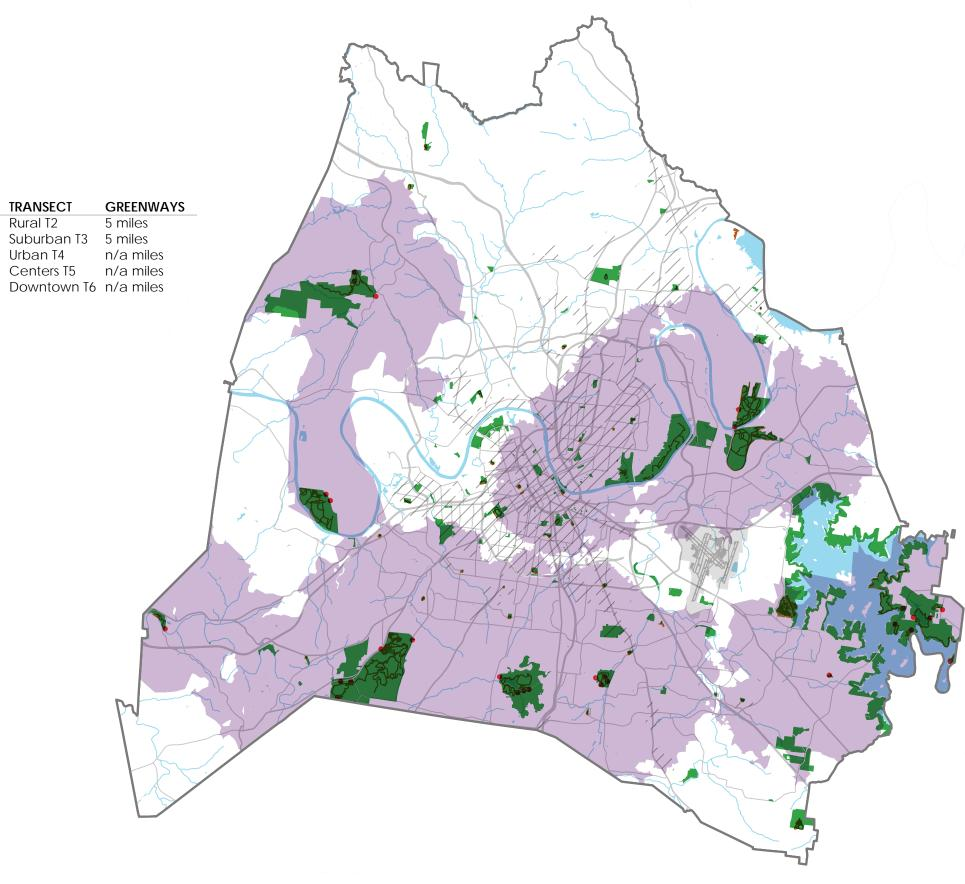
1 mile

0.5 miles

 Playground Schools Park State park Land banked property Transect district/industrial --- City boundary — Satellite city boundary

GREENWAY: PAVED TRAILS LEVEL OF SERVICE

e | 🗡

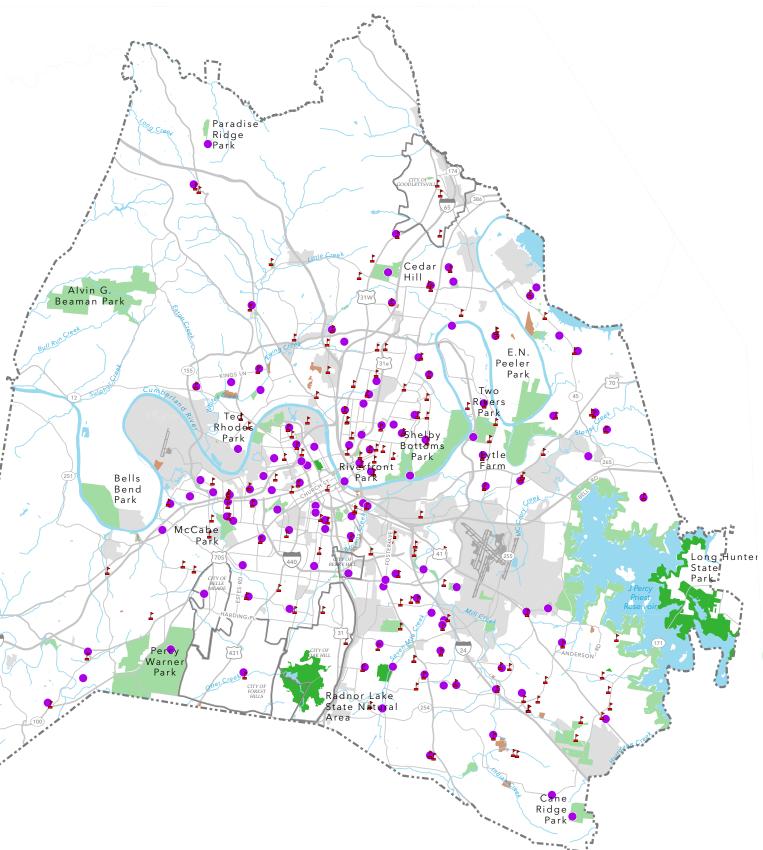


GREENWAY: UNPAVED TRAILS LEVEL OF SERVICE

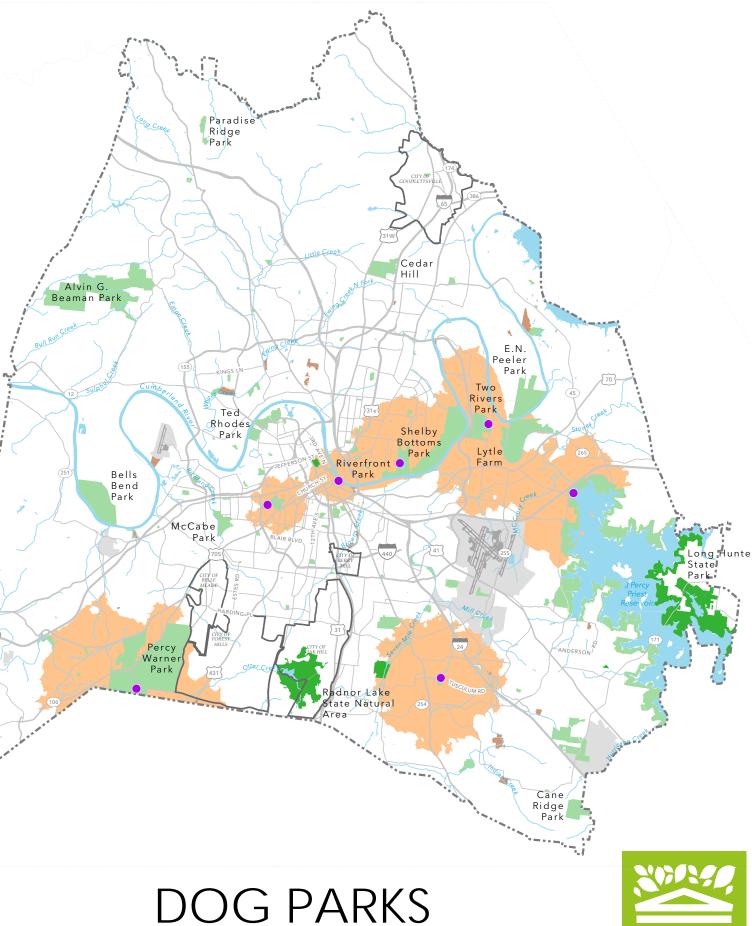
 Dog park Dog park service area Park State park Land banked property Transect district/industria --- City boundary — Satellite city boundary TRANSECT LOS RADIUS

Rural T2 N/A Suburban T3 3 miles Urban T4 2 miles Centers T5 1 mile Downtown T6 1 mile





PLAYGROUND LOCATIONS





AN